SHIRE OF WANDERING

22 Watts Street, Wandering WA 6308 Ph: 08 9884 1056 www.wandering.wa.gov.au



Our Vision: Wandering is a community of responsible, resilient and adaptable residents thriving in our scenic, economically diverse environment.

ORDINARY MEETING OF COUNCIL

Agenda 19 August 2021

Dear Elected Member The next Ordinary Meeting of Council of the Shire of Wandering will be held on 19/08/2021 in the Council Chambers, 22 Watts Street, Wandering, commencing at 3:30pm.

BELINDA KNIGHT CHIEF EXECUTIVE OFFICER

We wish to acknowledge the traditional custodians of the land we are meeting on today. We acknowledge and respect their continuing culture and the contribution they make to the Shire of Wandering, and convey our respects to Elders past and present

Wandering Road District Established 1874

CONTENTS

1.	DECLARATION OF OPENING / ANNOUNCEMENT OF VISITORS	2
2.	RECORD OF ATTENDANCE / APOLOGIES / LEAVE OF ABSENCE (PREVIOUSLY APPROVED)	2
3.	DISCLOSURE OF INTERESTS3.1.DISCLOSURE OF INTEREST AFFECTING IMPARTIALITY3.2.DISCLOSURE OF FINANCIAL/PROXIMITY INTERESTS	2 2 2
4.	PUBLIC QUESTION TIME	2
5.	APPLICATIONS FOR LEAVE OF ABSENCE	2
6.	CONFIRMATION OF MINUTES OF PREVIOUS MEETINGS 6.1. ORDINARY MEETING OF COUNCIL HELD – 15/07/2021	3 3
7.	ANNOUNCEMENTS BY SHIRE PRESIDENT AND/OR DEPUTY PRESIDENT WITHOUT DISCUSSIO	N3
8.	PETITIONS/DEPUTATIONS/PRESENTATIONS/SUBMISSIONS	3
9.	REPORTS OF COMMITTEES AND/OR WORKING GROUPS	3
10	.CHIEF EXECUTIVE OFFICER'S REPORTS 10.1. FREEDOM OF INFORMATION STATEMENT 2021-2022 10.2. HOUSING STRATEGY – COUNCIL OWNED LOTS	4 4 6
11	OTHER OFFICER'S REPORTS 11.1. APPLICATION FOR PLANNING APPROVAL – DWELLING – LOT 8512 CHARLTON ROAD, WANDERI 11.2. FIVE YEAR FOOTPATH PLANS 11.3. COMMUNITY FINANCIAL ASSISTANCE PROGRAM APPLICATION – WANDERING GOLF CLUB 11.4. WANDERING GOLF CLUB LEASE RENEWAL	26 NG26 30 34 38
12	.COUNCILLOR'S REPORTS ON MEETINGS ATTENDED 12.1. COUNCILLOR'S MEETINGS ATTENDED SINCE LAST COUNCIL MEETING	40 40
13	ELECTED MEMBERS' MOTION OF WHICH PREVIOUS NOTICE HAS BEEN GIVEN	40
14	.NEW BUSINESS OF AN URGENT NATURE INTRODUCED BY DECISION OF MEETING 14.1. COUNCILLORS AND /OR OFFICERS	40 40
15	. CONFIDENTIAL ITEMS 15.1. CEO RECRUITMENT - CONFIDENTIAL 15.2. CONFIDENTIAL – LOT 801 WATTS STREET, WANDERING	40 40 40
16	. INFORMATION ITEMS 16.1. SCHEDULE OF ACCOUNTS PAID FOR THE PERIOD – 01/07/2021 – 31/07/2021 16.2. MONTHLY FINANCIAL REPORTS – FOR THE PERIOD - 01/07/2021 – 31/07/2021	41 41 49
17	CLOSURE OF MEETING	78

ORDINARY MEETING OF COUNCIL AGENDA

1. DECLARATION OF OPENING / ANNOUNCEMENT OF VISITORS

We wish to acknowledge the traditional custodians of the land we are meeting on today. We acknowledge and respect their continuing culture and the contribution they make to the Shire of Wandering, and convey our respects to Elders past and present.

2. RECORD OF ATTENDANCE / APOLOGIES / LEAVE OF ABSENCE (PREVIOUSLY APPROVED)

Present: Cr I Turton

Cr J Price

Cr G Curtis

Cr G Parsons

Shire President **Deputy Shire President**

Cr B Whitely Cr M Watts Cr P Treasure Belinda Knight Barry Gibbs

CEO EMTS

Apologies: Nil

3. DISCLOSURE OF INTERESTS

3.1. DISCLOSURE OF INTEREST AFFECTING IMPARTIALITY

Division 6 Subdivision 1 of the Local Government Act 1995 requires Council Members and Employees to declare any direct or indirect financial interest or general interest in any matter listed in this Agenda.

The Act also requires the nature of the interest to be disclosed in writing before the meeting or immediately before the matter be discussed.

NB: A Council member who makes a disclosure must not preside or participate in, or be present during, any discussion or decision-making procedure relating to the declared matter unless the procedures set out in Sections 5.68 or 5.69 of the Act have been complied with.

DISCLOSURE OF INTEREST AFFECTING IMPARTIALITY

Disclosures of Interest Affecting Impartiality are required to be declared and recorded in the minutes of a meeting. Councillors who declare such an interest are still permitted to remain in the meeting and to participate in the discussion and voting on the particular matter. This does not lessen the obligation of declaring financial interests etc. covered under the Local Government Act.

To help with complying with the requirements of declaring Interests Affecting Impartiality the following statement is recommended to be announced by the person declaring such an interest and to be produced in the minutes.

"I (give circumstances of the interest being declared, eg: have a long-standing personal friendship with the proponent). As a consequence, there may be a perception that my impartiality on this matter may be affected. I declare that I will consider this matter on its merits and vote accordingly".

3.2. DISCLOSURE OF FINANCIAL/PROXIMITY INTERESTS

PUBLIC QUESTION TIME 4.

5. APPLICATIONS FOR LEAVE OF ABSENCE

Page 2

6. CONFIRMATION OF MINUTES OF PREVIOUS MEETINGS

6.1. ORDINARY MEETING OF COUNCIL HELD – 15/07/2021

COUNCIL DECISION

That the Minutes of the Ordinary Meeting of Council held 15/07/2021 be confirmed as a true and correct record of proceedings without amendment.

7. ANNOUNCEMENTS BY SHIRE PRESIDENT AND/OR DEPUTY PRESIDENT WITHOUT DISCUSSION

8. PETITIONS/DEPUTATIONS/PRESENTATIONS/SUBMISSIONS

Wandering Camp Out Weekend representatives will be in attendance to provide an update on the Event.

9. REPORTS OF COMMITTEES AND/OR WORKING GROUPS

10. CHIEF EXECUTIVE OFFICER'S REPORTS

10.1.FREEDOM OF INFORMATION STATEMENT 2021-2022

Proponent	Shire of Wandering
Owner	
Location/Address	
Author of Report	Belinda Knight, CEO
Date of Meeting	19/08/2021
Previous Reports	November 2005
Disclosure of any Interest	Nil
File Reference	04.041.04105
Attachments	Freedom of Information Statement 2021-2022 (under separate cover)

BRIEF SUMMARY

Part 5 of the *FOI Act 1992* requires the Shire of Wandering (the "Shire") to prepare and publish an annual Information Statement.

BACKGROUND

It would appear that the Shire has not updated its Information Statement since 2005. This was identified in the recent Regulation 17 Review.

Annual Report	7.2.19a	 The 2019-20 annual report adopted on 18 February 2021 has omitted some information required by legislation, namely: Details about official complaints; Information on payments to employees; Statement relating to the process to apply for information under the Freedom of Information Act 1992; and National Competition Policy. 	Internal control or compliance breach	Medium	Ensure future annual reports include all information required by legislation.
------------------	---------	--	--	--------	--

STATUTORY/LEGAL IMPLICATIONS

Freedom of Information Act 1992

96. Information statement, each agency to publish annually

(1) An agency (other than a Minister or an exempt agency) has to cause an up-to-date information statement about the agency to be published in a manner approved by the Minister administering this Act -

(a) within 12 months after the commencement of this Act; and

(b) at subsequent intervals of not more than 12 months.

POLICY IMPLICATIONS

No policy applies

Appointment 6 – FOI Internal Review Officer

Appointment/Authorisation 7 – FOI Information Coordinator & Principal Decision Maker

FINANCIAL IMPLICATIONS

Nil – document produced in-house.

STRATEGIC IMPLICATIONS

PROVIDE STRONG LEADERSHIP

Our Goals	Our Strategies
We plan for the future and are strategically focused	Ensure accountable, ethical and best practice governance Develop and maintain our Strategic Plan, Corporate Business Plan, Asset Management Plan, Workforce Plan and Long Term Financial Plan Service Level Plans detail operational roles, responsibilities and resources Engage with local, regional, state and federal stakeholders to grow mutually beneficial relationships

CONSULTATION/COMMUNICATION

Nil

COMMENT

Once adopted, the Plan will be submitted to the appropriate Minister for approval.

VOTING REQUIREMENTS

Simple Majority

OFFICER'S RECOMMENDATION – ITEM 10.1 - FREEDOM OF INFORMATION STATEMENT 2021-2022 That Council adopts the Freedom of Information Statement 2021-2022 as attached.

AUTHOR'S SIGNATURE:

10.2.HOUSING STRATEGY – COUNCIL OWNED LOTS

Proponent	Shire of Wandering
Owner	
Location/Address	Lots 60, 61, 62 & 300 Mill Street, Wandering
Author of Report	Belinda Knight, CEO
Date of Meeting	19/08/2021
Previous Reports	Nil
Disclosure of any Interest	Nil
File Reference	A292 & A504
Attachments	Maps
	Townsite Expansion Strategy 2008

BRIEF SUMMARY

To consider viability of developing vacant residential land.

BACKGROUND

MILL STREET

Council discussed the possibility of amalgamating and subdividing Lots 60, 61, 62 and 300 Mill Street at its recent General Planning Forum.

The lots are currently undeveloped, however there is a gravel pit on part of Lot 300, gravel and bluemetal stockpiled on lot 62, and have various tracks through them. Turton Road to the north is only constructed to the Mill Street intersection.

I have serious doubts about this from several perspectives:

- 1. The site is bushfire prone and any subdivision would need a Bushfire Management Plan. The main issue is achieving the required BAL-29 setbacks for dwellings which means the development area within each lot based upon the Scheme setbacks. As they are R10 these would normally be 7.5m from the front boundary, 6m from the rear and 1m from the side boundary. This become critical in relation to the existing site boundary where there is vegetation on the adjoining land. A suitable low fuel zone at least 21m wide would need to be provided along the western boundary. This may be required on the vacant crown land, which is not under Council's care and control.
- 2. Clearing of the lots to meet the bushfire requirements is not supported by the WAPC. It might be approved on the basis that these are zoned as residential lots and at R10 it is difficult to keep trees within the property.
- 3. The Government Sewerage Policy (2019) provides that where it can be demonstrated that a density coding was assigned with the understanding that reticulated sewerage would not be provided, subdivision may proceed in accordance with the scheme provisions, provided that lots are capable of accommodating on-site sewage disposal in accordance with relevant policy provisions. Accommodating on-site sewage disposal would normally need a site and soil evaluation but it can be expected that the minimum lot size could potentially be 2,000sqm. Thus resulting in a maximum of 7 lots that could be potentially created.
- 4. Water and power costs need to be considered and if the Council was keen to continue, then some preliminary engineering advice should be sought. The water extends down White Street and then Up North Bannister Wandering Road to the school. There would need to be a main extension to service the lots which has to be fully designed and constructed before even thinking about the connection cost or headworks.
- 5. The WAPC subdivision application fee is \$3,335 plus \$76 per lot. The preparation of a subdivision plan, excluding the application fee but including the Bush Fire Management Plan may be in excess of \$15,000.
- 6. Survey costs which would be expected to be significant potentially more than \$10,000.

DUNMALL DRIVE

Council also discussed the subdivision of Lot 9000 (13 Dunmall Drive). This block is also problematical to subdivide. The only access for a second lot would be via an unmade/un-named road reserve off Down

Street. The block is largely covered with a steep gully that is a significant waterway. I may be more attractive to be disposed of as a whole parcel. The whole of the lot is designated as Bush Fire Prone.

Once again, it would be opportune for Committee members to have a close look at this lot to determine its future.



STATUTORY/LEGAL IMPLICATIONS

Shire of Wandering Town Planning Scheme No. 3

CAVEATS

Creating a caveat to specify that development must occur within a certain time period can be done but the Shire will need to have a solicitor to draw up the contracts of sale and the deeds. A withdrawal of caveat has to be prepared every time a property is sold as well. Considerations such as the Buyers paying all associated costs, and what happens if the caveat is not complied with, also needs to be addressed.

The Buyers bank must sign the deed and acknowledge the caveat being lodged, and the Shire will also need to market the properties that this is a condition of the sale.

Legal advice does need to be sought prior to any attempt to implement any caveat.

POLICY IMPLICATIONS

Draft Subdivisional Roads Policy (not adopted as yet)

FINANCIAL IMPLICATIONS

MILL STREET

Cost estimates:

Project	Estimate
Subdivision (with no guarantee of approval by WAPC)	\$20,000
If approved:	
Clearing & site preparation (if approved)	\$25,000
Road construction	\$50,000
Water & Power	\$50,000
Options (if approved)	
Fencing & landscaping	\$7,000
Crossovers	\$7,000
Estimated total cost (if approved) - say	\$160,000
Value per lot – say \$25,000	\$175,000
Net profit to Council	\$15,000

These are estimates based on anecdotal information.

- Bushfire Management Plan for caravan park \$2,500
- Subdivision survey costs industrial estate \$7,000
- Road construction 130M including clearing (if approved), formation, drainage, gravel.
- Power and water best guess
- Fencing & landscaping \$1,000 per lot
- Crossovers \$1,000 per lot

STRATEGIC IMPLICATIONS

IMPROVE OUR FINANCIAL POSITION

Our Goals	Our Strategies
The Wandering Shire is	Improve accountability and transparency
financially sustainable	Develop an investment strategy that plans for the future and provides cash backed
reserves to meet operational needs	
	Prudently manage our financial resources to ensure value for money

CONSULTATION/COMMUNICATION

Via EMTS

COMMENT

For Council to develop these lots, it will be required to underwrite the development, and there is no guarantee that (a) the subdivision would be approved, and (b) that the lots will sell.

There are other opportunities for Council to develop its housing strategy, that may realise a better cashflow, may enable Council to construct units on other already developed lots in town, and if Council so desires, may enable development on Lot 62 for future sale. The dimensions of Lot 62 would enable construction to BAL 29 with some clearing required. Council may realise Lot 62 now, but bear in mind its value may be diminished because power and water are not connected, nor is it fenced or in anyway prepared for sale. It may be far more attractive to a potential purchaser to have the lot developed and presented.

This could leave Lots 61, 61 and 300 as public open space for projects such as a native adventure park incorporating passive off-road activities such as a BMX track or a nature playground. Such development, provided it is planned for and costed, may attract external funding.

It is recommended that a Housing Strategy Committee be formed to look into the various options for all Council owned undeveloped residential land in the town. If Committee members were able to spend time looking at the lots in question, it will make it easier to make decisions around the table on the future of the lots. The Committee could also make recommendations on any disposals of developed lots to provide cashflow.

VOTING REQUIREMENTS

Simple Majority

OFFICER'S RECOMMENDATION - ITEM 10.2 - HOUSING STRATEGY - COUNCIL OWNED LOTS

That Council forms a "Housing Strategy Committee" comprising (name Councillors & Staff) to fully investigate options for the future development of Council owned land within the townsite, and report these findings back to Council in due course.

AUTHOR'S SIGNATURE:





Chira of Wondori





Shire of Wandering

Wandering Townsite Expansion Strategy

January 2008 Modified 10 July 2008 Modified 6 November 2009 (DoP changes)

Suite 5, 2 Hardy Street South Perth WA 6151 T [08] 9474 1722 F [08] 9474 1172 perth@graylewis.com.au Member of the Australian Association of Planning Consultants Registered Town Planning Consultant

ABN 11 363 195 8556: VFILES 100100 - 100165 \100119 \Townsite Expansion Strategy - see 100701 file \AA Draft Wandering Townsite Expansion Strategy text Modified 6 November 2009

CONTENTS

Page No.

1.0	PURPO	SE	.1
2.0	VISION		.1
3.0	OBJEC	TIVES	.1
4.0	STRAT	EGIES AND ACTIONS	.1
5.0	IMPLE	IENTATION	.3
6.0	RATION	NALE	.3
	Area 1: Area 2: Area 3: Area 4: Area 5: Area 6: Area 7: Area 8:	Town Centre Consolidate Primary School Industrial Short term residential west of Down Street Medium to long term residential expansion north of townsite Medium to long term existing Rural Residential zone to the north of the townsite Medium to long term Rural Residential and Special Residential east of Watt Road Long term Rural Residential south of townsite (former rubbish tip)	.5 .6 .6 .6 s
7.0	BACKG	ROUND	.8
7.1	SNAPS	HOT OF THE SHIRE	.8
7.2	STRAT	EGY PREPARATION	.9

1.0 Purpose

This townsite strategy provides guidance for the future development and expansion of the Wandering townsite.

2.0 Vision

Wandering is a scenic town offering attractive residential and rural lifestyle opportunities. It is a progressive town where the Shire actively facilitates commercial, industrial and residential developments and improvements, including social infrastructure.

The vision is to built on the existing towns strengths, actively encourage new businesses and services, meet the needs of the local community and encourage population growth.

3.0 Objectives

- 1. Provide planning direction for the Shire of Wandering townsite for the next 10 15 years.
- 2. Provide the basis for coordinated decision making on future servicing of the local government area by local, state government and any other service agency.
- 3. Explain/justify the strategic direction for growth and development to all stakeholders.
- 4. Identify key components of the long-term direction for the Shire of Wandering that are crucial to the town's orderly growth and development and recommend actions and strategies to pursue these.
- 5. Give direction to local government, the Department for Planning and Infrastructure, Western Australian Planning Commission, the Minister and the State Administrative Tribunal in assessment of amendments, subdivision, development, applications for review and provide strategic planning support for this decision making.

4.0 Strategies and Actions

Strategy 1

Develop a successful service centre for the district by consolidating the town and improving services and facilities offered to residents and visitors.

Actions

- Develop the town centre as the principal place for retail, commercial, civic and administrative functions in the district.
- Ensure development will not adversely affect local amenities.
- Provide for the efficient and safe movement of vehicles (including trucks, buses, and caravans) and pedestrians.
- Provide sufficient parking spaces for cars, caravans, and buses without compromising pedestrian movements.
- Provide an increased level of public amenities including public toilets, shaded areas, public art and street furniture.

- Provide for expansion of commercial activity to meet current and future demands.
- Identify tourism sites and opportunities in the townsite.
- Prepare and implement a townscape improvement plan and / or streetscape improvements that are complementary to the rural character of the area.
- Seek funding opportunities for public art and/or entry statements into Wandering.
- Seek funding opportunities to develop a profile brochure/ booklet of the Shire to use for marketing of Wandering as a business opportunity.

Strategy 2

Facilitate industrial development which will deliver diverse employment opportunities and support development in the district.

Actions

- Provide a supply of industrial land in Wandering through further subdivision in the existing industrial area.
- Provide for the needs of light and general industry to support the community.
- Provide appropriate buffers between industry and any sensitive land uses, so as to avoid land use conflicts.
- Avoid non-industry related uses establishing in the industrial area.
- Seek funding opportunities to liaise with key stakeholders and major businesses and actively promote Wandering for Industrial development.

Strategy 3

Provide for residential (including rural residential) development and expansion which is economically viable, provides a diversity of lifestyle choice and where residents have convenient access to services and facilities offered in the townsite.

Actions

- Supply a range of lot sizes through the provision of residential and rural residential lots in and adjacent to the townsite.
- Require Subdivision Guide Plans (or Outline Development plans), Land Capability reports, Service reports and analysis of demand where relevant as part of proposed Scheme Amendments.
- Require all Subdivision Guide Plans to incorporate sound planning design principles and adhere to relevant local and state planning policies.

Strategy 4

Implement the recommendations of the groundwater study that was undertaken in March 2002 to provide technical information as the basis of a salinity management strategy under the Rural Towns Program.

Actions

- Revegetate public areas above and around the community centre car park.
- Seek funding for tree planting and revegetation projects.
- Delineate the transmissive zone and devise and economic dewatering strategy.
- Line Dam No.2.

- Manage surface water catchment.
- Rejuvenate the main creek to assist in surface drainage.
- Revegetate areas of dead or dying native vegetation with salt-tolerant trees and shrubs.
- Reduce recharge on cleared land to the west.

Strategy 5

Liaise with relevant servicing authorities to continue to maintain and extend infrastructure to service current and future demands of a growing townsite.

Actions

- Seek necessary upgrading of services to ensure the Shire has sound infrastructure that meets the needs of existing and future residents and businesses.
- Liaise with servicing authorities through advertising of the Townsite Expansion Strategy to allow for future growth and planning.
- Acknowledge water service restrictions for any land above the 290 metre AHD contour (in areas 5, 6, 7, 8 and 9) in this Strategy.
- Ensure that proponents address servicing issues as part of any scheme amendment proposals, particularly as upgrading of town water supply may be required to facilitate subdivision in some areas.

5.0 Implementation

The following steps should be taken to implement the Townsite Expansion Strategy:

- (i) Initial adoption of the Townsite Expansion Strategy by the Shire of Wanderingfor the purpose of conducting advertising and consultation.
- (ii) Advertising of the Draft Townsite Expansion Plan to relevant authorities, affected landowners and the wider community.
- (iii) Consideration of all public submissions and final adoption of the Townsite Expansion Strategy by the Shire of Wandering(with or without modification).
- (iv) Approval of the Strategy by the Western Australian Planning Commission (with or without modification).
- Implementation of the strategies and actions contained in the Townsite Expansion Strategy, including the development frontages shown in the Townsite Expansion Plan (Figure 1).

6.0 Rationale

6.1 Need for a Strategy

The Shire of Wandering recognised that their Town Planning Scheme and Local Planning Strategy require review to facilitate the ongoing development of the Shire. This has arisen largely from the expansion of the Boddington Gold Mine and the dramatic increase in the demand for residential and rural residential properties in the Shire. This demand has resulted in the majority of the available land being developed and a shortage of suitable land for future development.

It was therefore required that the Local Planning Strategy be examined in greater depth to incorporate a Townsite Expansion Strategy. The Townsite Expansion Strategy is an interim

tool and will determine the areas where Council will support rezoning and subdivision applications. In the longer term a full Local Planning Strategy review can occur.

Population projections for the Shire of Wandering only suggest slow and gradual growth to 2021. The projections are summarised in the table below.

Year	2004	2005	2011	2016	2021
Total	340	350	350	360	360

Source: WA Tomorrow

These projections however, do not take into account local economic drivers, such as the Boddington Gold Mine. Neither do they recognise that rising house prices in Perth and the 'tree change' phenomenon which result in people moving to country towns that are located reasonably close to Perth. There is furthermore evidence that retired farmers now remain in the community by moving into town.

It is difficult to predict future demand and growth pressures however, it is anticipated that growth will exceed 3-4% in the medium term.

6.2 Townsite Plan Justification

Area 1: Town Centre

The town centre of Wandering is based on Watts Road and consists of civic and cultural facilities with Council offices/post office, CWA meeting rooms, Shire depot, and Agricultural Hall (including a telecentre). The Wandering Tavern is located on the eastern side of Watts Street.

There is no local shop or fuel outlet. The tavern stocks a limited range of daily convenience items but residents need to travel to a nearby town for shopping. Fuel supplies are obtained from one of the Albany Highway roadhouses, or nearby towns such as Boddington and Narrogin.

The Shire has acquired land on the eastern side of Watts Street opposite the Shire office and is to invite proposals for development of commercial premises including a convenience store (shop and fuel outlet) and adjacent heavy vehicle stopping place. Such development will provide much needed local services, provide impetus for further development and ensure community needs are met.

Area 2: Consolidate Primary School

The primary school is situated on land in close proximity to the towns' recreation facilities. Although this site does not comply with the Department of Education and Training's standard site requirement of 4ha it has good access to the towns' recreational facilities which allows for the shared use thereof. It is therefore not considered suitable that the primary school be relocated to comply with the Departments' site requirements. Given the relatively small student population and proximity to facilities it is appropriate to retain the school on its current site.

Area 3: Industrial

The Shire's Town Planning Scheme provides for an industrial zone at the southern end of the townsite, west of the Wandering-Pingelly Road. The Shire has created 5 industrial lots and has subdivision approval for a further 10 lots.

The indications are that there is sufficient land zoned for industry to cater for future needs for industry in the town. In the longer term there may be an opportunity to extend the zoning to the west. Any further Industrial development to the west would only occur once all existing approved lots had been created and developed, if it was cost effective and there was adequate demand.

Area 4: Short term residential west of Down Street

There has been recent residential subdivision and development of houses in the area bounded by Michibin, Gnowing, Cheetaning, and Down Streets. An area to the west of Down Street is zoned 'Residential R10' and the Shire has extended residential subdivision to maximise use of infrastructure by creating an additional 25 lots.

This area forms a natural extension of the existing townsite with good pedestrian linkages to local services. Expansion has already occurred to cater for short term demand. Any further expansion to the west is limited due to the location of existing creeklines, natural drainage lines and potential drainage issues.

Area 5: Medium to long term residential expansion north of townsite

Land north of the townsite (west of Watts Road), located between residential zoned land to the south and rural residential zoned to the north, are proposed for residential expansion.

The southern portion of Area 5 has already been re-zoned and there is an approved Outline Development Plan proposing 43 lots. Any subdivision adjacent to crown land should encompass larger lots.

There is potential for further expansion to the north however this land is currently zoned 'Rural 'and will require rezoning to 'Residential R10'. The development of the land will be subject to the preparation of an Outline Development Plan which allows for the protection of creek line, and larger lots (2000m²) on the boundary to the rural residential development. The larger lots on the boundary will allow separation between the proposed residential and rural residential to the north.

It is envisaged that the expansion will occur in the medium to long term.

Area 6: Medium to long term existing Rural Residential zone to the north of the townsite

The Strategy Plan acknowledges land to the north of the townsite, west of the North Bannister Wandering Road, as zoned for Rural Residential purposes. This land is better suited to larger lot subdivision due to environmental constraints such as vegetation and creeklines, infrastructure capabilities and is more compatible than residential with the vineyard located to the east.

Subdivision and development of the land will be subject to the preparation of an Outline Development Plan which shows access to the land, linkages to adjacent land holdings, protection of the creek etc. Any amendment to rezone the and will need to include demand analysis.

It is envisaged that this area be developed in the medium to long term and that it could accommodate 200 rural residential lots.

Area 7: Medium to long term Rural Residential and Special Residential east of Watts Road

Land to the north of the townsite, east of the commercial zoned land on Watts Road is proposed for rural residential and special residential development. This land is currently zoned Rural and will require rezoning to Rural Residential. Any proponent will need to address the issue of demand for rural residential lots.

The development of the land will be subject to the preparation of an Outline Development Plan which allows for the protection of Wandering Creek, provide an internal pedestrian link from the town centre to the winery and has access from Watts Street. The Outline Development Plan is also to show and maintain a 500m buffer to the vineyard.

It is difficult to estimate the potential number of lots however it is likely that the expansion will occur in the medium to long term.

Area 8: Long term Rural Residential south of townsite (former rubbish tip)

The former rubbish tip is recommended for the development of rural residential. Larger rural residential lots will allow for building envelopes to be identified outside of landfill areas. This will however be subject to environmental assessment to address any potential contamination issues.

The development of the land for rural residential purposes will require rezoning from 'Public Purposes' to 'Rural Residential'.

It is envisaged that the development will occur in the long term and that the area could accommodate approximately 5-6 lots (depending on the extent of landfill operations).

7.0 Background

7.1 Snapshot of the Shire

The town of Wandering is located 120km south east of Perth on the edge of the Darling Escarpment. The town is the only centre of population in the Shire and the seat of government. Wandering is at the centre of a farming community that produces wheat, coarse grains, and clover, as well as livestock including sheep, cattle and pigs. CBH grain receival storage is located off the Wandering-North Bannister Road just to the north of the town.

Regional roads serving the Shire are Albany Highway, North Bannister-Wandering Road, Wandering Pingelly Road, and the Wandering Narrogin Road. Albany Highway is a major inter-regional north-south route that forms the main route between Perth and Albany. There are roadhouses nearby at North Bannister and Bannister.

• Rural and Agricultural

The predominant land use in the district is agricultural production. Agricultural production has traditionally focussed on cropping and sheep. With changing markets, pressures of increasing land values, and pressures from persons seeking lifestyle change, different forms of agriculture are now been practiced.

Successful vineyards have been established followed by wineries, which has expanded into tourist facilities. Commercial tree plantations are well established, and are expanding, immediately to the west of the Shire. Olives are also cultivated in the district and appear to be well suited to local conditions.

• State Forest

There are extensive areas of State Forest through the north-west and north of the district, managed by the Department of Environment. Approximately 48% of the whole of the district is reserve for State Forest (about 93,000 ha). Significant parts of the State Forest are also reserve for water catchment, for hills dams.

• Boddington Gold Mine

The Boddington Gold Mine (BGM) is located 130 kilometres (80 miles) southeast of Perth and 17km northwest of the Boddington. BGM has had a presence in the region for more than 23 years. Currently, BGM is undertaking an 'Expansion Project' which includes open cut mining from two large open pits and requires the construction of a new processing plant. First production is planned for late 2008 or early 2009.

It is estimated that the mine life will be 15 years (with a potential to extent) and that it will employ 650 permanent workforce. In the production phase, BGM's philosophy is to create local and regional development with employment, training, development and business opportunities targeted at local people.

There is already evidence that the goldmine is contributing towards the towns' development. There has been a dramatic increase in the demand for residential and rural residential properties in the Shire. This demand has resulted in the majority of the available land being developed and a shortage of suitable land for future development.

7.2 Strategy Preparation

The Shire of Wandering has a Local Planning Strategy which identifies the need to cater for growth and provide for a range of lot sizes. The Local Planning Strategy also identifies a need for a Townsite Strategy to accommodate additional residential land.

The Shire of Wandering has had several discussions about the desirability of Council initiating Scheme Amendments to rezone various properties to facilitate ongoing development in the Shire.

The Shire wants to facilitate rezonings to adequately cater for town growth and rising demands for residential and rural residential land due to the Boddington Gold Mine development and the close proximity of Perth to the Wandering townsite. The Shire also recognises that any population increases will assist to support local businesses.

The intention of the Townsite Expansion Strategy is to provide a clear direction for future expansion of the Wandering townsite consistent with the aims and objectives of the Local Planning Strategy.

The Town Site Expansion Strategy provides an opportunity to clearly communicate the Councils vision for future expansion and strategic planning. The document is clear, concise and has broad mapping which provides benefits when communicating with service authorities and the local community.

In the longer term the Townsite Expansion Strategy may be incorporated into the broader Local Planning Strategy as part of any future reviews. In the interim however, the Expansion Strategy is a valuable supporting tool and will assist in dealing with future development and amendment applications.

The following provides a summary of the proposed development areas as indicated on the strategy plan:

- Provide for expansion of commercial activity to meet future demands.
- Provide a supply of industrial land in Wandering through planned subdivision in the existing industrial area.
- In the short term, cater for residential lot demand west of Down Street.
- In the medium to long term, provide residential lots to the north of the townsite. Northern expansion may occur however will require rezoning to 'Residential R10'.
- In the short to medium term, develop the land currently zoned for rural residential development to the north of the townsite.
- In the short to medium term, develop rural residential and special residential east of Watts Road.
- In the medium term, provide rural residential south of the townsite (former rubbish tip)
- Consolidate primary school.

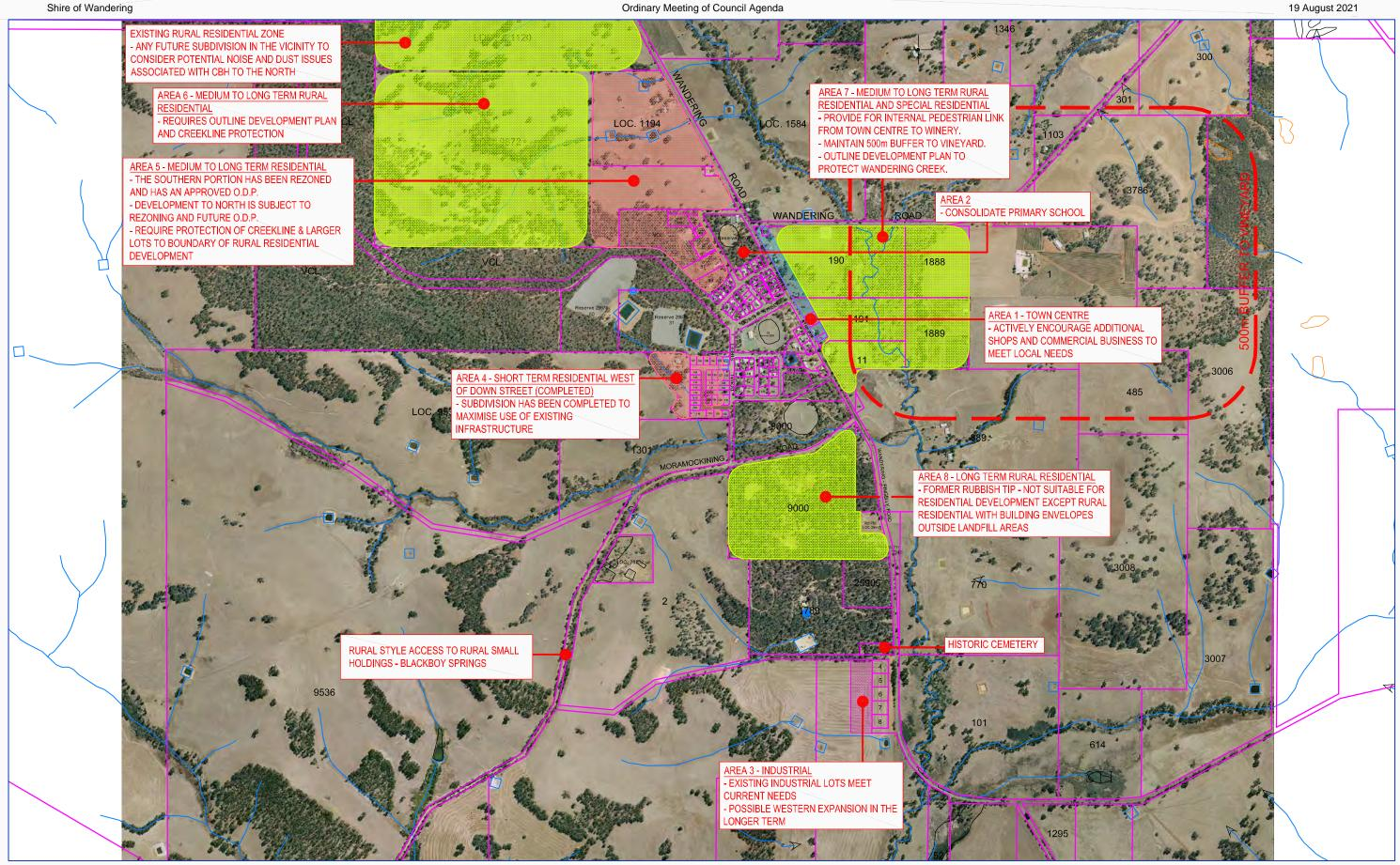
The scale of development is, and will remain, limited to the capacity of each development site to accommodate on-site effluent disposal. Wandering is not identified in the draft Country Sewerage Policy as a priority town for sewerage. A maximum residential density of R10 is to apply under the draft Policy. Lot sizes for residential development may in the future be larger than otherwise required, to satisfy the draft Country Sewerage Policy.

The physical and social infrastructure required to support the subdivision and development of Rural Residential land exist in Wandering, and there will not be any undue difficulty in satisfying additional demand. Such development will assist in stimulating further growth in the town. Generally the Council is more likely to support those proposals that are likely to contribute to growth of the town.

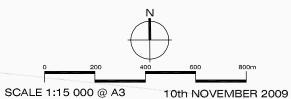
There are sufficient areas available on the existing recreations grounds (land bounded by Down Street, Watts Street, Sewell Street and Michibin Street) to accommodate future needs.

The existing rubbish disposal site is on freehold land owned by the Shire south of Moramockining Road. The site is adequate for foreseeable needs.

Ordinary Meeting of Council Agenda



TOWNSITE EXPANSION STRATEGY WANDERING



JOB REFERENCE: 100701

THE DOCUMENT MAY ONLY BE USED FOR THE PURPOSE FOR WHICH IT WAS COMMISSIONED AND IN ACCORDANCE WITH THE TERMS OF ENGAGEMENT FOR THE COMMISSION. UNAUTHORISED USE OF THIS DOCUMENT IN ANY FORM WHATSOEVER IS PROHIBITED.



Suite 5, 2 Hardy Street South Perth, WA 6151 T (08) 9474 1722 F (08) 9474 1172 perth@graylewls.com.au

Page 25

11. OTHER OFFICER'S REPORTS

11.1.APPLICATION FOR PLANNING APPROVAL – DWELLING – LOT 8512 CHARLTON ROAD, WANDERING

PROPERTY DETAILS					
Assessment No:	A174	Owner:	Grant Edw	ard White & Kerry Lynette White	
Corresp. No: PA224 Date Received:		Date Received:	29 June 2021		
Lot/Location No: Lot 8512 on Deposited Plan 123761					
Street Name: Charlton Road		Suburb:	Wandering		

PURPOSE:	
Description of Proposed Use:	Single House
Nature of any existing buildings and or/use:	Outbuilding
Zoning:	Rural Residential
Zoning Use Code:	Р
Heritage Listed:	Ν
Setback variation required:	Ν
Policy Applicable:	Y – Local Planning Policy No. 2 – Permitted Uses
Author of Report:	Ben Laycock – Senior Town Planner, Altus Planning
Date of Meeting:	19/08/2021

BACKGROUND:

The Shire has received an application for planning approval from The Rural Building Company to construct a single storey residential dwelling at Lot 8512 Charlton Road, Wandering.

The subject site is located to the north-west of the Wandering Town Site and measures 40.5395ha. It is bound by Charlton Road to the north and North Bannister-Wandering Road to the east, with undeveloped Rural Residential properties immediately to the west and south. Aside from one (1) outbuilding in the eastern portion of the site which is accessed via a gravel driveway from North Bannister-Wandering Road, the subject site is otherwise absent of any other development. Refer to Figure 1 below.



Figure 1: Aerial imagery with cadastral overlay of subject site and surrounds (Source: Landgate 2021)

COMMENT:

Town Planning Scheme No. 3

The subject site is zoned 'Rural Residential' under the Shire of Wandering's Town Planning Scheme No. 3 ('TPS3' or 'the Scheme'). The objectives for the Rural Residential zone are provided at clause 4.2 of the Scheme and state as follows:

- a) to select areas wherein closer subdivision will be permitted to provide for such uses as hobby farms, horse breeding, rural-residential retreats, and rural-based commercial uses that are consistent with a rural residential zone.
- *b)* to generally select areas that are within approximately 8 kilometres of the town of Wandering to facilitate the provision of services to residents.
- c) to make provision for retention of the rural landscape and amenity in a manner consistent with the orderly and proper planning of such areas.
- d) having regard for the size of the district, the fragile nature of the environment in many places, and the difficulties faced by the local government in providing services away from the town of Wandering, the local government will generally favour Rural-Residential zones be located close to the town of Wandering and then only where the environmental impacts are manageable.

In accordance with Table 1 - Zoning Table of the Scheme, a 'dwelling' is a 'P' or permitted use within the Rural Residential zone, provided that the use complies with the relevant development standards and requirements of the Scheme.

The site requirements at clause 5.16.1 of the Scheme provide the following minimum building setbacks for development in the Rural Residential zone:

Front : 30.0m Rear : 10.0m Side : 10.0m

The proposal complies with the aforementioned setback requirements.

Clause 5.16.3a) of the Scheme states that planning approval is required for all development within the Rural Residential zone, including a single house. However, this is inconsistent with clause 61 of the Deemed Provisions and in accordance with Note 2 that accompanies r. 10 of the *Planning and Development (Local Planning Schemes) Regulations 2015*, the Deemed Provisions prevail to the extent of the inconsistency. This is addressed by the Shire's Local Planning Policy No. 2 – Permitted Uses ('LPP2') which notes at clause 2 that planning approval is not required where:

- (a) It does not necessitate the exercise of a discretion by the local government under the Scheme to vary the provisions of the Residential Planning Codes;
- (b) It is not located in a Heritage Area designated under the Scheme;
- (c) It is not on a lot abutting an unconstructed road or a lot which does not have frontage to a constructed road (Clause 5.12);
- (d) It is not a transported building (Clause 5.9); and
- (e) The development site does not have a BAL-40 or BAL-FZ rating (Part 10A Deemed Provisions).

The trigger for planning approval in this instance is subclause (e) which is discussed below.

State Planning Policy 3.7 – Planning in Bushfire Prone Areas

The subject site is partially located within a bushfire prone area and a pre-development bushfire attack level ('BAL') of BAL-FZ has been determined. Clause 6.2b) of State Planning Policy 3.7 – Planning in Bushfire Prone Areas ('SPP3.7') outlines that development applications which have, or will, on completion, have a rating of BAL-12.5 or BAL-29, may be considered for approval, subject to compliance with the following measures in clause 6.5:

- a) Provides a BAL assessment prepared by an accredited Level 1 BAL Assessor;
- b) Identifies any bushfire hazard issues; and

c) Provides an assessment against the bushfire protection criteria requirements contained within the Guidelines.

Notwithstanding the BAL-FZ rating, the application has been supported by a Bushfire Management Statement ('BMS') prepared by Entire Fire Management. This BMS addresses the applicable elements of the Guidelines and targets a BAL rating of BAL-12.5 through the implementation of an Asset Protection Zone ('APZ').

Whilst the BMS provides generic requirements for the implementation of an APZ and does not specify the extent of vegetation modification that will be required in this particular instance, the Applicant's BAL assessor has advised that the required extent of clearing is likely to be limited to the removal of a dead tree and a small amount of burning off. On this basis, it is considered that the proposal is capable of support subject to a condition stating that the approval of the Shire will be required for the removal of any trees on the property.

POLICY:

- Planning and Development Act 2005
- Planning and Development (Local Planning Schemes) Regulations 2015
- Shire of Wandering Town Planning Scheme No. 3
- State Planning Policy 3.7 Planning in Bushfire Prone Areas

OFFICER'S RECOMMENDATION – ITEM 11.1 - APPLICATION FOR PLANNING APPROVAL – DWELLING – LOT 8512 CHARLTON ROAD, WANDERING

That Council approves the application for planning approval, submitted by The Rural Building Company to construct a single storey residential dwelling at Lot 8512 Charlton Road, Wandering, subject to the following conditions:

Conditions

- 1. The development hereby approved shall occur generally in accordance with the plans and specifications submitted with the application and these shall not be altered or modified without the prior written approval of the Council.
- 2. All stormwater generated by the proposed development shall be managed and disposed of to the specifications and satisfaction of the Shire of Wandering.
- 3. A notification pursuant to section 165 of the *Planning and Development Act 2005* is to be placed on the certificate of title within 60 days of the date of this approval. The notification is to state as follows:

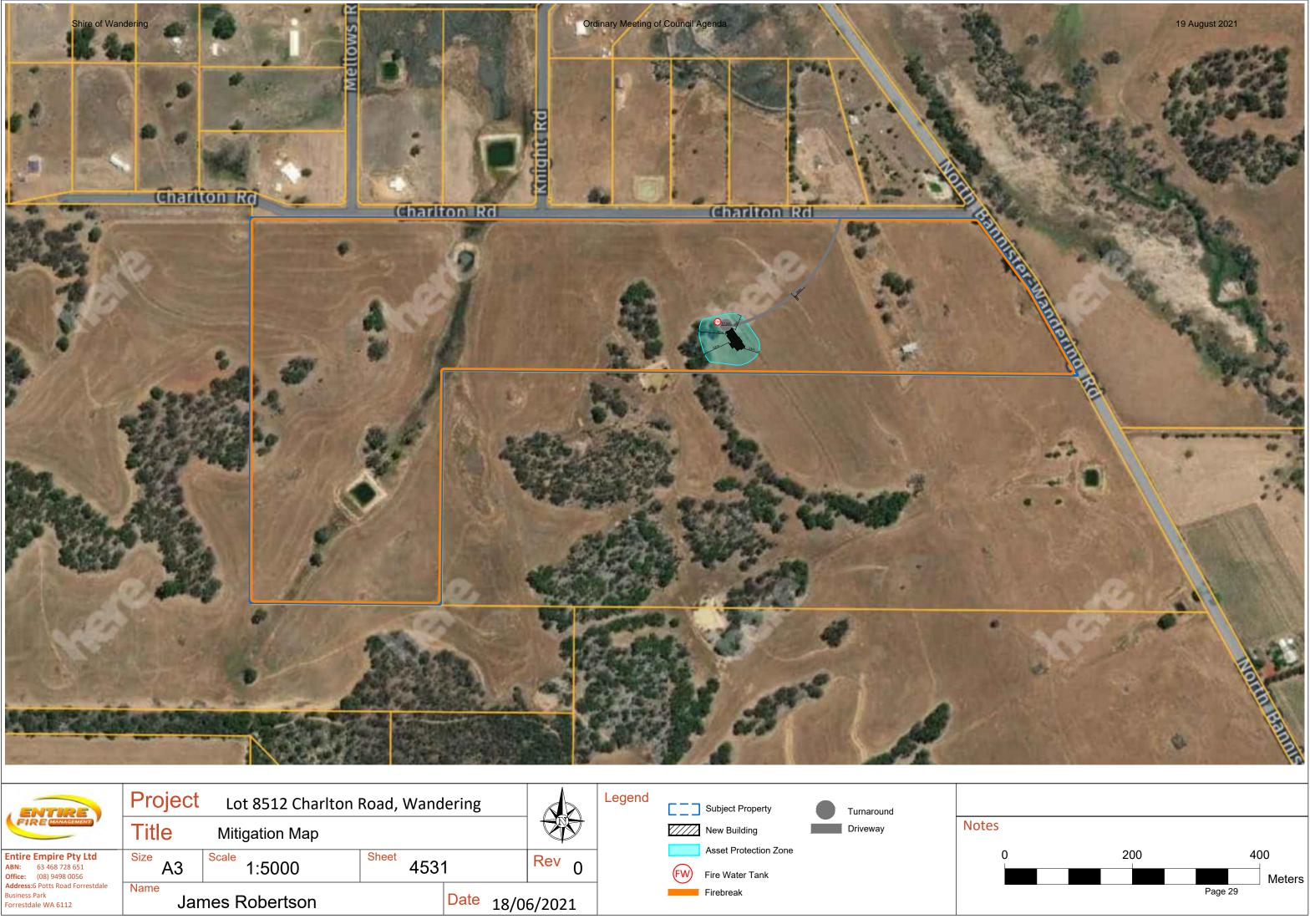
"this lot is located within a bushfire prone area and may be subject to additional planning and building requirements"

- 4. Compliance with the relevant Health Regulations to the satisfaction of the Environmental Health Officer, including a new effluent disposal system that complies with the *Health (Treatment of Sewage and Disposal of Effluent and Liquid Waste) Regulations 1974*.
- 5. Satisfactory buildings plans being approved by the Shire.
- 6. No clearing of trees or shrubs to be undertaken without the prior written approval of the Shire.

VOTING REQUIREMENTS:

Simple Majority.

AUTHORS SIGNATURE



	Project Title				Legend	Subject Property	Turnaround Driveway	Note
	Inte	Mitigation Map						
Entire Empire Pty Ltd	Size	Scale	Sheet	Rev o	-	Asset Protection Zone		
ABN: 63 468 728 651 Office: (08) 9498 0056	A3	1:5000	4531			FW Fire Water Tank		
Address:6 Potts Road Forrestdale Business Park Forrestdale WA 6112	Name Jar	nes Robertson	Date 18	/06/2021		Firebreak		

11.2.FIVE YEAR FOOTPATH PLANS

Proponent	Shire of Wandering						
Owner	Shire of Wandering						
Location/Address	Wandering Town Area						
Author of Report	Barry Gibbs, EMTS						
Date of Meeting	Council Meeting – 19/08/2021						
Previous Reports	Council Meeting – 17/06/2021						
Disclosure of any Interest	Nil						
File Reference	12.122.12204						
Attachments	Draft Path Network Map and Maintenance & Construction Scope of Works						

BRIEF SUMMARY

For Council to consider a proposed Footpath and Duel Use Paths (DUP) within the Wandering Town Site and Walk/Bike Trails within the Shire for public consultation and submissions

BACKGROUND

The Shire of Wandering has no formal program for the maintenance and construction of paths within the Shire. Currently the work is done on an ad hoc basis which makes it difficult to fully comply with our current Asset Management Plan level of service. Grant funding without a community endorse plan to improve our current path network would limit the possible success of any application.

Based on these facts the Shire requested community feedback on a draft Footpath and Duel Use Paths (DUP) within the Shire of Wandering.

The Shire received 3 submissions to the advertised draft plan after advertising on the Shires Website, Facebook and in the July community newspaper the ECHO. The EMTS also spoke with the craft Group regarding the policy and had positive feedback but on new submissions.

The three submissions were for:

- additional bike path from Turton Street to Wandering Downs estate along the North Bannister Wandering Road;
- Link path between the "Old Machinery" shed and the steps on the eastern side of the oval; and
- Development to a section of the walk trail from Down Street to the Caravan Park.

All these new submissions have been included in the plan but not included in the proposed 5 years capital work program for 2021-2026

FINANCIAL IMPLICATIONS

The condition of our current path network is fair to good for a small rural community, but the existing network needs increase maintenance work as little has been spent on the path network for at less the past 5 years.

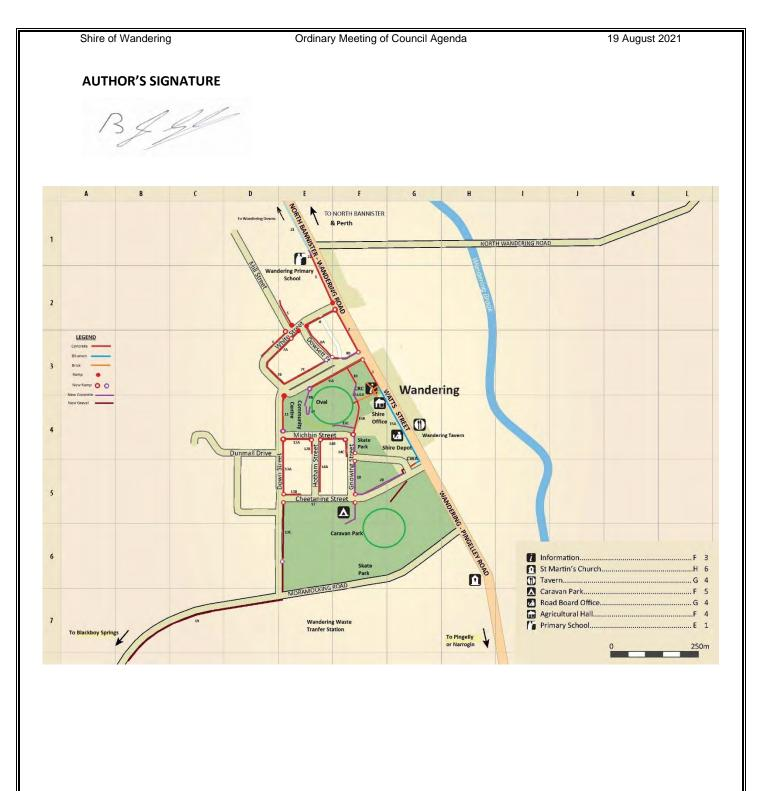
The five-year maintenance and renewal programme along with installation of access new ramps is very manageable and will achieve a good outcome for the community. Funding may be available for DUP's and Bike Trails if Council has a community endorsed plan for future funding applications.

COMMENT

The community feedback has been positive and I believe will be well supported if Council approves the five (5) year works program.

OFFICERS RECOMMMENDATION – ITEM 11.2 - FIVE YEAR PATH NETWORK PLAN

That Council endorse the attached Maintenance and Capital Five-Year Path Network Plan for 2021 -2026 and review the plan again in 2024.



	Footpath									
riority	Number		Start	End	Length	Width	Area	Total Area	Material	Scope of Work
	1	WANDERING - PINGELLY ROAD	50	200	150	2.1	315	315	Insitu Concrete	Nil
1	2	WANDERING - PINGELLY ROAD	200	355	155	2.1	325.5	325.5	Insitu Concrete	Replace 4m of footpath to improve drainage
1	3	WANDERING - PINGELLY ROAD	360	420	60	2.1	126	126	Insitu Concrete	Replace 17m of footpath to improve grade and drainage
	4	WHITE STREET	11	129	113	2.1	237.3	237.3	Insitu Concrete	Nil
	5	MILL STREET	6	93	86	2.1	180.6	180.6	Insitu Concrete	Nil
	7b	WESTWOOD ROAD	0	100	98	2.1	205.8	205.8	Insitu Concrete	Nil
4	7c	DOWN STREET	113	274	161	2.1	338.1	338.1	Insitu Concrete	Replace 42m of footpath between No 10 to No 14 poor condition
	8a	DOWSETT STREET	0	131	138	2.1	289.8	289.8	Insitu Concrete	Nil
	9A	DOWN STREET	7	166	157	2.1	329.7	329.7	Insitu Concrete	Nil
	10	Car Park Path (Machinery Shed)	0	29		2			Insitu Concrete	Nil
3	11	DOWN STREET	271	383	112	2.1	235.2	235.2	Insitu Concrete	Replace 7m of footpath damaged path
	12b	HOTHAM STREET	0	54	67	2.1	140.7	140.7	Insitu Concrete	Nil
3	13a	DOWN STREET	383	569	186	2.1	390.6	390.6	Insitu Concrete	Replace 2m of footpath damaged path
3	13a	DOWN STREET	383	569	186	2.1	390.6	390.6	Insitu Concrete	Replace 15m of footpath damaged path
	13b	CHEETANNING STREET	400	456	56	2.1	117.6	117.6	Insitu Concrete	Nil
	14a	HOTHAM STREET	0	175	175	2.1	367.5	367.5	Insitu Concrete	Nil
	14b	MICHIBIN STREET	113	210	107	2.1	224.7	224.7	Insitu Concrete	Nil
	14c	GNOWING STREET	0	54	77	2.1	161.7	161.7	Insitu Concrete	Nil
	15A	WANDERING - PINGELLY ROAD	420	720	300	3.4	1020	1020	Bituminous Seal	Reseal with 5 mm stone
5	15B	Oval (eastern side Footpath)	0	143	143	2.1	300.3	300.3	Insitu Concrete	Replace 16m of footpath damaged path
	16a	ANZAC WALKWAY PATH	0	4	4	4.2	16.8	16.8	Brick Paving	Nil
	16b	ANZAC WALKWAY PATH	4	15	11	3.8	41.8	41.8	Brick Paving	Nil

Shire of Wandering

Ordinary Meeting of Council Agenda

19 August 2021

	Footpath									
Priority	Number	Road	Start	End	Length	Width	Area	Total Area	Material	Scope of Work
1	2	WANDERING - PINGELLY ROAD	200	355	155	2.1	325.5	325.5	Insitu Concrete	Install new access ramps
1	3	WANDERING - PINGELLY ROAD	360	420	60	2.1	126	126	Insitu Concrete	Install new access ramp
2	6	WHITE STREET	175	290	140	2.1	294	294	Insitu Concrete	Install new access ramp
2	7a	WHITE STREET	140	290	172	2.1	361.2	361.2	Insitu Concrete	Install new access ramp
5	7c	DOWN STREET	113	274	161	2.1	338.1	338.1	Insitu Concrete	Add 8m of footpath & access ramp (Dowestt St intersection)
	8b	DOWN STREET	65	110	51	2.1	107.1	107.1	Insitu Concrete	Add 59 of footpath & access ramp (Dowestt St to Watts St)
	9B	DOWN STREET	7	166	157	2.1	329.7	329.7	Insitu Concrete	Add 51m of footpath & access ramp to Community Centre
5	11	DOWN STREET	271	383	112	2.1	235.2	235.2	Insitu Concrete	Add 9m of footpath & access ramp (Dowestt St intersection)
2	12a	MICHIBIN STREET	0	114	114	2.1	239.4	239.4	Insitu Concrete	Install new access ramps
2	13a	DOWN STREET	383	569	186	2.1	390.6	390.6	Insitu Concrete	Install new access ramp Cheetaning Street
	13c	DOWN STREET	580	718	138	2.1	290	290	Gravel	Install kerbing and gravel footpath to community walk trail
	14b	MICHIBIN STREET	113	210	107	2.1	224.7	224.7	Insitu Concrete	Install new access ramps
		Oval (eastern side Footpath Steps)	0		-	2.1	67.2	-	Insitu Concrete	Install 32 m of new concrete footpath to southern access gate
	15C	Oval (southern side access)	0	161	161	2.1	338.1	338.1	Insitu Concrete	Install ramp to oval to replace existing steps
		Oval (eastern side linl from steps				_				
		to old machinery shed)	29			2	124		Insitu Concrete	Add 62 m of footpath
6	17	Oval Western side access Ramp	0	30	30	2.1	63	63	Insitu Concrete	Install ramp to oval to from Community Centre
	18	Gnowing Street- DUP	0	300	300	2.5	750	750	Insitu Concrete	Install 300 m of new concrete footpath from Michbin St to Caravan Park
			-							Install 13.3km? of new gravel bike trail from Caravan Park to Hotham
	19	Bike trail to Albany Hwy	0			2	0	0	Gravel	River Floodway
		Cheetaning Street	250	70	180	2	360	-	Insitu Concrete	Install 180 of concrete footpath from Gnowing St to Sewell St
		Bike trail from Turton St to								Install 1.9km of new bitumen seal gravel shoulder bike trail from Turtor
	21	Charleton Road	26130	24230	1900	2.1	3990	3990	Bitumen Seal	St to Charleton Rd
	22	Watts Street	50	40	10	2.1	21	21	Insitu Concrete	Install 10 m of concrete footpath from end of footpath to school gate

11.3.COMMUNITY FINANCIAL ASSISTANCE PROGRAM APPLICATION – WANDERING GOLF CLUB

Proponent	Shire of Wandering						
Owner	Wandering Golf Club						
Location/Address	306 North Wandering Road, Wandering						
Author of Report	Lisa Boddy						
Date of Meeting	19 August 2021						
Previous Reports	Nil						
Disclosure of any Interest							
File Reference	08.084.08406						
Attachments	Grant Application Form						

BRIEF SUMMARY

Council is requested to consider a funding application for the 2021/22Community Grant Scheme.

BACKGROUND

The Shire's Community Grant Scheme provides financial assistance to community groups to build an engaged and vibrant community that delivers benefits to the local community and thelocal economy. Funds are available for projects or events which benefit the local community.

Applications have been invited from eligible organisations and fall into two categories – Major Community Grants (Over \$2,000) and Minor Community Grants (up to \$2,000). In-kind services and volunteer labour are eligible components of the total project costs. Successful projects will have clearly identified and evidenced the need for the project. Funding is for undertaking projects and programs within the Shire of Wandering or that provide benefit to residents and visitors of the Shire of Wandering.

MAJOR COMMUNITY GRANTS (OVER \$2,000)

Major Community Grants may be used for any purpose, but are generally provided for purposes such as building purchase or construction, purchase of equipment, ground-works etc. Applications should address the following criteria:

- Type or organisation (eg sport, community, hobby, health and welfare, artistic, religious etc);
- Organisation membership;
- Nature of service/facility provided;
- Project details/planning/design/timing;
- Demonstrated need or community benefit;
- Financial position of the applicant;
- Financial viability of project;
- Other financial/in kind contributions;
- On-going management;
- Existing services and facilities of a like nature, within Wandering;
- Provision of quotes (2) for all items greater than \$1,000 in value; and
- Provision of a detailed project budget including GST breakdown.
- Details of applications to other possible funding sources. (eg Dept of Sport and Recreation, Healthways, Lotteries, etc.)
- Licensed clubs, under the Liquor Act, must disclose the amount of income generated from the sale of alcohol.

MINOR COMMUNITY GRANTS (UP TO \$2,000)

Minor Community Grants may be used for any purpose, including minor building construction, maintenance or repair, equipment purchases or hire, events or functions, relief from Council fees and charges etc.

Applications should address the following criteria:

• Type of organisation (eg sport and recreation, community based, general interest, health and welfare, artistic, religious etc);

- Organisation membership;
- Nature of service/facility provided;
- Demonstrated need or community benefit;
- Applicant's financial position;
- Purpose of the grant; and
- Provision of a detailed project budget including GST breakdown.
- Details of applications to other possible funding sources. (eg Dept of Sport and Recreation, Healthways, Lotteries, etc.)
- Licensed clubs, under the Liquor Act, must disclose the amount of income generated from the sale of alcohol.

Some projects, either in their entirety or elements of the project may not be eligible for funding. They are:

- Ongoing expenditure in the form of operating or administrative costs.
- Applications that are insular or of self-interest.
- Applications that benefit personal business aspirations.
- Purchase of alcohol.
- Projects whose goals or strategies are not included within the Shire of Wandering Community Strategic Plan.
- Applications for projects outside the Shire of Wandering.

For applications to proceed to assessment they must:

- be submitted on the appropriate form
- include all the requested information
- include a signed declaration from the applicant to acknowledge the Shire if funding is successful;
- ensure the applicant demonstrates its ability to manage the project;
- not be due to commence until after the notification date.

STATUTORY/LEGAL IMPLICATIONS

Local Government Act 1995 – Part 6 Financial Management

POLICY IMPLICATIONS

Policy 48 – Community Funding, Grants and Donations

FINANCIAL IMPLICATIONS

A total of \$15,000 has been allocated in the 2021/22 Budget, to date the total of these funds remain available.

STRATEGIC IMPLICATIONS

RETAIN AND GROW OUR POPULATION

Our Goals	Our Strategies					
Our permanent and transient	We promote the lifestyle and business opportunities of Wandering					
population grows	We support Early Years and Youth					
	We encourage Aging in Place					
People feel safe, connected and	Facilitate and support activities that optimise use of our facilities					
actively involved in the	Assist Community and sporting organisations to remain sustainable and					
community	active					
	Engage and celebrate local culture, both indigenous and non-indigenous					

CONSULTATION/COMMUNICATION

Nil

COMMENT

The Community Grants Scheme began on 1 July 2021 and has no closing date, with applications being assessed as they are received. An application was received from the Wandering Golf Club, with a total request for funding of \$5,000.

A summary of the application is as follows.

Applicant	Project	Requested Funding
Wandering Golf Club	Upgrade to Men's Change Rooms	\$5,000

The Wandering Golf Club would like to upgrade the Men's Change Rooms to allow space for members and visiting golfers to change and to repair the current ablutions. By upgrading the change rooms it will enable the Golf Club to nominate for Association and Regional competitions.

VOTING REQUIREMENTS

Simple Majority

OFFICER'S RECOMMENDATION - ITEM 11.3 - COMMUNITY FINANCIAL ASSISTANCE PROGRAM

APPLICATION

That Council approve the application from the Wandering Golf Club for \$5,000 towards the upgrade of the male changerooms.

AUTHOR'S SIGNATURE:

Address:

Telephone:



SHIRE OF WANDERING

08 9884 1056

22 Watts St Wandering WA 6308

Email: reception@wandering.wa.gov.au Office Hours: 8:30am - 4:30pm



GRANT APPLICATION FORM

Name of Organisation:	Wandering Golf Club Inc					
Contact Person:	Monica Treasure					
Position:	Treasurer					
Phone Number:	0448453799					
Email Address:	wanderinggolfclub@gmail.	com				
Postal Address:	PO Box 33, Wandering WA	6308				
ABN: 18 744 119 409	Are you registere	d for GST: 🗌 Yes	X No	Are you i	incorporated: 🔀 Yes	🗌 No
Date of event or activity:	September 2021					
Project / Event Title:	Men's Changeroom Renov	vations				
Amount requested:	\$5,000.					
Do you require in-kind su	pport: 🗌 Yes 🛛 No					
If so please provide detai	13.					
What is the purpose of yo	our project:					
for the ablutions to be re	s are in need of an upgrade, to epaired. The current change ro is are required on the ablutions	oms have been ma	intain to a clea	n standard a	and have been workab	le
How will it benefit the Wa	andering community:					
knowing they have the al that benefit a healthy life	rooms it will enable the Wand bility to provide clean, function estyle, in a community that has participation within the club.	al facilities. It will a	also benefit the	community	through providing fac	cilities
The Wandering Golf Club Acknowledgment of Shire	e support from the Shire of Wa will acknowledge the support f of Wandering's support in new ity to place Shire of Wandering	rom the Shire of V vsletters, publicatio	ons and other co		on materials relating t	o the
 I acknowledge that: I am authorised to m The information prov I may be required to I give my permission for t 	ake this application on behalf o vided is true and correct. supply further information to o he Shire of Wandering to prom	enable consideratio note this grant as pa	on of this applic		the second se	and the second second
Name: MOMCA	Treasure	Signed:	and the second	2	Date: 30.7	21
Office Use Only		ET us a	Index d	The second second		
Central Records Ref:	GR458	¥] N&A	Updated		Dute	-
Name:	Belinda Knight	and the second	and the		Date: 09/08/20	021

Wandering Road District Established 1874

11.4.WANDERING GOLF CLUB LEASE RENEWAL

Proponent	Wandering Golf Club
Location/Address	Reserve 18183 – North Wandering Road
Author of Report	Barry Gibbs
Date of Meeting	19/08/2021
Previous Reports	18/03/2021
Disclosure of any Interest	Nil
File Reference	11.113.11300 – Public Parks, Gardens & Reserves
Attachments	Proposed Lease - Wandering Golf Course (under separate cover)

BRIEF SUMMARY

To endorse the new lease for Reserve 18183, 306 North Wandering Road between the Shire of Wandering and the Wandering Golf Club.

BACKGROUND

The Shire entered into lease agreement with the Wandering Golf Club (Incorporated) on the 1 January 1998. The lease was for a period of 21 years, which is the maximum time a lease can be entered into under the Reserves Vesting Order. This means the lease expired on the 31 December 2018.

The Wandering Golf Club has approached the Shire to renew the lease for a similar period of time under the same arrangements with an annual fee of \$1.00.

The Shire has developed a new lease agreement in conjunction with the Wandering Golf Club which is attached.

STATUTORY/LEGAL IMPLICATIONS

Local Government Act 1995

Bush Fire Act 1954

POLICY IMPLICATIONS

Policy 26 Asset Management Policy 30 Use of Shire Facilities and Property

FINANCIAL IMPLICATIONS

Annual rental income of \$1 including GST.

STRATEGIC IMPLICATIONS

RETAIN AND GROW OUR POPULATION

Our Goals	Our Strategies
People feel safe, connected and	Facilitate and support activities that optimise use of our facilities
actively involved in the community	Assist Community and sporting organisations to remain sustainable and active
community	

CONSULTATION/COMMUNICATION

Golf Club President - Bruce Dowsett

Golf Club Secretary - Dawn Dowsett

Manager of Works - Bradley Hunt

CEO – Belinda Knight

COMMENT

The lease includes a right of access on the southwest side of the Reserve for the Wandering Boddington Clay Target Club and Telecommunication Towers to the east of the Reserve.

VOTING REQUIREMENTS

Simple Majority

OFFICER'S RECOMMENDATION - ITEM 11.4 - WANDERING GOLF CLUB LEASE RENEWAL

That Council endorses attached lease agreement, between the Wandering Golf Club and the Shire of Wandering for Reserve 18183, 306 North Wandering Road, Wandering., for the period 01/09/2021 - 01/09/2031 with an option for a further ten (10) years.

AUTHOR'S SIGNATURE:

BJS

12. COUNCILLOR'S REPORTS ON MEETINGS ATTENDED

12.1.COUNCILLOR'S MEETINGS ATTENDED SINCE LAST COUNCIL MEETING

Cr Whitely – HWEDA Workshop 20/07/2021 & HWEDA AGM 10/08/2021

Cr Turton & Cr Parsons – Regional Road Group – 30/07/2021

13. ELECTED MEMBERS' MOTION OF WHICH PREVIOUS NOTICE HAS BEEN GIVEN

Nil

14. NEW BUSINESS OF AN URGENT NATURE INTRODUCED BY DECISION OF MEETING

14.1.COUNCILLORS AND /OR OFFICERS

15. CONFIDENTIAL ITEMS

COUNCIL DECISION – 15.1 CONFIDENTIAL ITEMS

That Council, pursuant to s5.23(2)(a) and s5.23(2)(e) of *the Local Government Act 1995*, close the meeting to members of the public to discuss matters affecting an employee or employees, and a matter that if disclosed would reveal information that has a commercial value to a person.

15.1.CEO RECRUITMENT - CONFIDENTIAL

Proponent	Shire of Wandering
Owner	
Location/Address	
Author of Report	Belinda Knight, CEO
Date of Meeting	19/08/2021
Previous Reports	Nil
Disclosure of any Interest	Nil
File Reference	14.145.14500
Attachments	Nil

BRIEF SUMMARY

To commence the recruitment process for a replacement CEO.

15.2.CONFIDENTIAL – LOT 801 WATTS STREET, WANDERING

Proponent	
Owner	Shire of Wandering
Location/Address	Lot 801 Watts Street, Wandering.
Author of Report	Belinda Knight, CEO
Date of Meeting	19/08/2021
Previous Reports	05/08/2021 General Planning Forum
Disclosure of any Interest	Nil
File Reference	
Attachments	

BRIEF SUMMARY

To consider options for disposal of Lot 800 Watts Street, Wandering.

COUNCIL DECISION – 15.3 CONFIDENTIAL ITEM

That Council, pursuant to s5.23(2)(a) of *the Local Government Act 1995*, reopen the meeting to members of the public.

16. INFORMATION ITEMS

16.1.SCHEDULE OF ACCOUNTS PAID FOR THE PERIOD - 01/07/2021 - 31/07/2021

Proponent	Internal Report
Location/Address	
Author of Report	Sophie Marinoni, Finance Officer
Date of Meeting	19/08/2021
Disclosure of any Interest	Nil
File Reference	10.1.6
Attachments	List of Accounts Paid for Month

BRIEF SUMMARY

To ratify payments made during the month of July 2021

BACKGROUND

The listing of payments for the month of July 2021 through the Municipal and Trust accounts are attached.

STATUTORY/LEGAL IMPLICATIONS

Local Government (Financial Management) Regulations 1996 - r12 & r13

POLICY IMPLICATIONS

Policy 12 – Purchasing and Tenders

Policy 40 – Payment for Goods and Services

FINANCIAL IMPLICATIONS

Shire of Wandering

CERTIFICATE OF EXPENDITURE 19/08/2021



This Schedule of Accounts to be passed for payment, covering

Payment Method	Cheque/EFT/DD Number	Amount	
Municipal Fund:			
Electronic Funds Transfers	EFT6645 - EFT6711	\$277,063.30	
Direct Debits	DD3703.2 - DD3715.11	\$21,284.34	
	TOTAL	\$298,347.64	

to the Municipal and Trust Accounts, totalling \$298,347.64 which were submitted to each member of the Council on 19/08/2021, have been checked and fully supported by vouchers and invoices which are submitted herewith, have been duly certified as to the receipt of goods and the rendition of services and as to prices, computations, and costings.

Belinda Knight CHIEF EXECUTIVE OFFICER

Chq/EFT	Date	Name	Description	Invoice Amount	Payment Amount
EFT6645	16/07/2021	Advanced Traffic Ma	nagement		-\$10,539.10
	31/05/2021		Traffic control - Narrogin Wandering Rd Labour	\$ 2,588.85	
	09/06/2021		Traffic control - Narrogin Wandering Rd Labour	\$ 7,950.25	
EFT6646	16/07/2021	Allwest Plant Hire			-\$ 1,092.30
	08/06/2021		Replace window	\$ 1,092.30	
EFT6647	16/07/2021	Altus Dianning	Labour, Window, Travel		¢ F7 7F
EF16647	16/07/2021 05/07/2021	Altus Planning	Town Planning Consultant	\$ 57.75	-\$ 57.75
	03/07/2021		Labour	J J1.1J	
EFT6648	16/07/2021	Armadale Mower Wo	orld & Service Co		-\$ 15.12
	10/06/2021		Parts - Chainsaw	\$ 15.12	
			Spark plugs		
EFT6649	16/07/2021	Australia Post		4	-\$ 1,321.32
	03/07/2021		Supplies - Post Office \$1.10 box stamps, \$1.10 box stamps, \$1.10 box stamps, Prepaid parcel medium, Prepaid parcel large, Express post medium, Domestic registered post envelope, Concession stamps, \$0.05 stamps, \$0.20 stamps, PPL registered post	\$ 1,321.32	
EFT6650	16/07/2021	BOC			-\$ 79.96
	28/06/2021		Container Service Oxygen, Acetylene, Argoshield, Medical Oxygen	\$ 79.96	
EFT6651	16/07/2021	Best Office Systems			-\$ 311.68
	29/06/2021		Copier contract - CRC B&W Copies, Colour Copies, Echo	\$ 192.68	
	06/07/2021		Staple refill CRC	\$ 119.00	
FT6652	16/07/2021	Boddington IGA			-\$ 322.15
	24/06/2021		CRC Program - Book launch Catering	\$ 322.15	
FT6653	16/07/2021	Brendan Whitely			-\$ 2,301.50
	30/06/2021		Councillor allowances Meeting allowance, IT allowance	\$ 2,301.50	
EFT6654	16/07/2021	Brookton Plumbing			-\$ 930.00
	28/06/2021		Pump out - Community Centre & Public Toilet <i>Pump out septic tank, Pump out</i> grease trap	\$ 930.00	
EFT6655	16/07/2021	Child Support Agency	/		-\$ 96.57
	07/07/2021		Payroll deductions	\$ 96.57	
EFT6656	16/07/2021	FitzGerald Strategies			-\$ 606.95
	02/07/2021		Annual subscription Awards Interpretation Service	\$ 606.95	
EFT6657	16/07/2021	G Carstairs & Co	·		-\$ 2,200.00
	20/06/2021		CRC access ramp Labour	\$ 2,200.00	
EFT6658	16/07/2021	Gary David Curtis			-\$ 2,301.50

Chq/EFT	Date	Name	Description	Invoice	Payment
				Amount	Amount
	30/06/2021		Councillor allowances Meeting allowance, IT allowance	\$ 2,301.50	
EFT6659	16/07/2021	Graeme Parsons			-\$ 2,555.50
	30/06/2021		Councillor allowances	\$ 2,555.50	,,,,,,,,,,,,,,,,,,,,,,,,,,,,,,,,,,,,,,,
			Deputy President's allowance,		
TTCCCO	46/07/2024		Meeting allowance, IT allowance		÷ 100 11
EFT6660	16/07/2021 30/06/2021	Great Southern Fue	Fuel card purchases	\$ 406.41	-\$ 406.41
	50/00/2021		0.WD, WD.001	Ş 400.41	
EFT6661	16/07/2021	Have a Go News			-\$ 384.12
	09/07/2021		Advertising - Central Wheatbelt	\$ 384.12	
			Caravan Park		
EFT6662	16/07/2021	Hotham Mechanica			-\$ 720.00
	23/04/2021		Tyres - WD.6 Tyres & fitting Dispessel	\$ 720.00	
EFT6663	16/07/2021	IT Vision	Tyres & fitting, Disposal		-\$26,522.24
LF10003	22/06/2021		SynergySoft Licences - 2021/22	\$26,522.24	-320,322.24
	22,00,2021		Administration, CRC	<i>720,322.2</i> 4	
EFT6664	16/07/2021	lan Bruce Turton			-\$ 5,281.10
	30/06/2021		Councillor allowances	\$ 5,281.10	
			President's allowance, Meeting		
	/ /		allowance, IT allowance		
EFT6665	16/07/2021	Judith rice	Councillor elleuren ees	¢ 2 201 F0	-\$ 2,301.50
50/00/202	30/06/2021		Councillor allowances Meeting allowance, IT allowance	\$ 2,301.50	
EFT6666	16/07/2021	Linkwest			-\$ 330.00
	26/05/2021		Membership - 2021/22	\$ 330.00	
			CRC		
EFT6667	16/07/2021	Local Government I	Professionals Australia WA		-\$ 770.00
	01/06/2021		Workshop - Grant Funding & Business	\$ 770.00	
			Case Lisa Boddy		
EFT6668	16/07/2021	Lord Mayor's Distre	,		-\$ 100.00
	30/06/2021		Donation	\$ 100.00	+
EFT6669	16/07/2021	Max Watts			-\$ 1,776.50
	30/06/2021		Councillor allowances	\$ 1,776.50	
			Meeting allowance		
EFT6670	16/07/2021	Mechanical & Diese			-\$ 4,398.90
	28/06/2021		Service - WD.458 Labour, Parts, Auto Electrical labour,	\$ 4,398.90	
			Consumables		
EFT6671	16/07/2021	Modular WA			-\$58,300.00
	12/07/2021		Progress Payment - Cabin 1	\$29,150.00	
			Completion of wall & roof framing		
	13/07/2021		Progress Payment - Cabin 2	\$29,150.00	
	16/07/2024	Officerenter	Completion of wall & roof framing		é cer or
EFT6672	16/07/2021 29/06/2021	Officeworks	CRC Program - Senior's Be Connected	\$ 655.95	-\$ 655.95
	29/00/2021		Ipad covers, Laptop covers, Freight, WIFI dongle	כע.כני ק	
EFT6673	16/07/2021	P & M Treasure Far	5		-\$ 2,301.50
	30/06/2021		Councillor allowances Meeting allowance, IT allowance	\$ 2,301.50	
EFT6674	16/07/2021	Perfect Computer S	solutions		-\$ 170.00

Chq/EFT	Date	Date Name	Description	Invoice	Payment
				Amount	Amount
	29/06/2021		Monthly IT maintenance Labour, Monthly fee	\$ 170.00	
EFT6675	16/07/2021	Pingelly Times			-\$ 60.00
	31/12/2020		Advertising	\$ 60.00	1
			Plant Operator/General Hand		
EFT6676	16/07/2021	Redfish Technologies	i		-\$ 1,760.00
	01/07/2021		Service agreement - 2021/22 CCTV	\$ 1,760.00	
EFT6677	16/07/2021	Rhonie's Wandering	Mop & Bucket		-\$ 2,710.40
	01/07/2021		Cleaning contract Cleaning contract, Public conveniences - Watts St, Caravan Park, Administration Office, CRC, Depot, Public conveniences - Codjatotine, Public conveniences - Pumphreys	\$ 2,710.40	
EET6679	16/07/2021	Shoridan's for Badgo	Bridge, Community Centre, Travel		-\$ 70.29
EFT6678	16/07/2021 01/07/2021	Sheridan's for Badge	s Name badge	\$ 70.29	-> 70.29
	01/07/2021		Joanne Kerrison, Postage	Υ 10.23	
EFT6679	16/07/2021	Payroll deductions			-\$ 390.00
	07/07/2021		Payroll deductions	\$ 390.00	
EFT6680	16/07/2021	Payroll deductions			-\$ 55.00
	07/07/2021		Payroll deductions	\$ 55.00	
EFT6681	16/07/2021	The Raw Food Girl			-\$ 1,200.00
	28/06/2021		CRC Program - NAIDOC Week Gut health workshop, Desserts	\$ 1,200.00	
EFT6682	16/07/2021	Thinkproject Deutsch	nland GmbH		-\$ 9,881.29
	30/06/2021		Training - RAMM Maureen Mertyn, Brad Hunt	\$ 2,750.00	
	01/07/2021		Support & Maint - 2021/22 <i>RAMM</i>	\$ 7,131.29	
EFT6683	16/07/2021	Toll Transport			-\$ 12.71
	12/01/2020		Freight	\$ 12.71	
EFT6684	16/07/2021	Traffic Force			-\$ 374.00
	25/04/2021		TMP & site inspection <i>Labour</i>	\$ 374.00	
EFT6685	16/07/2021	Volt Air			-\$ 4,187.43
	24/06/2021		Fire equipment inspection Admin building, CRC, Depot, Fire building, Community Centre, Fuel Facility, Caravan Park, Watts St toilet, 13 Dunmall Dr, 5 Dunmall Dr, 19 Humes Wy, 14 Down St, 1 Dowsett St	\$ 3,142.43	
	26/06/2021		Modifications - CRC Doors Labour, Materials	\$ 1,045.00	
EFT6686	16/07/2021	WA Fuel Supplies		4	-\$ 7,276.46
	17/06/2021		Fuels - Fuel Facility Diesel	\$ 4,463.76	
	17/06/2021		Fuels - Depot <i>Diesel</i>	\$ 2,812.70	
EFT6687	16/07/2021	Wandering Smash Re			-\$ 281.42
	28/06/2021		Supply & fit sticker - Shire logo WD.011	\$ 281.42	
EFT6688	26/07/2021	Allwest Plant Hire			-\$ 3,630.00
	30/06/2021		Dry hire - Multi tyred roller 01/06/2021 - 30/06/2021	\$ 3,630.00	
EFT6689	26/07/2021	Armadale Mower Wo	orld & Service Co		-\$ 499.00

Chq/EFT	Date	Name	Description	Invoice Amount	Payment Amount
	28/06/2021		Equipment - Depot Wet/dry vacuum	\$ 499.00	Amount
EFT6690	26/07/2021	Australian Taxation (· •		-\$ 9,118.00
2110050	30/06/2021		BAS - Jun 21	\$ 9,118.00	<i> </i>
			GST on Sales, Group Tax Clearing, Quarterly FBT Instalment, GST on Purchases, Fuel Credits, Rounding	<i>+</i> -)	
EFT6691	26/07/2021	Avon Waste	raichases, raci cicaits, nounaing		-\$ 4,528.51
	30/06/2021		General waste services Domestic & commercial general waste services, Fuel facility bin, North Bannister bins, Commercial recycling bins, General waste to landfill gate fee, Recycling Services, Recycle processing fee, Transfer Station general waste bins, General waste to landfill gate fee, Transfer Station recycle bins, Recycle processing fee	\$ 4,528.51	
EFT6692	26/07/2021	Child Support Agency			-\$ 176.16
	21/07/2021	Sum Cabbolt UPclic	Payroll deductions	\$ 176.16	- 1/0/10
EFT6693	26/07/2021	City of Kalamunda		· · · · · · · · · · · · · · · · · · ·	-\$ 489.60
	30/06/2021	•	Building services	\$ 489.60	•
			Labour		
EFT6694	26/07/2021	Civic Legal			-\$ 1,100.00
	30/06/2021		Prepare Policy - Conflicts of Interest Labour	\$ 1,100.00	
EFT6695	26/07/2021	Corsign WA			-\$ 99.00
	15/06/2021		Various signs CRC - No parking sign, Roads - Speed sign, Cemetery - Sign	\$ 99.00	
EFT6696	26/07/2021	Dunnings Fuel			-\$26,888.08
	12/07/2021		Fuels - Fuel Facility ULP, Diesel	\$26,888.08	
EFT6697	26/07/2021	IT Vision			-\$ 2,722.50
	30/06/2021		Rates Processing Service Jun 21	\$ 2,722.50	
EFT6698	26/07/2021	Kee Surfacing			-\$43,736.00
	28/06/2021		Reseal repairs Narrogin Wandering Rd, Wandering Pingelly Rd	\$43,736.00	
EFT6699	26/07/2021	Landgate			-\$ 40.60
	28/06/2021		Mining tenements Minimum charge	\$ 40.60	
EFT6700	26/07/2021	Moore Australia			-\$10,120.00
	29/06/2021		Financial Reporting May 2021	\$ 2,420.00	
	30/06/2021		Audit Regulation 17 Review Labour	\$ 7,700.00	
EFT6701	26/07/2021	Nicholls Bus & Coach	Service		-\$ 790.00
	12/07/2021		CRC Program - Seniors Week Bus hire	\$ 790.00	
EFT6702	26/07/2021	Perfect Computer So	lutions		-\$ 650.00
	15/07/2021		USB Drive	\$ 175.00	
	22/07/2021		Monthly IT maintenance Labour	\$ 475.00	
EFT6703	26/07/2021	Quickfit Windscreens	s & Narrogin Glass		-\$12,650.00
	29/06/2021		Supply & fit automatic doors - CRC Labour	\$12,650.00	

Shire of Wandering		Ordina	ry Meeting of Council Agenda		19 A	ugust 202'
Chq/EFT	Date	Name	Description	Invoice Amount		ayment nount
EFT6704	26/07/2021	Shire of Narrogin			-\$	592.50
	30/06/2021		Senior Health Officer Labour, Travel	\$ 592.50		
EFT6705	26/07/2021	Payroll deductions			-\$	390.00
	21/07/2021		Payroll deductions	\$ 390.00		
EFT6706	26/07/2021	Payroll deductions			-\$	55.00
	21/07/2021		Payroll deductions	\$ 55.00		
EFT6707	26/07/2021	Startrack Express			-\$	126.74
	14/07/2021		Freight	\$ 126.74		
			Woodlands			
EFT6708	26/07/2021	The Workwear Grou	ıp		-\$	115.20
	07/06/2021		Uniforms	\$ 115.20		
			Belinda Knight			
EFT6709	26/07/2021	WA Contract Range	r Services		-\$	374.00
	13/07/2021		Contract Ranger Service Labour	\$ 374.00		
EFT6710	26/07/2021	Wandering Smash R	epairs		-\$	674.69
	16/07/2021		Parts - WD.458 Battery, Terminal	\$ 674.69		
EFT6711	26/07/2021	Woodlands Distribu			÷	89.10
CF10/11	26/07/2021	woodiands Distribu		\$ 89.10	->	89.10
	12/07/2021		Supplies - Parks & Gardens Dog waste bags	\$ 89.10		
DD3703.2	06/07/2021	Pivotel			-\$	60.00
	15/06/2021		Satellite Sleeves	\$ 60.00		
			Bushfire radios			
DD3707.1	27/07/2021	Water Corporation				1,273.69
	29/06/2021		Standpipe	\$ 1,273.6	9	
DD2700 4	07/07/2024	A	Water use		~	4 0 6 4 20
DD3709.1	07/07/2021	Aware Super	De mell de du chiere e	¢ 2.000 4		4,861.39
	07/07/2021		Payroll deductions	\$ 3,808.4		
DD2700.2	07/07/2021		Payroll deductions	\$ 1,052.94		200.07
DD3709.2	07/07/2021	ANZ OnePath Maste		¢ 00.00	->	399.97
	07/07/2021		Payroll deductions	\$ 99.99		
DD3709.3	07/07/2021 07/07/2021	Colonial First State	Payroll deductions	\$ 299.98	¢	481.52
003103.3	07/07/2021	colonial riist state	Payroll deductions	\$ 120.38	-3	401.32
	07/07/2021		Payroll deductions	\$ 120.38		
DD3709.4	07/07/2021 07/07/2021	Australian Super		ş 501.14	_¢	578.08
553703.4	07/07/2021	Australian Super	Payroll deductions	\$ 144.52		570.00
	07/07/2021		Payroll deductions	\$ 144.32		
DD3709.5	07/07/2021	MobiSuper		÷	\$_	473.52
203103.3	07/07/2021	monouper	Payroll deductions	\$ 118.38	- ,	+7 3.JL
	07/07/2021		Payroll deductions	\$ 355.14		
DD3709.6	07/07/2021	IOOF Portfolios Serv	rice Personal Superannuation	۶ JJJ.14	\$_	140.57
223703.0	07/07/2021		Payroll deductions	\$ 35.14	-,-	1-0.37
	0770772021		•	\$ 35.14		
	07/07/2021		Pavroli dedilctions			
DD3709.7	07/07/2021 07/07/2021	SuperWrap Persona	Payroll deductions	Ş 105.45	-¢	116.42

Page 46

hire of Wan	uering	Ordina	19 August		
Chq/EFT	Date	Name	Description	Invoice Amount	Payment Amount
	18/06/2021		Phone charges Admin office, Harvest ban, Admin office, Fuel facility, CRC, Admin office, Admin office, CRC, CRC, Admin office,	\$ 1,239.88	
			Consulting room, Admin iPad, Caravan Park, Supervisor, Remote Internet, Fuel Facility, Fuel Facility, Fuel Facility, CRC Internet Connection, Office		
			Internet Connection, Phone plan, Rounding		
DD3715.2	02/07/2021	Water Corporation			-\$ 50.58
	02/07/2021		Caravan Park <i>Water Use</i>	\$ 50.58	
DD3715.3	03/07/2021	Water Corporation			-\$ 215.62
	02/07/2021		Depot Water use	\$ 215.62	
DD3715.4	04/07/2021	Water Corporation			-\$ 15.97
	02/07/2021		Administration building <i>Water use</i>	\$ 15.97	
DD3715.5	05/07/2021	Water Corporation			-\$ 423.26
	02/07/2021		CRC & Public Conveniences Water use	\$ 423.26	
DD3715.6	07/07/2021	Water Corporation			-\$ 21.30
	02/07/2021		Community Centre <i>Water use</i>	\$ 21.30	
DD3715.7	08/07/2021	Water Corporation			-\$ 69.44
	02/07/2021		14 Down St Water use, Service charge	\$ 69.44	
DD3715.8	06/07/2021	Water Corporation			-\$ 99.24
	02/07/2021		1 Dowsett St Water use, Service charge	\$ 99.24	
DD3715.9	09/07/2021	Water Corporation			-\$ 191.54
	02/07/2021		13 Dunmall Dr Water use, Service charge	\$ 191.54	
DD3716.1	15/07/2021	ClickSuper			-\$ 3.74
	30/06/2021		Transaction fee Jun 2021	\$ 3.74	
DD3716.2	01/07/2021	First Data Merchant			-\$ 73.63
	30/06/2021		Merchant Fee Fuel facility	\$ 73.63	
DD3716.3	01/07/2021	HICAPS			-\$ 25.00
	30/06/2021		Terminal rental fee Consulting Room	\$ 25.00	
DD3716.4	01/07/2021	St.George Bank			-\$ 27.50
	30/06/2021		Merchant Fees Fuel facility	\$ 27.50	
DD3721.1	21/07/2021	Aware Super			-\$ 4,771.93
	21/07/2021		Payroll deductions	\$ 3,722.59	
C 10720	21/07/2021	ANIZ One Dath Marta	Payroll deductions	\$ 1,049.34	6 240 20
DD3721.2	21/07/2021 21/07/2021	ANZ OnePath Maste	Payroll deductions	\$ 87.32	-\$ 349.28
	21/07/2021		Payroll deductions Payroll deductions	\$ 87.32	
DD3721.3	21/07/2021 21/07/2021	Colonial First State		Υ 201.30	-\$ 481.52
	21/07/2021		Payroll deductions	\$ 120.38	,
	21/07/2021		Payroll deductions	\$ 361.14	
DD3721.4	21/07/2021	Australian Super			-\$ 578.08

Shire of Wandering		Ordina	ry Meeting of Council Agenda		19 August 2021
Chq/EFT	Date	Name	Description	Invoice Amount	Payment Amount
	21/07/2021		Payroll deductions	\$ 433.56	
DD3721.5	21/07/2021	MobiSuper			-\$ 473.52
	21/07/2021		Payroll deductions	\$ 118.38	
	21/07/2021		Payroll deductions	\$ 355.14	
DD3721.6	21/07/2021	IOOF Portfolios Serv	ice Personal Superannuation		-\$ 229.99
	21/07/2021		Payroll deductions	\$ 57.50	
	21/07/2021		Payroll deductions	\$ 172.49	
DD3721.7	21/07/2021	SuperWrap Persona	l Super Plan		-\$ 97.14
	21/07/2021		Payroll deductions	\$ 97.14	
DD3731.3	26/07/2021	Bankwest			-\$ 1,729.34
	15/07/2021		Credit card purchases Council meetings groceries, Fuel - O.WD, Seniors Week - WA Museum, Adobe Licences, Adobe Licences, Donation - Country Week, Bank charges, Admin Uniforms	\$ 1,729.34	
DD3731.4	07/07/2021	Telstra			-\$ 1,222.38
	23/06/2021		Phone charges Admin office, Harvest ban, Fuel facility, CRC, Consulting room, Admin iPad, Caravan Park, Supervisor, Remote Internet, Fuel Facility, CRC Internet Connection, Office Internet Connection, Phone plan, Rounding	\$ 1,222.38	
DD3731.5	23/07/2021	Synergy			-\$ 30.21
	02/07/2021		Street lighting Usage	\$ 30.21	
DD3715.10	11/07/2021	Water Corporation			-\$ 407.82
	02/07/2021		19 Humes Wy Water use, Service charge	\$ 407.82	
DD3715.11	10/07/2021	Water Corporation			-\$ 71.27
	02/07/2021		5 Dunmall Dr Water use, Service charge	\$ 71.27	
				Total	- \$298,347.64

16.2.MONTHLY FINANCIAL REPORTS – FOR THE PERIOD - 01/07/2021 – 31/07/2021

Proponent	Internal Report
Author of Report	Belinda Knight, CEO
Date of Meeting	19/08/2021
Disclosure of any Interest	Nil
File Reference	14.145.14512
Attachments	Monthly Financial Reports

BRIEF SUMMARY

Consideration of the Monthly Financial Reports for the period ending 31/07/2021.

BACKGROUND

The following financial reports to 31/07/2021 have been prepared and checked by Moore Australia, and are included for your information:

- Monthly Summary Information
- Statement of Financial Activity by Program
- Statement of Financial Activity by Nature or Type
- Note 1 Net Current Assets
- Note 2 Cash and Investments
- Note 3 Receivables Debtors Report
- Note 4 Payables Creditors Report
- Note 5 Rating Revenue
- Note 6 Disposal of Assets
- Note 7 Capital Acquisitions
- Note 8 Borrowings
- Note 9 Reserves
- Note 10 Grants and Contributions
- Note 11 Trust Fund
- Note 12 Explanation of Material Variances

STATUTORY/LEGAL IMPLICATIONS

Local Government Act 1995

Section 6.4 Financial report

- (1) A local government is to prepare an annual financial report for the preceding financial year and such other financial reports as are prescribed.
- (2) The financial report is to -
 - (a) be prepared and presented in the manner and form prescribed; and (b) contain the prescribed information.
- (3) By 30 September following each financial year or such extended time as the Minister allows, a local government is to submit to its auditor
 - (a) the accounts of the local government, balanced up to the last day of the preceding financial year; and
 - (b) the annual financial report of the local government for the preceding financial year.

Local Government (Financial Management) Regulations 1996

Regulation 34 Financial activity statement required each month (Act s. 6.4)

(1A) In this regulation — **committed assets** means revenue unspent but set aside under the annual budget for a specific purpose.

(1) A local government is to prepare each month a statement of financial activity reporting on the revenue and expenditure, as set out in the annual budget under regulation 22(1)(d), for that month in the following detail —

- (a) annual budget estimates, taking into account any expenditure incurred for an additional purpose under section 6.8(1)(b) or (c); and
- (b) budget estimates to the end of the month to which the statement relates; and
- (C) actual amounts of expenditure, revenue and income to the end of the month to which the statement relates; and
- (d) material variances between the comparable amounts referred to in paragraphs (b) and (c); and
- (e) the net current assets at the end of the month to which the statement relates.
- (2) Each statement of financial activity is to be accompanied by documents containing
 - (a) an explanation of the composition of the net current assets of the month to which the statement relates, less committed assets and restricted assets; and
 - (b) an explanation of each of the material variances referred to in subregulation (1)(d); and
 - (c) such other supporting information as is considered relevant by the local government.
- (3) The information in a statement of financial activity may be shown
 - (a) according to nature and type classification; or
 - (b) by program; or
 - (C) by business unit.
- (4) A statement of financial activity, and the accompanying documents referred to in subregulation (2), are to be
 - (a) presented at an ordinary meeting of the council within 2 months after the end of the month to which the statement relates; and
 - (b) recorded in the minutes of the meeting at which it is presented.
- (5) Each financial year, a local government is to adopt a percentage or value, calculated in accordance with the AAS, to be used in statements of financial activity for reporting material variances.

POLICY IMPLICATIONS

As contained in the attached Monthly Financial Reports

FINANCIAL IMPLICATIONS

As contained in the attached Monthly Financial Reports

STRATEGIC IMPLICATIONS

Provide Strong Leadership

Our Goals	Our Strategies
We plan for the future and are strategically focused	Ensure accountable, ethical and best practice governance Develop and maintain our Strategic Plan, Corporate Business Plan, Asset Management Plan, Workforce Plan and Long-Term Financial Plan Service Level Plans detail operational roles, responsibilities and resources Engage with local, regional, state and federal stakeholders to grow mutually beneficial relationships

CONSULTATION/COMMUNICATION

Nil

COMMENT

Any items noted in the Management Information Report will be addressed prior to the August 2021 Monthly Financial Report.

VOTING REQUIREMENTS

Simple Majority

OFFICER'S RECOMMENDATION – ITEM16.2 - MONTHLY FINANCIAL REPORTS

That Council in accordance with Regulation 34 of the Local Government (Financial Management) Regulations 1996 receives the Statements of Financial activity for the period ended 31/07/2021.

Disclaimer: The 31/07/2021 report has been prepared prior to the finalisation of the July financial transactions and as such may not be a true reflection of the financial position of the Shire at this time.

AUTHOR'S SIGNATURE:



Moore Australia

Level 15, Exchange Tower, 2 The Esplanade, Perth, WA 6000 PO Box 5785, St Georges Terrace, WA 6831

T +61 8 9225 5355 F +61 8 9225 6181 www.moore-australia.com.au

11 August 2021

Ms Belinda Knight Chief Executive Officer Shire of Wandering 22 Watts Street WANDERING WA 6308

Dear Belinda,

COMPILATION REPORT TO THE SHIRE OF WANDERING

We have compiled the accompanying Local Government special purpose financial statements of the Shire of Wandering, which comprise the Statement of Financial Activity (by Statutory Reporting Program), a summary of significant accounting policies and other explanatory notes for the period ending 31 July 2021. The financial statements have been compiled to meet compliance with the *Local Government Act 1995* and associated Regulations.

THE RESPONSIBILITY OF THE SHIRE OF WANDERING

The Shire of Wandering are solely responsible for the information contained in the special purpose financial statements and are responsible for the maintenance of an appropriate accounting system in accordance with the relevant legislation.

OUR RESPONSIBILITY

On the basis of information provided by the Shire of Wandering we have compiled the accompanying special purpose financial statements in accordance with the requirements of the *Local Government Act 1995*, associated Regulations and APES 315 *Compilation of Financial Information*.

Our procedures use accounting expertise to collect, classify and summarise the financial information, which the Shire of Wandering provided, in compiling the financial statements. Our procedures do not include verification or validation procedures. No audit or review has been performed and accordingly no assurance is expressed.

The Local Government special purpose financial statements were compiled exclusively for the benefit of the Shire of Wandering. We do not accept responsibility to any other person for the contents of the special purpose financial statements.

Russell Barnes Director Moore Australia (WA) Pty Ltd



Moore Australia

Level 15, Exchange Tower, 2 The Esplanade, Perth, WA 6000 PO Box 5785, St Georges Terrace, WA 6831

T +61 8 9225 5355 F +61 8 9225 6181 www.moore-australia.com.au

11 August 2021

Ms Belinda Knight Chief Executive Officer Shire of Wandering 22 Watts Street WANDERING WA 6308

Dear Belinda,

ACCOUNTING SERVICE INFORMATION REPORT FOR THE PERIOD ENDED 31 JULY 2021

We advise that we have completed the compilation of your Statutory Monthly Statement of Financial Activity (by Statutory Reporting Program) for the month ended 31 July 2021 and enclose our Compilation Report and Statements.

We are required under APES 315 *Compilation of Financial Information* to report certain matters in our compilation report. Other matters which arise during the course of our compilation that we wish to bring to your attention are raised in this report.

It should be appreciated that our procedures are designed primarily to enable us to compile the monthly financial statements and therefore may not bring to light all weaknesses in systems and procedures, or all financial matters of interest to management and Council, which may exist. However, we aim to use our knowledge of the Shire's financial operations gained during our work to make comments and suggestions, which, we hope, will be useful to you.

Please note in order to meet legislative requirements, details and explanations of the material variances between the year to date actuals and year to date budget need to be completed by Shire staff, as required by *Local Government (Financial Management) Regulation* 34(1) (d).

COMMENTS/SUGGESTIONS

Attached is a list of comments/suggestions derived from compiling the statement of financial activity and other end of month review services.

MATTERS FOR MANAGEMENT ATTENTION:

Please complete the Statutory Monthly Financial Statements by completing Note 14 – Major Variations by providing a comment for each item where the Council's YTD Budget and YTD Actual are over the variance threshold. These items are indicated with a \checkmark or \diamondsuit .

We noted no other matters we wish to draw to management's attention.

Should you wish to discuss any matter relating to our service or any other matter, please do not hesitate to contact us.

Yours sincerely

Russell Barnes Director Moore Australia (WA) Pty Ltd

Ordinary Meeting of Council Agenda Shire of Wandering Management Information Report

Торіс	Item	First Identified	Explanation	Action Required	Priority
Allocation	Allocation of proceeds from sale of gravel	July 2021	Sale of gravel allocated to account R091950 which is proceeds on sale of assets	Please examine and re-allocate this income to the correct account and ie code. The monthly financial statements have been amended to reflect this change.	High
Operating expenditure	Depreciation	July 2021	Depreciation for the month of July has not been processed.	When the 2020/21 Annual Financial Statements have been finalised depreciation will be processed.	Low
Funding Surplus		July 2021	At the time of preparing the attached Statement of Financial Activity, the Annual Financial Report for 30 June 2021 has not been finalised, therefore the closing surplus may change from the current \$1,198,749 due to year end and audit adjustments	None required.	Low

Approval: Russell Barnes, Director

Page 1

SHIRE OF WANDERING

MONTHLY FINANCIAL REPORT (Containing the Statement of Financial Activity) For the period ending 31 July 2021

LOCAL GOVERNMENT ACT 1995 LOCAL GOVERNMENT (FINANCIAL MANAGEMENT) REGULATIONS 1996

TABLE OF CONTENTS

Statement	of Financial Activity by Program	5
Statement	of Financial Activity by Nature or Type	7
Basis of Pre	eparation	8
Note 1	Statement of Financial Activity Information	9
Note 2	Cash and Financial Assets	10
Note 3	Receivables	11
Note 4	Other Current Assets	12
Note 5	Payables	13
Note 6	Rate Revenue	14
Note 7	Disposal of Assets	15
Note 8	Capital Acquisitions	16
Note 9	Borrowings	18
Note 10	Cash Reserves	19
Note 11	Other Current Liabilities	20
Note 12	Operating grants and contributions	21
Note 13	Non operating grants and contributions	22
Note 14	Explanation of Material Variances	23

MONTHLY FINANCIAL REPORT FOR THE PERIOD ENDED 31 JULY 2021

SUMMARY INFORMATION - GRAPHS



This information is to be read in conjunction with the accompanying Financial Statements and Notes.

MONTHLY FINANCIAL REPORT FOR THE PERIOD ENDED 31 JULY 2021

EXECUTIVE SUMMARY

Funding surplus / (deficit) Compo						
	Funding s	urplus / (deficit				
	Adopted Budget	YTD Budget (a)	YTD Actual (b)	Var. \$ (b)-(a)		
Opening	\$0.17 M	\$0.17 M	\$0.04 M	(\$0.14 M)		
Closing Refer to Statement of Financial Activity	\$0.00 M	\$1.44 M	\$1.20 M	(\$0.24 M)		
Cash and cash equiv	alents		Payables		Rece	eivables
\$0.70 M	% of total		\$0.29 M	% Outstanding		52 M % Collected
Unrestricted Cash \$0.17 M Restricted Cash \$0.53 M	24.7% 75.3%	Trade Payables 0 to 30 Days	\$0.21 M	96.3%		1.29 M 5.8% 0.23 M % Outstanding
	75.576	30 to 90 Days		2.7%	30 to 90 Days	0.4%
Defecte Nate 2. Cash and Einensial Associa		Over 90 Days		1%	Over 90 Days Refer to Note 3 - Receivables	2.6%
Refer to Note 2 - Cash and Financial Assets	,	Refer to Note 5 - Payabl	es		Refer to Note 3 - Receivables	
Key Operating Activities						
Amount attributable	-	ng activities				
YTD Adopted Budget Budget (a)	YTD Actual (b)	Var. \$ (b)-(a)				
\$0.39 M \$1.01 M	\$1.16 M	\$0.15 M				
Refer to Statement of Financial Activity						
YTD Actual \$1.25 M	UE % Variance	Operating G	rants and Co \$0.09 M	Notributions % Variance		Id Charges
YTD Budget \$1.21 M	3.7%	YTD Budget	\$0.10 M	(3.6%)		0.11 M (29.1%)
Refer to Note 6 - Rate Revenue		Refer to Note 12 - Opera	ating Grants and Cont	ributions	Refer to Statement of Financial	Activity
Key Investing Activities						
Amount attributable	to investi	ng activities				
YTD Adopted Budget Budget	YTD Actual	Var. \$				
(a) (\$0.62 M) \$0.03 M	(b) \$0.00 M	(b)-(a) (\$0.03 M)				
Refer to Statement of Financial Activity	30.00 W	(30.03 141)				
Proceeds on s	sale	Ass	set Acquisiti	on	Capita	al Grants
YTD Actual \$0.00 M	%	YTD Actual	\$0.11 M	% Spent	YTD Actual \$0	0.11 M % Received
Adopted Budget \$0.12 M	(100.0%)	Adopted Budget	\$1.70 M	(93.6%)	Adopted Budget \$0	0.96 M (88.6%)
Refer to Note 7 - Disposal of Assets		Refer to Note 8 - Capital	Acquisitions		Refer to Note 8 - Capital Acquisi	tions
Key Financing Activities						
Amount attributable	to financi	ng activities				
Adopted Budget Budget (a)	Actual (b)	Var. \$ (b)-(a)				
\$0.06 M \$0.23 M Refer to Statement of Financial Activity	\$0.00 M	(\$0.23 M)				

Reserves

Please refer to the compilation report

Principal

repayments

Interest expense

Principal due

Refer to Note 9 - Borrowings

Borrowings

KEY TERMS AND DESCRIPTIONS

FOR THE PERIOD ENDED 31 JULY 2021

STATUTORY REPORTING PROGRAMS

Shire operations as disclosed in these financial statements encompass the following service orientated activities/programs.

Shire operations as disclosed in these financial statem	ents encompass the following service orientated activities/programs.
PROGRAM NAME AND OBJECTIVES GOVERNANCE	ACTIVITIES
To provide a decision making process for the efficient allocation of scarce resources.	Members expenses and other costs of the Shire that relate to the tasks of assisting Councillors and the public on matters which do not concern specific
	Council services.
GENERAL PURPOSE FUNDING	
To collect revenue to allow for the provision of services.	Collection of Rates revenue, financial assistance grants for general purpose and interest revenue.
HEALTH	
To provide services for community and environmental health.	Health inspection and advisory services, analytical services, pest and weed control, and assistance to provide health initiatives.
EDUCATION AND WELFARE	
To support services relating to youth, elderly and the disadvantaged.	Support school activities, aged care initiatives and disability inclusion plan.
HOUSING	
Provision of shire housing and privately rented accommodation.	Management and maintenance for shire housing privately rented while not required by staff and provision of rental accommodation to the Housing Authority for teachers accommodation.
COMMUNITY AMENITIES	
To provide amenities required by the community.	Rubbish collection services and operation of waste transfer station. Maintenance of cemeteries and public conveniences. Administration of town planning activities.
RECREATION AND CULTURE	
To establish and maintain infrastructure and resources to meet the recreational and cultural needs of the community.	Maintenance of halls, playgrounds, recreation grounds and reserves. Operation of Library and maintenance of heritage and history inventory.
TRANSPORT	
To provide safe and effective transport services to the community.	Construction and maintenance of streets, roads, bridges, signage and footpaths. Cleaning and lighting of town streets. Depot maintenance.
ECONOMIC SERVICES	
To help promote Wandering and its economic wellbeing.	Tourism and area promotion including operation of caravan park. Implementation of building control and provision of a fuel facility, postal agency and Community Resource Centre.
OTHER PROPERTY AND SERVICES	
To monitor and control operating accounts.	Provisions of private work operations, plant repairs, operation costs and all administration costs.

STATEMENT OF FINANCIAL ACTIVITY FOR THE PERIOD ENDED 31 JULY 2021

STATUTORY REPORTING PROGRAMS

	Ref Note	Adopted Budget	YTD Budget (a)	YTD Actual (b)	Var. \$ (b)-(a)	Var. % (b)-(a)/(a)	Var.
		\$	\$	\$	\$	%	
Opening funding surplus / (deficit)	1(c)	173,709	173,709	37,540	(136,169)	(78.39%)	•
Revenue from operating activities							
Governance		3,500	291	0	(291)	(100.00%)	
General purpose funding - general rates	6	1,204,854	1,204,854	1,252,484	47,630	3.95%	
General purpose funding - other		604,690	4,856	429	(4,427)	(91.17%)	
Law, order and public safety		44,290	10,613	4,703	(5,910)	(55.69%)	•
Health		3,500	291	1,417	1,126	386.94%	
Housing		46,800	3,899	3,843	(56)	(1.44%)	
Community amenities Recreation and culture		51,680 1,820	36,021 150	39,678 780	3,657 630	10.15% 420.00%	
Transport		72,200	57,041	61,230	4,189	7.34%	
Economic services		723,720	97,085	59,282	(37,803)	(38.94%)	•
Other property and services		45,750	4,478	1,524	(2,954)	(65.97%)	
		2,802,804	1,419,579	1,425,370	5,791	(00.0770)	
Expenditure from operating activities							
Governance		(192,390)	(31,342)	(15,515)	15,827	50.50%	
General purpose funding		(86,000)	(7,165)	(8,272)	(1,107)	(15.45%)	
Law, order and public safety		(137,340)	(17,696)	(7,291)	10,405	58.80%	
Health		(11,030)	(1,060)	(1,285)	(225)	(21.23%)	
Education and welfare		(1,340)	(109)	(78)	31	28.44%	
Housing		(28,940)	(5,464)	(5,774)	(310)	(5.67%)	
Community amenities		(226,650)	(19,673)	(11,900)	7,773	39.51%	
Recreation and culture		(228,460)	(22,674)	(14,598)	8,076		
						35.62%	
Transport		(1,709,930)	(229,743)	(90,258)	139,485	60.71%	
Economic services		(835,005)	(72,384)	(63,336)	9,048	12.50%	•
Other property and services		(45,790)	(95,685)	(45,854)	49,831	52.08%	
		(3,502,875)	(502,995)	(264,161)	238,834		
Non-cash amounts excluded from operating activities	1(a)	1,094,380	93,587	0	(93,587)	(100.00%)	▼
Amount attributable to operating activities		394,309	1,010,171	1,161,209	151,038		
Investing Activities							
Proceeds from non-operating grants, subsidies and contributions	13	957,245	37,253	109,403	72,150	193.68%	
Proceeds from disposal of assets	7	124,000	0	0	0	0.00%	
Payments for property, plant and equipment and infrastructure	8	(1,704,660)	(11,078)	(109,403)	(98,325)	(887.57%)	•
Amount attributable to investing activities		(623,415)	26,175	0	(26,175)		
Financing Activities							
Proceeds from new debentures	9	200,000	200,000	0	(200,000)	(100.00%)	▼
Transfer from reserves	10	48,050	48,050	0	(48,050)	(100.00%)	•
Repayment of debentures	9	(18,665)	(18,665)	0	18,665	100.00%	
Transfer to reserves	10	(173,988)	0	0	0	0.00%	
Amount attributable to financing activities		55,397	229,385	0	(229,385)		
Closing funding surplus / (deficit)	1(c)	0	1,439,440	1,198,749			

KEY INFORMATION

Indicates a variance between Year to Date (YTD) Actual and YTD Actual data as per the adopted materiality threshold.

Refer to Note 14 for an explanation of the reasons for the variance.

The material variance adopted by Council for the 2021-22 year is \$5,000 or 5.00% whichever is the greater.

This statement is to be read in conjunction with the accompanying Financial Statements and notes.

KEY TERMS AND DESCRIPTIONS FOR THE PERIOD ENDED 31 JULY 2021

REVENUE

RATES

All rates levied under the *Local Government Act 1995*. Includes general, differential, specified area rates, minimum rates, interim rates, back rates, ex-gratia rates, less discounts and concessions offered. Exclude administration fees, interest on instalments, interest on arrears, service charges and sewerage rates.

OPERATING GRANTS, SUBSIDIES AND CONTRIBUTIONS

Refers to all amounts received as grants, subsidies and contributions that are not non-operating grants.

NON-OPERATING GRANTS, SUBSIDIES AND CONTRIBUTIONS

Amounts received specifically for the acquisition, construction of new or the upgrading of identifiable non financial assets paid to a local government, irrespective of whether these amounts are received as capital grants, subsidies, contributions or donations.

REVENUE FROM CONTRACTS WITH CUSTOMERS

Revenue from contracts with customers is recognised when the local government satisfies its performance obligations under the contract.

FEES AND CHARGES

Revenues (other than service charges) from the use of facilities and charges made for local government services, sewerage rates, rentals, hire charges, fee for service, photocopying charges, licences, sale of goods or information, fines, penalties and administration fees. Local governments may wish to disclose more detail such as rubbish collection fees, rental of property, fines and penalties, other fees and charges.

SERVICE CHARGES

Service charges imposed under Division 6 of Part 6 of the Local Government Act 1995. Regulation 54 of the Local Government (Financial Management) Regulations 1996 identifies these as television and radio broadcasting, underground electricity and neighbourhood surveillance services. Exclude rubbish removal charges. Interest and other items of a similar nature received from bank and investment accounts, interest on rate instalments, interest on rate arrears and interest on debtors.

INTEREST EARNINGS

Interest and other items of a similar nature received from bank and investment accounts, interest on rate instalments, interest on rate arrears and interest on debtors.

OTHER REVENUE / INCOME

Other revenue, which can not be classified under the above headings, includes dividends, discounts, rebates etc.

PROFIT ON ASSET DISPOSAL

Excess of assets received over the net book value for assets on their disposal.

NATURE OR TYPE DESCRIPTIONS

EXPENSES

EMPLOYEE COSTS

All costs associate with the employment of person such as salaries, wages, allowances, benefits such as vehicle and housing, superannuation, employment expenses, removal expenses, relocation expenses, worker's compensation insurance, training costs, conferences, safety expenses, medical examinations, fringe benefit tax, etc.

MATERIALS AND CONTRACTS

All expenditures on materials, supplies and contracts not classified under other headings. These include supply of goods and materials, legal expenses, consultancy, maintenance agreements, communication expenses, advertising expenses, membership, periodicals, publications, hire expenses, rental, leases, postage and freight etc. Local governments may wish to disclose more detail such as contract services, consultancy, information technology, rental or lease expenditures.

UTILITIES (GAS, ELECTRICITY, WATER, ETC.)

Expenditures made to the respective agencies for the provision of power, gas or water. Exclude expenditures incurred for the reinstatement of roadwork on behalf of these agencies.

INSURANCE

All insurance other than worker's compensation and health benefit insurance included as a cost of employment.

LOSS ON ASSET DISPOSAL

Shortfall between the value of assets received over the net book value for assets on their disposal.

DEPRECIATION ON NON-CURRENT ASSETS

Depreciation expense raised on all classes of assets.

INTEREST EXPENSES

Interest and other costs of finance paid, including costs of finance for loan debentures, overdraft accommodation and refinancing expenses.

OTHER EXPENDITURE

Statutory fees, taxes, allowance for impairment of assets, member's fees or State taxes. Donations and subsidies made to community groups.

STATEMENT OF FINANCIAL ACTIVITY FOR THE PERIOD ENDED 31 JULY 2021

BY NATURE OR TYPE

	Def		YTD	YTD	Var. \$	Var. % (b)-(a)/(a)	Ver
	Ref Note	Adopted Budget	Budget	Actual (b)	(b)-(a)	(b)-(a)/(a)	Var.
	Note	S S	(a) \$	(b) \$	\$	%	
Opening funding surplus / (deficit)	1(c)	173,709	173,709	37,540	(136,169)	(78.39%)	▼
Revenue from operating activities							
Rates	6	1,204,854	1,204,854	1,252,484	47,630	3.95%	
Rates other than general rates	6	3,200	3,200	0	(3,200)	(100.00%)	
Operating grants, subsidies and contributions	12	797,010	95,822	92,369	(3,453)	(3.60%)	
Fees and charges		734,530	111,664	79,146	(32,518)	(29.12%)	▼
Interest earnings		12,700	1,057	318	(739)	(69.91%)	
Other revenue		35,810	2,982	1,053	(1,929)	(64.69%)	
Profit on disposal of assets	7	14,700	0	0	0	0.00%	
		2,802,804	1,419,579	1,425,370	5,791		
Expenditure from operating activities							
Employee costs		(1,234,045)	(172,152)	(101,560)	70,592	41.01%	
Materials and contracts		(971,140)	(177,918)	(103,339)	74,579	41.92%	
Utility charges		(50,120)	(4,171)	(1,516)	2,655	63.65%	
Depreciation on non-current assets		(1,123,080)	(93,587)	0	93,587	100.00%	
Interest expenses		(2,970)	0	0	0	0.00%	
Insurance expenses		(84,120)	(41,634)	(57,028)	(15,394)	(36.97%)	▼
Other expenditure		(37,400)	(13,533)	(718)	12,815	94.69%	
		(3,502,875)	(502,995)	(264,161)	238,834		
Non-cash amounts excluded from operating activities	1(a)	1,094,380	93,587	0	(93,587)	(100.00%)	•
Amount attributable to operating activities		394,309	1,010,171	1,161,209	151,038		
Investing activities							
Proceeds from non-operating grants, subsidies and contributions	13	957,245	37,253	109,403	72,150	193.68%	
Proceeds from disposal of assets	7	124,000	0	0	0	0.00%	
Payments for property, plant and equipment	8	(1,704,660)	(11,078)	(109,403)	(98,325)	(887.57%)	•
Amount attributable to investing activities		(623,415)	26,175	0	(26,175)		
Financing Activities							
Proceeds from new debentures	9	200,000	200,000	0	(200,000)	(100.00%)	▼
Transfer from reserves	10	48,050	48,050	0	(48,050)	(100.00%)	▼
Repayment of debentures	9	(18,665)	(18,665)	0	18,665	100.00%	
Transfer to reserves	10	(173,988)	0	0	0	0.00%	
Amount attributable to financing activities		55,397	229,385	0	(229,385)		
Closing funding surplus / (deficit)	1(c)	0	1,439,440	1,198,749			

KEY INFORMATION

▲ ▼ Indicates a variance between Year to Date (YTD) Actual and YTD Actual data as per the adopted materiality threshold.

Refer to Note 14 for an explanation of the reasons for the variance.

This statement is to be read in conjunction with the accompanying Financial Statements and Notes.

MONTHLY FINANCIAL REPORT FOR THE PERIOD ENDED 31 JULY 2021

BASIS OF PREPARATION

BASIS OF PREPARATION

The financial report has been prepared in accordance with Australian Accounting Standards (as they apply to local governments and notfor-profit entities) and interpretations of the Australian Accounting Standards Board, and the *Local Government Act 1995* and accompanying regulations.

The *Local Government Act 1995* and accompanying Regulations take precedence over Australian Accounting Standards where they are inconsistent.

The Local Government (Financial Management) Regulations 1996 specify that vested land is a right-of-use asset to be measured at cost. All right-of-use assets (other than vested improvements) under zero cost concessionary leases are measured at zero cost rather than at fair value. The exception is vested improvements on concessionary land leases such as roads, buildings or other infrastructure which continue to be reported at fair value, as opposed to the vested land which is measured at zero cost. The measurement of vested improvements at fair value is a departure from AASB 16 which would have required the Shire to measure any vested improvements at zero cost.

Accounting policies which have been adopted in the preparation of this financial report have been consistently applied unless stated otherwise. Except for cash flow and rate setting information, the financial report has been prepared on the accrual basis and is based on historical costs, modified, where applicable, by the measurement at fair value of selected non-current assets, financial assets and liabilities.

THE LOCAL GOVERNMENT REPORTING ENTITY

All funds through which the Shire controls resources to carry on its functions have been included in the financial statements forming part of this financial report.

In the process of reporting on the local government as a single unit, all transactions and balances between those funds (for example, loans and transfers between funds) have been eliminated.

All monies held in the Trust Fund are excluded from the financial statements.

SIGNIFICANT ACCOUNTING POLICES

CRITICAL ACCOUNTING ESTIMATES

The preparation of a financial report in conformity with Australian Accounting Standards requires management to make judgements, estimates and assumptions that effect the application of policies and reported amounts of assets and liabilities, income and expenses.

The estimates and associated assumptions are based on historical experience and various other factors that are believed to be reasonable under the circumstances; the results of which form the basis of making the judgements about carrying values of assets and liabilities that are not readily apparent from other sources. Actual results may differ from these estimates.

GOODS AND SERVICES TAX

Revenues, expenses and assets are recognised net of the amount of GST, except where the amount of GST incurred is not recoverable from the Australian Taxation Office (ATO). Receivables and payables are stated inclusive of GST receivable or payable. The net amount of GST recoverable from, or payable to, the ATO is included with receivables or payables in the statement of financial position. Cash flows are presented on a gross basis. The GST components of cash flows arising from investing or financing activities which are recoverable from, or payable to, the ATO are presented as operating cash flows.

ROUNDING OFF FIGURES

All figures shown in this statement are rounded to the nearest dollar.

PREPARATION TIMING AND REVIEW

Date prepared: All known transactions up to 09 August 2021

NOTE 1

NOTES TO THE STATEMENT OF FINANCIAL ACTIVITY FOR THE PERIOD ENDED 31 JULY 2021

STATEMENT OF FINANCIAL ACTIVITY INFORMATION

(a) Non-cash items excluded from operating activities

The following non-cash revenue and expenditure has been excluded from operating activities within the Statement of Financial Activity in accordance with Financial Management Regulation 32.

			YTD Budget	YTD Actual
Non-cash items excluded from operating activities	Notes	Adopted Budget	(a)	(b)
		\$	\$	\$
Adjustments to operating activities				
Less: Profit on asset disposals	7	(14,700)	0	0
Less: Movement in liabilities associated with restricted cash		(14,000)	0	0
Add: Depreciation on assets		1,123,080	93,587	0
Total non-cash items excluded from operating activities		1,094,380	93,587	0
Adjustments to net current assets in the Statement of Financia	al Activity			
The following current assets and liabilities have been excluded		Last	This Time	Year
from the net current assets used in the Statement of Financial		Year	Last	to
Activity in accordance with Financial Management Regulation		Closing	Year	Date
32 to agree to the surplus/(deficit) after imposition of general rates	•	30 June 2021	31 July 2020	31 July 2021
Adjustments to net current assets				
Less: Reserves - restricted cash	10	(525,967)	(387,986)	(525,967)
Add: Provisions - employee	11	81,181	39,423	81,181
Total adjustments to net current assets		(444,786)	(348,563)	(444,786)
c) Net current assets used in the Statement of Financial Activity				
Current assets				
Cash and cash equivalents	2	841,093	1,264,071	698,323
Rates receivables	3	39,590	1,135,707	1,292,700
Receivables	3	29,305	248,016	225,029
Other current assets	4	74,270	79,099	66,517
Less: Current liabilities				
Payables	5	(203,312)	(125,170)	(287,455)
Liabilities under transfers to acquire or construct non-financial				
assets to be controlled by the entity	11	(217,439)	(678,016)	(270,398)
Provisions	11	(81,181)	(118,240)	(81,181)
Less: Total adjustments to net current assets	1(b)	(444,786)	(348,563)	(444,786)
Closing funding surplus / (deficit)		37,540	1,456,904	1,198,749

CURRENT AND NON-CURRENT CLASSIFICATION

In the determination of whether an asset or liability is current or non-current, consideration is given to the time when each asset or liability is expected to be settled. Unless otherwise stated assets or liabilities are classified as current if expected to be settled within the next 12 months, being the Council's operational cycle.

NOTES TO THE STATEMENT OF FINANCIAL ACTIVITY

FOR THE PERIOD ENDED 31 JULY 2021

OPERATING ACTIVITIES NOTE 2

CASH AND FINANCIAL ASSETS	CASH	AND	FINANCIAL	ASSETS
----------------------------------	------	-----	------------------	---------------

				Total		Interest	Maturity
Description	Classification	Unrestricted	Restricted	Cash	Institution	Rate	Date
		\$	\$	\$			
Cash on hand							
Municipal cash at bank	Cash and cash equivalents	171,256	0	171,256	Bankwest	Variable	n/a
Reserves bank fund	Cash and cash equivalents	0	525,967	525,967		Variable	n/a
Petty cash/ cash on hand	Cash and cash equivalents	1,100	0	1,100	n/a	n/a	n/a
Total		172,356	525,967	698,323			
Comprising							
Cash and cash equivalents		172,356	525,967	698,323			
		172,356	525,967	698,323			

KEY INFORMATION


Cash and cash equivalents include cash on hand, cash at bank, deposits available on demand with banks and other short term highly liquid investments

with original maturities of three months or less that are readily convertible to known amounts of cash and which are subject to an insignificant risk of changes in value and bank overdrafts. Bank overdrafts are reported as short term borrowings in current liabilities in the statement of net current assets.

The local government classifies financial assets at amortised cost if both of the following criteria are met:

- the asset is held within a business model whose objective is to collect the contractual cashflows, and
- the contractual terms give rise to cash flows that are solely payments of principal and interest.

Financial assets at amortised cost held with registered financial institutions are listed in this note other financial assets at amortised cost are provided in Note 4 - Other assets.

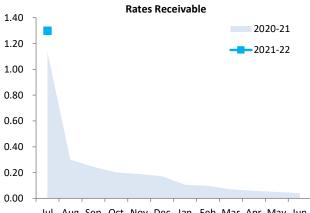


Millions

NOTES TO THE STATEMENT OF FINANCIAL ACTIVITY

FOR THE PERIOD ENDED 31 JULY 2021

Rates receivable	30 Jun 2021	31 Jul 2021
	\$	\$
Opening arrears previous years	23,174	39,590
Levied this year, rubbish, interest		
and legal and other fees	1,101,109	1,331,639
Less - collections to date	(1,084,693)	(79,155)
Equals current outstanding	39,590	1,292,700
Net rates collectable	39,590	1,292,700
% Collected	96.5%	5.8%



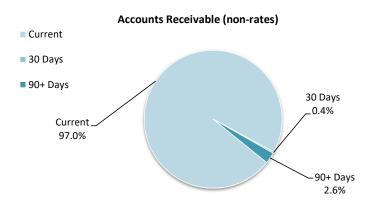
Jul Aug Sep Oct Nov Dec Jan Feb Mar Apr May Jun

Receivables - general	Credit	Current	30 Days	60 Days	90+ Days	Total
	\$	\$	\$	\$	\$	\$
Receivables - general	C) 185,432	687	0	5,047	191,166
Percentage		97%	0.4%	0%	2.6%	
Balance per trial balance						
Sundry receivable						191,166
GST receivable						28,454
Total receivables general outstanding	ng					225,029

Amounts shown above include GST (where applicable)

KEY INFORMATION

Trade and other receivables include amounts due from ratepayers for unpaid rates and service charges and other amounts due from third parties for goods sold and services performed in the ordinary course of business. Receivables expected to be collected within 12 months of the end of the reporting period are classified as current assets. All other receivables are classified as non-current assets. Collectability of trade and other receivables is reviewed on an ongoing basis. Debts that are known to be uncollectible are written off when identified. An allowance for impairment of receivables is raised when there is objective evidence that they will not be collectible.



OPERATING ACTIVITIES NOTE 3 RECEIVABLES

19 August 2021

NOTES TO THE STATEMENT OF FINANCIAL ACTIVITY

FOR THE PERIOD ENDED 31 JULY 2021

	Opening	Asset	Asset	Closing
	Balance	Increase	Reduction	Balance
Other current assets	1 July 2021			31 July 2021
	\$	\$	\$	\$
Inventory				
Fuel, oil and materials	74,270	29,355	(37,108)	66,517
Total other current assets	74,270	29,355	(37,108)	66,517
Amounts shown above include GST (where applicable)				

KEY INFORMATION

Inventory

Inventories are measured at the lower of cost and net realisable value.

Net realisable value is the estimated selling price in the ordinary course of business less the estimated costs of completion and the estimated costs necessary to make the sale.

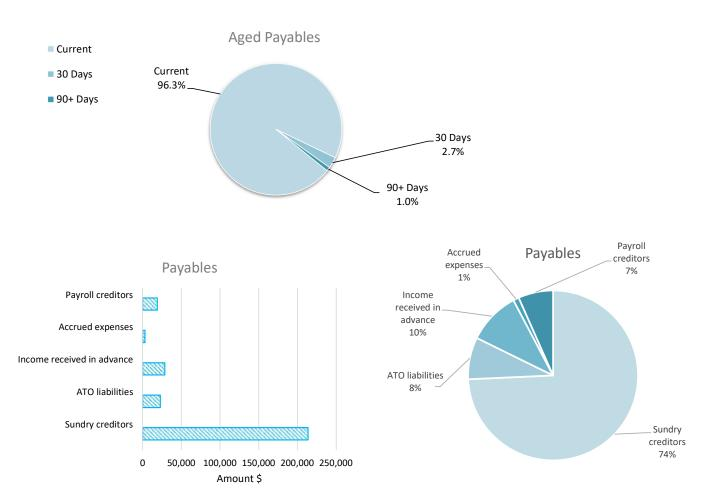
FOR THE PERIOD ENDED 31 JULY 2021

OPERATING ACTIVITIES NOTE 5 Payables

Payables - general	Credit		Current	30 Days	60 Days	90+ Days	Total
	\$		\$	\$	\$	\$	\$
Payables - general		0	171,277	4,857	0	1,742	177,876
Percentage			96.3%	2.7%	0%	1%	
Balance per trial balance							
Sundry creditors							213,511
ATO liabilities							23,028
Income received in advance							28,734
Accrued expenses							3,171
Payroll creditors							19,011
Total payables general outstanding							287,455
Amounts shown above include GST	(where applicable	e)					

KEY INFORMATION

Trade and other payables represent liabilities for goods and services provided to the Shire that are unpaid and arise when the Shire becomes obliged to make future payments in respect of the purchase of these goods and services. The amounts are unsecured, are recognised as a current liability and are normally paid within 30 days of recognition.



Shire of Wandering

NOTES TO THE STATEMENT OF FINANCIAL ACTIVITY

FOR THE PERIOD ENDED 31 JULY 2021

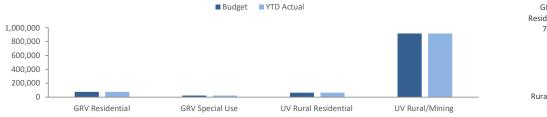
OPERATING ACTIVITIES

NOTE 6 RATE REVENUE

General rate revenue					Budg	et			ΥT	D Actual	
	Rate in	Number of	Rateable	Rate	Interim	Back	Total	Rate	Interim	Back	Total
	\$ (cents)	Properties	Value	Revenue	Rate	Rate	Revenue	Revenue	Rates	Rates	Revenue
RATE TYPE				\$	\$	\$	\$	\$	\$	\$	\$
Gross rental value											
GRV Residential	0.12531	53	595,192	74,583	0	0	74,583	74,584	0	0	74,584
GRV Special Use	0.14192	3	157,820	22,398	0	0	22,398	22,398	0	0	22,398
Unimproved value											
UV Rural Residential	0.01597	53	3,871,000	61,820	0	0	61,820	61,820	1,356	920	64,096
UV Rural/Mining	0.00669	140	137,339,000	918,798	0	0	918,798	918,798			918,798
Sub-Total		249	141,963,012	1,077,599	0	0	1,077,599	1,077,600	1,356	920	1,079,876
Minimum payment	Minimum \$										
Gross rental value											
GRV Residential	1,100	27	64,134	29,700	0	0	29,700	29,700	0	0	29,700
GRV Special Use	1,100	1	4,508	1,100	0	0	1,100	1,100	0	0	1,100
Unimproved value											
UV Rural Residential	1,100	51	3,051,500	56,100	0	0	56,100	56,100	0	0	56,100
UV Rural/Mining	1,100	81	8,662,483	89,100	0	0	89,100	89,100	0	0	89,100
Sub-total		160	11,782,625	176,000	0	0	176,000	176,000	0	0	176,000
Discount							(48,745)				(3,392)
Amount from general rates							1,204,854				1,252,484
Ex-gratia rates							3,200				0
Total general rates							1,208,054				1,252,484

KEY INFORMATION

Prepaid rates are, until the taxable event for the rates has occurred, refundable at the request of the ratepayer. Rates received in advance give rise to a financial liability. On 1 July 2020 the prepaid rates were recognised as a financial asset and a related amount was recognised as a financial liability and no income was recognised. When the taxable event occurs the financial liability is extinguished and income recognised for the prepaid rates that have not been refunded.

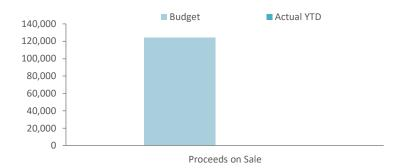




NOTES TO THE STATEMENT OF FINANCIAL ACTIVITY FOR THE PERIOD ENDED 31 JULY 2021

19 August 2021 OPERATING ACTIVITIES NOTE 7 DISPOSAL OF ASSETS

		Budget					YTD Actual			
		Net Book				Net Book				
Asset Ref.	Asset description	Value	Proceeds	Profit	(Loss)	Value	Proceeds	Profit	(Loss)	
		\$	\$	\$	\$	\$	\$	\$	\$	
	Plant and equipment									
	Transport									
	Isuzu Giga Prime Mover	60,000	60,000	0	0	0	0	0	0	
	QE Pajero Sports GLX	23,500	27,000	3,500	0	0	0	0	0	
	Holden Trail blazer	24,000	35,000	11,000	0	0	0	0	0	
	Hustler Mower	1,800	2,000	200	0	0	0	0	0	
		109,300	124,000	14,700	0	0	0	0	0	



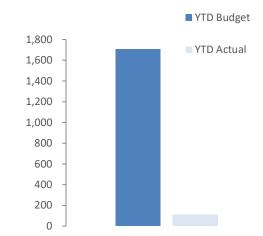
NOTES TO THE STATEMENT OF FINANCIAL ACTIVITY FOR THE PERIOD ENDED 31 JULY 2021

INVESTING ACTIVITIES NOTE 8 CAPITAL ACQUISITIONS

	Adopt	ted		
Capital acquisitions	Budget	YTD Budget	YTD Actual	YTD Actual Variance
	\$	\$	\$	\$
Land & Buildings	132,940	11,078	109,403	98,325
Furniture & Equipment	14,500	0	0	0
Plant & Equipment	312,650	0	0	0
Roads & Bridges	1,044,570	0	0	0
Land Held For Resale Non Current	200,000	0	0	0
Payments for Capital Acquisitions	1,704,660	11,078	109,403	98,325
Total Capital Acquisitions	1,704,660	11,078	109,403	98,325
Capital Acquisitions Funded By:				
	\$	\$	\$	\$
Capital grants and contributions	957,245	37,253	109,403	72,150
Borrowings	200,000	200,000	0	(200,000)
Other (disposals & C/Fwd)	124,000	0	0	0
Cash backed reserves				
Leave reserve	14,000		0	0
Office equipment reserve	7,500		0	0
Land and building reserve	26,550		0	0
Contribution - operations	375,365	(226,175)	0	226,175
Capital funding total	1,704,660	11,078	109,403	98,325

SIGNIFICANT ACCOUNTING POLICIES

All assets are initially recognised at cost. Cost is determined as the fair value of the assets given as consideration plus costs incidental to the acquisition. For assets acquired at no cost or for nominal consideration, cost is determined as fair value at the date of acquisition. The cost of non-current assets constructed by the local government includes the cost of all materials used in the construction, direct labour on the project and an appropriate proportion of variable and fixed overhead. Certain asset classes may be revalued on a regular basis such that the carrying values are not materially different from fair value. Assets carried at fair value are to be revalued with sufficient regularity to ensure the carrying amount does not differ materially from that determined using fair value at reporting date.



Thousands

19 August 2021


NOTES TO THE STATEMENT OF FINANCIAL ACTIVITY FOR THE PERIOD ENDED 31 JULY 2021

INVESTING ACTIVITIES NOTE 8 **CAPITAL ACQUISITIONS (CONTINUED)**

Adopted

Capital expenditure total

Level of completion indicators



Percentage Year to Date Actual to Annual Budget expenditure where the expenditure over budget highlighted in red.

Level of completion indicator, please see table at the end of this note for further detail.

	Level of completion mail	ator, please see tuble at the end of this note for further actum.	Adopted							
			Current	Year to Date	Year to Date	Variance				
		Account Description	Budget	Budget	Actual	(Under)/Over				
	Capital Expenditure									
	Furniture & Equip	nent								
d ll	E13450	CRC - Purchase Furniture & Equipment	5,000	0	0	0				
d b	E14560	Purchase Furniture & Equipment	9,500	0	0	0				
dl.	Furniture & Equipmer	nt Total	14,500	0	0	0				
	Land Held For Res	ale Non Current								
lh.	E14761	Land Held for Resale - Industrial Estate	200,000	0	0	0				
d	Land Held For Resale	Non Current Total	200,000	0	0	0				
	Land & Buildings									
	E13260	Purchase Land & Buildings	132,940	11,078	109,403	98,325				
	Land & Buildings Tota	d .	132,940	11,078	109,403	98,325				
	Plant & Equipmen	t								
lh.	E12360	Purchase Plant & Equipment	312,650	0	0	0				
	Plant & Equipment To	otal	312,650	0	0	0				
	Roads & Bridges									
lh.	E12101	Road Construction - Other - Expenses	276,000	0	0	0				
lh.	E12102	Road Construction Regional Road Group Expenses	546,485	0	0	0				
lh.	E12103	Road Construction Roads to Recovery Expenses	145,875	0	0	0				
lh	E12104	Road Construction Blackspot Expenses	76,210	0	0	0				
đ	Roads & Bridges Tota	I	1,044,570	0	0	0				
đ	Grand Total		1,704,660	11,078	109,403	98,325				

NOTES TO THE STATEMENT OF FINANCIAL ACTIVITY FOR THE PERIOD ENDED 31 JULY 2021

Repayments - borrowings

					Prin	icipal	Principal		Interest	
Information on borrowings			New Loa	ans	Repayments		Outstanding		Repayments	
Particulars	Loan No.	1 July 2021	Actual	Budget	Actual	Budget	Actual	Budget	Actual	Budget
		\$	\$	\$	\$	\$	\$	\$	\$	\$
Community amenities										
industrial Estate Development	WATC	0	0	200,000	0	18,665	0	181,335	2,970	0
Total		0	0	200,000	0	18,665	0	181,335	2,970	0

KEY INFORMATION

All loans and borrowings are initially recognised at the fair value of the consideration received less directly attributable transaction costs. After initial recognition, interest-bearing loans and borrowings are subsequently measured at amortised cost using the effective interest method. Fees paid on the establishment of loan facilities that are yield related are included as part of the carrying amount of the loans and borrowings.

NOTES TO THE STATEMENT OF FINANCIAL ACTIVITY FOR THE PERIOD ENDED 31 JULY 2021

OPERATING ACTIVITIES NOTE 10 CASH RESERVES

Cash backed reserve

		Budget	Actual	Budget	Actual	Budget	Actual	Budget	Actual YTD
	Opening	Interest	Interest	Transfers In	Transfers In	Transfers Out	Transfers Out	Closing	Closing
Reserve name	Balance	Earned	Earned	(+)	(+)	(-)	(-)	Balance	Balance
	\$	\$	\$	\$	\$	\$	\$	\$	\$
Leave reserve	60,244	0	0	0	0	(14,000)	0	46,244	60,244
Office equipment reserve	47,482	0	0	0	0	(7,500)	0	39,982	47,482
Plant replacement reserve	133,449	0	0	29,725	0	0	0	163,174	133,449
Land and building reserve	231,859	0	0	128,438	0	(26,550)	0	333,747	231,859
Fuel facility reserve	52,933	0	0	15,825	0	0	0	68,758	52,933
	525,967	0	0	173,988	0	(48,050)	0	651,905	525,967

NOTES TO THE STATEMENT OF FINANCIAL ACTIVITY

FOR THE PERIOD ENDED 31 JULY 2021

19 August 2021

OPERATING ACTIVITIES NOTE 11

OTHER CURRENT LIABILITIES

Opening Balance	Liability transferred from/(to) non current	Liability Increase	Liability Reduction	Closing Balance
1 July 2021				31 July 2021
\$		\$	\$	\$
217,439	0	167,065	(114,106)	270,398
217,439	0	167,065	(114,106)	270,398
65,168	0	0	0	65,168
16,013	0	0	0	16,013
81,181	0	0	0	81,181
298,620	0	167,065	(114,106)	351,579
	Balance 1 July 2021 \$ 217,439 217,439 65,168 16,013 81,181	Opening Balance transferred from/(to) non current 1 July 2021 1 \$ 217,439 0 217,439 0 0 65,168 0 0 16,013 0 81,181 0	Opening Balance transfered from/(to) non current Liability Increase 1 July 2021 \$ \$ \$ 217,439 0 217,439 0 65,168 0 65,168 0 167,065 167,065 81,181 0	Opening Balance transferred from/(to) non current Liability Increase Liability Reduction 1 July 2021 \$

A breakdown of contract liabilities and associated movements is provided on the following pages at Note 13

KEY INFORMATION

Provisions

Provisions are recognised when the Shire has a present legal or constructive obligation, as a result of past events, for which it is probable that an outflow of economic benefits will result and that outflow can be reliably measured.

Provisions are measured using the best estimate of the amounts required to settle the obligation at the end of the reporting period.

Employee benefits

Short-term employee benefits

Provision is made for the Shire's obligations for short-term employee benefits. Short-term employee benefits are benefits (other than termination benefits) that are expected to be settled wholly before 12 months after the end of the annual reporting period in which the employees render the related service, including wages, salaries and sick leave. Short-term employee benefits are measured at the (undiscounted) amounts expected to be paid when the obligation is settled.

The Shire's obligations for short-term employee benefits such as wages, salaries and sick leave are recognised as a part of current trade and other payables in the calculation of net current assets.

Other long-term employee benefits

The Shire's obligations for employees' annual leave and long service leave entitlements are recognised as provisions in the statement of financial position.

Long-term employee benefits are measured at the present value of the expected future payments to be made to employees. Expected future payments incorporate anticipated future wage and salary levels, durations of service and employee departures and are discounted at rates determined by reference to market yields at the end of the reporting period on government bonds that have maturity dates that approximate the terms of the obligations. Any remeasurements for changes in assumptions of obligations for other long-term employee benefits are recognised in profit or loss in the periods in which the changes occur. The Shire's obligations for long-term employee benefits are presented as non-current provisions in its statement of financial position, except where the Shire does not have an unconditional right to defer settlement for at least 12 months after the end of the reporting period, in which case the obligations are presented as current provisions.

Contract liabilities

An entity's obligation to transfer goods or services to a customer for which the entity has received consideration (or the amount is due) from the customer. Grants to acquire or construct recognisable non-financial assets to identified specifications be constructed to be controlled by the Shire are recognised as a liability until such time as the Shire satisfies its obligations under the agreement.

NOTES TO THE STATEMENT OF FINANCIAL ACTIVITY FOR THE PERIOD ENDED 31 JULY 2021

NOTE 12

OPERATING GRANTS AND CONTRIBUTIONS

	Unspent	operating gra	nt, subsidies a	and contributio	ns liability	Operating grants, subsidies an contributions revenue		
Provider	Liability 1 July 2021	Increase in Liability	Decrease in Liability (As revenue)	Liability 31 Jul 2021	Current Liability 31 Jul 2021	Adopted Budget Revenue	YTD Budget	YTD Revenue Actual
	\$	\$	\$	\$	\$	\$	\$	\$
Operating grants and subsidies								
Governance								
Grants Commission - General	0	0	0	0	0	318,880	0	0
Grants Commission - Roads	0	0	0	0	0	262,710	0	0
Law, order, public safety								
LGGS Grant Income (ESL)	4,703	0	(4,703)	0	0	41,540	10,385	4,703
Transport								
Grant Income - MRWA Direct	0	0	0	0	0	57,000	57,000	61,230
Economic services								
CRC - Centrelink Income	0	0	0	0	0	8,640	2,160	720
CRC - Community Programs Grant Income	0	0	0	0	0	4,590	382	0
CRC - Operating Grants Income	16,410	0	0	16,410	16,410	99,550	24,887	25,716
	21,113	0	(4,703)	16,410	16,410	792,910	94,814	92,369
Operating contributions								
Recreation and culture								
Movie Screen Hire Income	0	0	0	0	0	100	8	0
Other property and services								
Admin - Other Income	0	0	0	0	0	4,000	1,000	0
	0	0	0	0	0	4,100	1,008	0
TOTALS	21,113	0	(4,703)	16,410	16,410	797,010	95,822	92,369

NOTES TO THE STATEMENT OF FINANCIAL ACTIVITY FOR THE PERIOD ENDED 31 JULY 2021

NON-OPERATING GRANTS AND CONTRIBUTIONS

NOTE 13

	Unspent non operating grants, subsidies and contributions liability						Non operating grants, subsidies and contributions revenue		
Provider	Liability 1 July 2021	Increase in Liability	Decrease in Liability (As revenue)	Liability 31 Jul 2021	Current Liability 31 Jul 2021	Adopted Budget Revenue	YTD Budget	YTD Revenue Actual	
	\$	\$	\$	\$	\$	\$	\$	\$	
Non-operating grants and subsidies									
General purpose funding									
Other grants income	86,923	0	0	86,923	86,923	0	0	0	
Transport									
Grant Income - Regional Road Group	0	167,065	0	167,065	167,065	364,325	0	0	
Grant Income - Roads to Recovery	0	0	0	0	0	145,875	0	0	
Grant Income - Blackspot	0	0	0	0	0	314,105	26,175	0	
Economic services									
Caravan Park Grants Income	109,403	0	(109,403)	0	0	132,940	11,078	109,403	
	196,326	167,065	(109,403)	253,988	253,988	957,245	37,253	109,403	

NOTE 14

NOTES TO THE STATEMENT OF FINANCIAL ACTIVITY FOR THE PERIOD ENDED 31 JULY 2021

EXPLANATION OF MATERIAL VARIANCES

The material variance thresholds are adopted annually by Council as an indicator of whether the actual expenditure or

revenue varies from the year to date Actual materially.

The material variance adopted by Council for the 2021-22 year is \$5,000 or 5.00% whichever is the greater.

			Explanation of positive variances		Expla	nation of negative variances	
Reporting Program	Var. \$	Var. %	Timi	ing Per	manent	Timing	Permanent
	\$	%					
Revenue from operating activities						T ¹	
Law, order and public safety	(5,910)	(55.69%)	•			Timing	ESL Grant yet to be received
Economic services	(37,803)	(38.94%)	•			Timing	DPIRD Grant yet to be received
Expenditure from operating activities							
Governance	15,827	50.50%	Timing	Sitting Fees & PR Expe	nses		
Law, order and public safety	10,405	58.80%	 Timing 	ESL unspent			
Community amenities	7,773	39.51%	Timing	Depreciation yet to be	allocated		
Recreation and culture	8,076	35.62%	Timing	Depreciation yet to be	allocated		
Transport	139,485	60.71%	Timing	Depreciation yet to be	allocated		
Economic services	9,048	12.50%	Timing	CRC Expenses lower th	an expected		
Other property and services	49,831	52.08%	Timing	Allocations			
Investing activities							
Proceeds from non-operating grants, subsidies and contributions	72,150	193.68%	Timing	Capital Program yet to	commence		
Payments for property, plant and equipment and infrastructure Financing activities	(98,325)	(887.57%)	•			Timing	Capital Program yet to commence
Proceeds from new debentures	(200,000)	(100.00%)	•			Timing	Loan yet to be drawn down
Transfer from reserves	(48,050)	(100.00%)	•			Timing	Reserve transfers yet to happen
Repayment of debentures	18,665	100.00%	A			Timing	Loan yet to be drawn down

17. CLOSURE OF MEETING