Notice of Meeting



22 Watts Street Wandering WA 6308 Telephone: (08) 98841056 reception@wandering.wa.gov.au

Dear Elected Member

The next Ordinary meeting of the Shire of Wandering will be held on Thursday 18 August 2022 in Council Chambers commencing at 3.30pm.

Schedule

3.30pm

Ordinary Council Meeting

Barry Gibbs
Acting Chief Executive Officer

12 August 2022

DISCLAIMER

No responsibility whatsoever is implied or accepted by the Shire of Wandering for any act, omission or statement or intimation occurring during Council or Committee meetings or during formal/informal conversations with staff. The Shire of Wandering disclaims any liability for any loss whatsoever and howsoever caused arising out of reliance by any person or legal entity on any such act, omission or statement or intimation occurring during Council or Committee meetings or discussions. Any person or legal entity that act or fails to act in reliance upon any statement does so at the person's or legal entity's own risk.

In particular and without derogating in any way from the broad disclaimer above, in any discussion regarding any planning application or application for a licence, any statement or limitation of approval made by a member or officer of the Shire of Wandering during the course of any meeting is not intended to be and is not taken as notice of approval from the Shire of Wandering. The Shire of Wandering warns that anyone who has an application lodged with the Shire of Wandering must obtain and only should rely on WRITTEN CONFIRMATION of the outcome of the application, and any conditions attaching to the decision made by the Shire of Wandering in respect of the application.

AGENDA

Shire of Wandering Ordinary Council Meeting 18 August 2022

OUR VISION

Wandering is a community of responsible, resilient and adaptable residents thriving in our scenic, economically diverse environment.

We wish to acknowledge the traditional custodians of the land we are meeting on today. We acknowledge and respect their continuing culture and the contribution they make to the Shire of Wandering, and convey our respects to Elders past, present and emerging.

DISCLAIMER

INFORMATION FOR THE PUBLIC ATTENDING COUNCIL MEETINGS

Please Note:

The recommendations contained in this agenda are officers' recommendations only and should not be acted upon until Council has resolved to adopt those recommendations.

The resolutions of Council should be confirmed by perusing the minutes of the Council meeting at which these recommendations were considered.

Members of the public should also note that they act at their own risk if they enact any resolution prior to receiving official written notification of Councils decision.

Meeting Procedures:

- 1. All Council meetings are open to the public, except for matter raised by Council under "confidential items".
- 2. Members of the public may ask a question at an ordinary Council Meeting under "public question time".
- Members of the public who are unfamiliar with meeting procedures are invited to seek advice at the meeting. If unsure about proceeding, just raise your hand when the presiding member announces public question time.
- 4. All other arrangements are in accordance with the Council's standing orders, policies and decision of the Shire of Wandering.

Council Meeting Information:

Your Council generally handles all business at Ordinary or Special Council Meetings.

From time to time Council may form a Committee to examine subjects and then report back to Council.

Generally all meetings are open to the public; however, from time to time Council will be required to deal with personal, legal and other sensitive matters under "confidential items". On those occasions Council will generally close that part of the meeting to the public. Every endeavour will be made to do this as the last item of business of the meeting.

Public Question Time. It is a requirement of the *Local Government Act 1995* to allow at least fifteen (15) minutes for public question time following the opening and announcements at the beginning of the meeting. Should there be a series of questions the period can be extended at the discretion of the presiding member.

Written notice of each question should be given to the Chief Executive Officer fifteen (15) minutes prior to the commencement of the meeting. A summary of each question and the response is included in the meeting minutes.

When a question is not able to be answered at the Council Meeting a written answer will be provided after the necessary research has been carried out. Council staff will endeavour to provide the answers prior to the next ordinary meeting of Council.

Councillors may from time to time have a financial interest in a matter before Council. Councillors must declare an interest and the extent of the interest in the matter on the Agenda. However, the Councillor can request the meeting to declare the matter trivial, insignificant or in common with a significant number of electors or ratepayers. The Councillor must leave the meeting whilst the matter is discussed and cannot vote unless those present agree as above.

Members of staff, who have delegated authority from Council to act on certain matters, may from time to time have a financial interest in a matter on the Agenda. The member of staff must declare that interest and generally the presiding member of the meeting will advise the Officer if he/she is to leave the meeting.

Agendas, including an Information Bulletin, are delivered to Councillors within the requirements of the *Local Government Act 1995*, i.e. seventy-two (72) hours prior to the advertised commencement of the meeting. Whilst late items are generally not considered there is provision on the Agenda for items of an urgent nature to be considered.

Should an elector wish to have a matter placed on the Agenda the relevant information should be forwarded to the Chief Executive Officer in time to allow the matter to be fully researched by a Shire Officer. An Agenda item, including a recommendation, will then be submitted to Council for consideration. The Agenda closes the Friday week prior to the Council Meeting (i.e. ten (10) days prior to the meeting).

The Information Bulletin produced as part of the Agenda includes items of interest and information, which does not require a decision of Council.

Agendas for Ordinary Meetings are available at the Shire of Wandering Office and on the Shire website seventy-two (72) hours prior to the meeting and the public are invited to view a copy at the Shire Office.

Agenda items submitted to Council will include a recommendation for Council consideration. Electors should not interpret and/or act on the recommendations until after they have been considered by Council. Please note the Disclaimer in the Agenda (page 2).

Public Inspection of Unconfirmed Minutes (Regulation 13).

A copy of the unconfirmed Minutes of Ordinary and Special Meetings will be available for public inspection from the Shire of Wandering Office and the Shire of Wandering website within ten (10) working days after the Meeting.

Barry Gibbs Acting Chief Executive Officer

SHIRE OF WANDERING

Agenda for the Ordinary Meeting of Council to be held at/in Council Chambers on Thursday 18 August 2022 – commencing at 3.30pm.

Contents

1.	Declaration of Opening / Announcements of Visitors	5						
2.	Attendance / Apologies / Approved Leave of Absence	5						
3.	Announcements by the Presiding Member							
4.	Response to Previous Public Questions Taken on Notice							
5.	Public Question Time							
6.	Petitions / Deputations / Presentations / Submissions							
7.	Applications for Leave of Absence	5						
8.	Disclosures of Interest	5						
9.	Confirmation of Minutes of Previous Meetings Held 21 July 2022	6						
	9.1 Ordinary Council Meeting Minutes - 21 July 2022	6						
	9.2 Special Council Meeting Minutes - 4 August 2022	6						
10.	Reports of Committees of Council	6						
11.	Reports from Councillors	7						
12.	Chief Executive Officer	88						
	12.1 Proposed New Policy - Policy 83 – Policy Manual	8						
13.	Finance							
	13.1 Financial Reports – July 2022							
	13.2 Accounts for Payment July 2022							
	 13.3 Fees and Charges – Dogs and Cats 2022/23 Budget 13.4 Update to Fees and Charges – Hire of Chairs and Tables at the Wandering 	13						
	Community Centre	21						
	13.5 Amending Shire Policy 30 - Use of Shire Facilities and Property							
	13.6 Community Financial Assistance Grants Program Applications	28						
14	Planning and Technical Services							
	14.1 TPA – Lot 5 Mellows Road, Wandering – Transportable Dwelling							
	14.2 TPA – Lot 93 (No 254) O'Connell Road, Wandering							
	14.3 Capital Works – Six Year Road Program							
15.	Elected Members Motions of Which Previous Notice Has Been Given							
16.	New Business or Urgent Business Introduced by Decision of the Meeting							
	16.1 Elected Members	_						
17.								
	Matters Behind Closed Doors							
18.	Closure of Meeting	d/						

Declaration of Opening / Announcements of Visitors

The Presiding Member to declare the meeting open.

<u>2.</u> Attendance / Apologies / Approved Leave of Absence

Councillors

(Deputy Shire President) Cr Paul Treasure

Cr Graeme Parsons **Cr Gary Curtis** Cr Gillian Hansen Cr Sheryl Little

Staff

Alan Hart (Chief Executive Officer)

Barry Gibbs (Executive Manager Technical Services)

Apologies

Cr Ian Turton (Shire President)

Cr Max Watts

Members of the Public

Announcements by the Presiding Member

Response to Previous Public Questions Taken on Notice

<u>5.</u> **Public Question Time**

Petitions / Deputations / Presentations / Submissions Nil.

Applications for Leave of Absence

Disclosures of Interest 8.

Confirmation of Minutes of Previous Meetings Held 21 July 2022

Ordinary Council Meeting Minutes - 21 July 2022 9.1

Statutory Environment:

Section 5.22 of the Local Government Act provides that minutes of all meeting to be kept and

submitted to the next ordinary meeting of th for confirmation.	ne Council or the committee, as the case require	s
Voting Requirements:		
Simple Majority		
Recommendation:		
That the Minutes of the Ordinary Meeting be confirmed as true and correct.	g of Council held in Wandering on 21 July 202	22
Moved:	Seconded:	
	CARRIE	D
9.2 Special Council Meeting Minutes -	- 4 August 2022	
Statutory Environment:		
	provides that minutes of all meeting to be kept ar ne council or the committee, as the case require	
Voting Requirements:		
Simple Majority		
Recommendation:		
That the Minutes of the Special Meeting of the confirmed as true and correct.	of Council held in Wandering on 4 August 202	22
Moved:	Seconded:	
	CARRIE	D
10 Paparts of Committees of Council	•	

Nil

11. Reports from Councillors

Cr Ian Turton (President)

Cr Paul Treasure (Deputy President)

Cr Graeme Parsons

Cr Max Watts

Cr Gary Curtis

Cr Gillian Hansen

Cr Sheryl Little

12. Chief Executive Officer

12.1 Proposed New Policy - Policy 83 - Policy Manual

File Reference: 04.041.04111

Location: Applicant:

Author: Lisa Boddy, Customer Service Coordinator
Authorising Officer Barry Gibbs, Acting Chief Executive Officer

Date: 8 August 2022

Disclosure of Interest: Nil

Attachments: Policy 83 – Policy Manual

Previous Reference: N/A

Summary:

To consider a policy to assist the CEO and Shire Staff to maintain an up to date Policy Register of Council policies.

Background:

The Shire does not currently have a policy detailing how often policies are to be updated. This policy will enable a schedule to be created to ensure that we regularly review, in order to have an up to date record of the various policies of Council.

Comment:

Nothing further.

Consultation:

Barry Gibbs, Acting Chief Executive Officer Lisa Boddy, Customer Service Coordinator Shire Councillors

Statutory Environment:

Local Government Act 1995 s2.7(2)(b)

Policy Implications:

As attached.

Financial Implications:

Nil

Strategic Implications:

Provide Strong Leadership

Our Goals	Our Strategies		
A well informed	Foster Opportunities for connectivity between Council and the		
Community	Community		
We plan for the future and	Ensure accountable, ethical and best practice governance		
are strategically focused	Service Level Plans detail operational roles, responsibilities		
	and resources.		

Sustainability Implications:

- Environmental: There are no known significant economic considerations
- **Economic:** There are no known significant economic considerations
- Social: There are no known significant social considerations

Risk Implications: The main risks for the Shire are that policies may become outdated or overlooked.								
Voting Requirements: Simple Majority								
Officer Recommendation: That Council adopts Draft Policy 83 as attached.								
Moved:	Seconded:							

POLICY TYPE:	GOVERNANCE AND COUNCIL MEMBERS	POLICY NO: 83
DATE ADOPTED:	18 August 2022	DATE LAST REVIEWED: N/A
LEGAL (PARENT):	Local Government Act 1995	LEGAL (SUBSIDIARY):

ADOPTED POLICY						
TITLE:	Policy Manual					
OBJECTIVE:	The objective of this policy is to maintain an up to date record of the various policies of Council.					

DELEGATION NO.

POLICY STATEMENT

DELEGATION OF AUTHORITY APPLICABLE:

- 1.1 Additions, deletions or alterations to Council Policy Statements shall only be made by specific Council resolution stating:
 - the current Council Policy number if an amendment or deletion
 - the proposed policy number to clearly indicate functional area if a new Council Policy, and
 - proposed wording and justification for the amendment, deletion or adoption.
- 1.2 All policies within the Policy Manual are to be reviewed by Council every three years, being one third of Council's policies each year in a three year period. Council may review an individual policy at any time before the next review date if it determines it to be necessary.

13. Finance

13.1 Financial Reports – July 2022

File Reference: N/A
Location: N/A
Applicant: N/A

Author: Bob Waddell

Authorising Officer Barry Gibbs - Acting – Chief Executive Officer

Date: 9 August 2022

Disclosure of Interest: N/A
Attachments: Nil
Previous Reference: Nil

Summary:

Consideration of the financial reports for the period ending 31 July 2022.

Background:

The financial reports for the periods ending 31 July 2022 has not been completed due to several development changes to the new financial process.

Comment:

Bob Waddell has advised that he will not be able to have the July Monthly Financial Statements ready in time for this month's Ordinary Council Meeting. There have been quite a few issues with setting up the monthly reporting template using changes he has implemented which are aimed at improving the automation and integrity. Issues identified with carry forward figures have also contributed these delays.

The July monthly financial Statements will be ready for presentation to the September Ordinary Council Meeting along with the August financial Statements.

Consultation:

Not applicable.

Statutory Environment:

Section 34 (1) (a) of the Local Government (Financial Management) Regulations 1996 states that a Local Government is to prepare monthly statement of financial activity including annual budget estimates, monthly budget estimates, actual monthly expenditure, revenue and income, material variances between monthly budget and actual figures and net current assets on a monthly basis.

Policy Implications:

Not applicable.

Financial Implications:

Not applicable.

Strategic Implications:

Not applicable.

Sustainability Implications:

- Environmental: There are no known significant environmental considerations.
- **Economic:** There are no known significant economic considerations.
- **Social:** There are no known significant social considerations.

Risk Implications: Nil	
Voting Requirements: Simple Majority	
Officer Recommendation: That Council acknowledge the delay in for the period ending 1 August 2022.	the submission of the July Financial Statements
Moved:	Seconded:

Shire of Wandering- Ordinary Meeting of Council Agenda – 18 August 2022

13.2 Accounts for Payment July 2022

File Reference: N/A
Location: N/A
Applicant: N/A

Author: Sophie Marinoni – Finance Officer

Authorising Officer Barry Gibbs – Acting Chief Executive Officer

Date: 14 August 2022

Disclosure of Interest: N/A

Attachments: Payment Listing and Credit Card Statement – July 2022

Previous Reference: Nil

Summary:

Council to note payments of accounts as presented.

Background:

The schedule of accounts is included as an attachment for Council information.

Comment:

If you have any questions regarding payments in the listing please contact the office prior to the Council meeting.

Consultation:

There has been no consultation.

Statutory Environment:

Section 12 of the Local Government (Financial Management) Regulations 1996 states that

- 12 (1) A list of creditors is to be compiled for each month showing -
- (a) The payee's name;
- (b) The amount of the payment;
- (c) Sufficient information to identify to transaction; and
- (d) The date of the meeting of the council to which the list is to be resented.

Policy Implications:

There are no policy implications.

Financial Implications:

There are no financial implications.

Strategic Implications:

There are no strategic implications.

Sustainability Implications:

- **Environmental:** There are no known significant environmental considerations.
- **Economic:** There are no known significant economic considerations.
- **Social:** There are no known significant social considerations.

Risk Implications:

Nil.

Voting Requirements:

Simple Majority

Shire of Wandering

Certificate of Expenditure – 31 July 2022

This Schedule of Accounts to be passed for payment covering:

Payment Method	Cheque/EFT/DD Number	Amount	
Municipal Fund:			
Electronic Funds Transfers	EFT7540 – EFT7560	\$34,823.04	
Cheque	Nil	\$0	
Direct Debits	DD3396.1 – DD3987.4	\$17,009.47	
	TOTAL	\$51,832.51	

to the Municipal and Trust Accounts, totalling \$51,832.51 which were submitted to each member of the Council on 18 August 2022, have been checked and fully supported by vouchers and invoices which are submitted herewith, have been duly certified as to the receipt of goods and the rendition of services and as to prices, computations, and costings.

Barry Gibbs Acting Chief Executive Officer

Officer Recommendation:

That in accordance with section 13 of the Financial Management Regulations of the *Local Government Act 1995* and in accordance with delegation, payment of Municipal Fund vouchers, Licensing, Salaries and Wages and EFT Transfers, Direct Debit totalling \$51,832.51 (attached) be noted as approved for payment and credit card statement be noted.

Moved:	Seconded:	

Chq/EFT	Date	Name	Description	Amount		Payment Amount	
EFT7540	08/07/2022	Alana Kar	en Rosenthal			-\$	833.69
	28/06/2022	2	Reimbursement	\$	833.69		
			CRC Cafe items, Tasty Tuesday catering, Ladies				
			Night catering, Wandering Collective Sundowner				
			drinks, Ladies Night gifts & decorations				
EFT7541	08/07/2022					-\$	660.00
	16/05/2022	<u>}</u>	Accommodation refund - Cabin 2	\$	660.00		
	22/22/222		10/05/2022 - 17/05/2022			_	
EFT7542	08/07/2022				00.40	-\$	82.49
	28/06/2022	<u> </u>	Container Service	\$	82.49		
			Oxygen, Acetylene, Argoshield, Medical Oxygen				
EFT7543	08/07/2022	Rost Offic	a Suctams			-\$	662.34
LI 1/343	27/06/2022		Copier Contract - Shire	\$	412.78	-ب	002.34
	27/00/2022	<u>-</u>	B&W copies, Colour copies	ڔ	412.76		
	29/06/2022)	Copier Contract - CRC	\$	249.56		
	23/00/2022	-	B&W copies, Colour copies, Echo	Ţ	243.30		
EFT7544	08/07/2022	Child Sun				-\$	129.44
	06/07/2022		Payroll deductions	\$	129.44	7	
EFT7545	08/07/2022		•			-\$	200.40
	17/06/2022	2	Aquarius Quarterly Service - 5 Dunmall Dr	\$	200.40		
			Labour, Chlorine				
EFT7546	08/07/2022	Jones Lan	g LaSalle Advisory Services			-\$	7,975.00
	28/06/2022)	Valuation expenses	\$	7,975.00		
			Fair value valuations for annual financial				
			statements				
EFT7547	08/07/2022	2 Jozef Maj	ko			-\$	600.00
	06/07/2022	2	Rent	\$	600.00		
			20 Down St				
EFT7548	08/07/2022					-\$	4,147.00
	30/06/2022	<u>}</u>	Wet hire - Excavator	Ş	4,147.00		
FFT7F 40	00/07/2022		York Williams Rd				F 44F 00
EFT7549	08/07/2022 29/06/2022		Financial reporting templates - 2022/23	۲	2,805.00	->	5,115.00
	29/00/2022	5	Budget & Financial Reporting Combination,	ڔ	2,803.00		
			, , ,				
	29/06/2022)	Management Reporting Monthly Financial Preparation & Review	¢	2,310.00		
	23/00/2022	-	May 2022	Ţ	2,310.00		
EFT7550	08/07/2022	Narrogin A	Auto Electrics & Airconditioning			-\$	476.36
	07/06/2022		Prepare electrical short - WD.458	\$	476.36		
	, ,		Labour, Travel, Materials				
EFT7551	08/07/2022	Quest Pay	ment Systems			-\$	418.00
	22/06/2022)	Monthly maintenance fee - Fuel Facility	\$	418.00		
			Jun 2022				
EFT7552	08/07/2022	Resonline				-\$	220.00
	30/06/2022	2	Online booking system fee - Caravan Park	\$	220.00		
			Jun 2022				
EFT7553			Vandering Christmas Club			-\$	570.00
	06/07/2022		Payroll deductions	\$	570.00		
EFT7554			Vandering Petty Cash			-\$	406.75
	30/06/2022	<u>)</u>	Petty cash	\$	406.75		
			Toilet paper & globes, Toilet paper, Toilet paper,				
			Refreshments, Fuel, Refreshments - BFAC, Postage -				
			mailout backup tape, Postage - mailout backup				
			tape, CRC Cafe supplies, Antex & PVC fittings, Floor				
			mats, Certificate Frame - Citizenship ANZAC				
			Wreath, Rego reprint				

Chq/EFT	Date	te Name Description Invoice Amount			Payment Amount			
EFT7555	08/07/2022	Shire of Wa	andering Staff Lotto		<u> </u>	Iount	-\$	60.00
21 17333	06/07/2022		Payroll deductions		\$	60.00	Υ_	00.00
EFT7556	08/07/2022					00.00	-\$	416.85
21 17550	12/05/2022		Uniforms		\$	416.85	Υ	120.00
	,,		Polo shirts, Councillors		,			
EFT7557	08/07/2022	Undergrou	nd Power Development				-Ś	4,015.00
	25/06/2022		EPR soil testing - LIA		\$	4,015.00	•	,
	• •		Labour & travel			,		
EFT7558	08/07/2022	WD Auto R	epairs epairs				-\$	1,994.72
	29/06/2022		Repair oil leak & aircon belt - V	VD.6	\$	1,994.72		
			Labour, Materials					
EFT7559	08/07/2022	Wandering	Golf Club				-\$	2,500.00
	26/06/2022		Community Grant		\$	2,500.00		
			Payment 2 of 2					
EFT7560	08/07/2022	Wandering	Town Volunteer Fire Brigade				-\$	3,340.00
	27/04/2022		Transfer of donations		\$	3,340.00		
DD3966.1	06/07/2022	Pivotel					-\$	60.00
	15/06/2022		Satellite Sleeves		\$	60.00		
			Bushfire radios					
DD3972.1	21/07/2022	Water Corp	ooration				-\$	11.06
	23/06/2022		Standpipe		\$	11.06		
			Water use					
DD3978.1	06/07/2022	Aware Sup	er				-\$	5,459.07
	06/07/2022		Payroll deductions			4,362.55		
	06/07/2022		Payroll deductions		\$	1,096.52		
DD3978.2	06/07/2022	ANZ OnePa	th Masterfund				-\$	308.95
	0.0 /0= /0.00							
	06/07/2022		Payroll deductions		\$	77.24		
	06/07/2022		Payroll deductions		\$	231.71	_	
DD3978.3	06/07/2022	HostPlus Si	iper Fund				-\$	743.08
	00/07/2022		Decimally deducations		_	105 77		
	06/07/2022		Payroll deductions Payroll deductions		\$	185.77		
DD2079 4	06/07/2022 06/07/2022				Ş	557.31	-\$	603.11
DD3978.4	00/07/2022	Australian	super				- >	603.11
	06/07/2022		Payroll deductions		\$	150.78		
	06/07/2022		Payroll deductions		\$	452.33		
DD3978.5	06/07/2022				ڔ	432.33	-\$	128.48
DD3378.3	00/07/2022	wacquarie	Jupei				٠,	120.40
	06/07/2022		Payroll deductions		\$	128.48		
DD3978.6	06/07/2022		. ayron acadedons		ڔ	120.70	-\$	155.11
	,, <u></u>	30					Y	
	06/07/2022		Payroll deductions		\$	155.11		
DD3978.7	06/07/2022		•				-\$	284.04
	00,01,2022						•	
	06/07/2022		Payroll deductions		\$	284.04		
DD3984.1	20/07/2022		<u>'</u>				-\$	5,716.07
	• •	•					•	
	20/07/2022		Payroll deductions		\$	4,592.89		
	20/07/2022		Payroll deductions		\$	1,123.18		
DD3984.2			th Masterfund				-\$	291.02
	20/07/2022		Payroll deductions		\$	70.98		
	20/07/2022		Payroll deductions		\$	220.04		
DD3984.3	20/07/2022		<u> </u>				-\$	761.65
	20/07/2022		Payroll deductions		\$	185.77		
	20/07/2022		Payroll deductions		\$	575.88		
-								

Chq/EFT	Date	Name	Description	In	Invoice		ment		
				Ar	Amount		Amount		ount
DD3984.4	20/07/2022	Australian	Super			-\$	618.19		
	20/07/2022		Payroll deductions	\$	150.78				
	20/07/2022		Payroll deductions	\$	467.41				
DD3984.5	20/07/2022	Macquari	e Super			-\$	134.37		
	20/07/2022		Payroll deductions	\$	134.37				
DD3984.6	20/07/2022	CBUS				-\$	202.44		
	20/07/2022		Payroll deductions	\$	202.44				
DD3984.7	20/07/2022	Prime Sup	per			-\$	264.88		
	20/07/2022		Payroll deductions	\$	264.88				
DD3985.1	01/07/2022	St.George	Bank			-\$	484.02		
	30/06/2022		Merchant fees - Fuel Facility Jun 2022	\$	484.02				
DD3987.3	25/07/2022	Synergy				-\$	768.42		
	04/07/2022		Street lighting	\$	768.42				
			Usage						
DD3987.4	28/07/2022	ClickSupe	r			-\$	15.51		
	21/07/2022		Transaction fee	\$	15.51				
			Jun 2022						
				To	otal	-\$5	1,832.51		

13.3 Fees and Charges – Dogs and Cats 2022/23 Budget

File Reference: N/A
Location: N/A
Applicant: N/A

Author: Barry Gibbs – Acting Chief Executive Officer
Authorising Officer Barry Gibbs - Acting Chief Executive Officer

Date: 8 August 2022

Disclosure of Interest: N/A

Attachments: Draft Updated Schedule of Fees for Animal Control 2022/23
Previous Reference: May 2022 Item 13.3 – Feed and Charges 2022/23 Budget

Summary:

Council to consider the proposed amended Schedule of Fees and Charges for Animal Control 2022/23 which will help inform the budget for the year.

Background:

The Schedule of Fees and Charges is presented to Council each year prior to adoption of the annual budget with any suggested changes, additions or deletions. The Shire has noted that the full suite of statutory fees and charges for both dogs and cats was not included in this submission to Council. The current fees and charges only cover the licencing component which limits the Shire to enforce the Dog and Cats acts. Any other changes that arise during the year are brought to Council for their consideration.

Comment:

Some existing Council fees and charges have been amended to standard cost for the service provided.

Consultation:

Alan Hart – Chief Executive Officer.

Mat Sharpe - WA Contract Ranger Services.

Statutory Environment:

Local Government Act 1995 (Part 6, Division 5, s.6.17 and s.6.19) states in part:

- 6.17 Setting the level of fees and charges
- (1) In determining the amount of a fee or charge for a service or for goods a local government is required to take into consideration the following factors
- (a) the cost to the local government of providing the service or goods;
- (b) the importance of the service or goods to the community; and
- (c) the price at which the service or goods could be provided by an alternative provider.
- 6.19 Local Government to give notice of fees and charges If a Local Government wishes to impose any fees or charges under this Subdivision after the annual budget has been adopted it must, before introducing the fees and charges, give local public notice of –
- (a) its intention to do so; and
- (b) the date from which it is proposed the fees and charges will be imposed.

Policy Implications:

There are no policy implications.

Financial Implications:

The schedule of fees and charges will help determine the income that will be derived by providing a service or facility to be included in the 2022/23 annual budget.

ANIMAL CONTROL (Legislated)		2022/2023
DOGS		
Non-Working dog - Sterilised - 1 year	Dog Regulations 2013 - Statutory Fee	\$20.00
Non-Working dog - Sterilised - 1 year (after 31 May)	Dog Regulations 2013 - Statutory Fee	\$10.00
Non-Working dog - Unsterilised - 1 year	Dog Regulations 2013 - Statutory Fee	\$50.00
Non-Working dog - Unsterilised - 1 year (after 31 May)	Dog Regulations 2013 - Statutory Fee	\$25.00
Non-Working dog - Sterilised - 3 years	Dog Regulations 2013 - Statutory Fee	\$42.50
Non-Working dog - Unsterilised - 3 years	Dog Regulations 2013 - Statutory Fee	\$120.00
Lifetime Registrations - Sterilised dog or bitch	Dog Regulations 2013 - Statutory Fee	\$100.00
Lifetime Registrations - Unsterilised dog or bitch	Dog Regulations 2013 - Statutory Fee	\$250.00
Seizure of Dog	Excl-GST	\$90.00
NB- Pensioners entitled to discount of 50% of above charges.	Dog Regulations 2013 - Statutory Fee	
NB- Working farm dog entitled to discount of 75% of above charges.	Dog Regulations 2013 - Statutory Fee	
All other Statutory Fee's as per Dog Act 1976 & Dog Regulations 2013		
CATS	Cat Damidations	# 00.00
Cat 1 year - No concession for Sterilisation	Cat Regulations 2012 - Statutory Fee	\$20.00
Cat -1 year (after 31 May)	Cat Regulations 2012 - Statutory Fee	\$10.00
Cat - Three-Year registrations	Cat Regulations 2012 - Statutory Fee	\$42.50
Cat - Lifetime Registrations	Cat Regulations 2012 - Statutory Fee	\$100.00
Seizure of cat	Excl-GST	\$50.00
Disposal/Destruction of cat	Excl-GST	\$100.00
NB- Pensioners entitled to discount of 50% of above charges.	Cat Regulations 2012 - Statutory Fee	
All other Statutory Fee's as per Cat Act 2011 & Cat Regulations 2012		
Misc Fees relating to Animal Control		
Cat Trap Hire Bond for max of 2 weeks	Excl-GST	\$150.00
Replacement of Dog or Cat tag	Per tag - excl GST	\$ 5.00
Surrender Fee Dog or Cat impounded	Excl-GST	\$ 50.00
Daily sustenance fee (pound) cat or dog	per day or part thereof - Excl GST	\$ 30.00
Yard Inspection Fee - Restricted or Dangerous Dog	Excl-GST	\$ 50.00
Application Fee for keeping more than the prescribe number of dogs	Excl-GST	\$100.00
First Aid Treatment of any impounded animal	Cost Recovery	-

Strategic Implications:

Improve Our Financial Position

Our Goals	Our Strategies
Shire is financially sustainable	1.1 Improve accountability and transparency1.2 Develop an investment strategy that plans for the future and provides cash backed reserves to meet operational needs1.3 Prudently manage our financial resources to ensure value for money1.4 Reduce reliance on operational grants

Sustainability Implications:

- Environmental: There are no known environmental implications
- **Economic:** The annual review of fees and charges allows for annual cost rises to be reflected within the setting of fees and charges.
- **Social:** The review of fees and charges seeks to recognise the socio-economic nature of the region and our visitors

Risk Implications:

Risk	Low (4)
Risk Likelihood (based on history and with existing controls)	Low (4)
Risk Impact / Consequence	Low (4)
Risk Rating (Prior to Treatment or Control)	Low (4)
Principal Risk Theme	Low (4)
Risk Action Plan (Controls or Treatment Proposed)	Low (2)

Voting Requirements:

Absolute majority

Officer Recommendation:

That Council:

- 1. Adopts the amended Fees and Charges from the Dog Act 1976 Dog Regulations 2013 as shown;
- 2. Adopts the amended Fees and Charges from the Cat Act 2011 Cat Regulations 2012 as shown;
- 3. Include the additional Statuary Fees in Councils 2022/23 Budget; and
- 4. Endorse the statutory advertising of the 2022/2023 Fees and Charges for the Shire of Wandering effective 1 September 2022.

Moved:	 Seconded:	

13.4 Update to Fees and Charges – Hire of Chairs and Tables at the Wandering

Community Centre

File Reference: 11.111.11101

Location: Nil

Applicant: Shire of Wandering

Author: Maureen Mertyn, Technical Services Administration Officer

Authorising Officer Barry Gibbs, Acting Chief Executive Officer

Date: 9 August 2022

Disclosure of Interest: Nil Attachments: Nil

Previous Reference: General Planning Forum, 04 August 2022

Summary:

To adopt a fee for the hire of plastic/steel frame chairs and brown wooden/steel frame tables from the Wandering Community Centre.

Background:

During the General Planning Forum held on 4 August 2022, the Councillors and Acting CEO Barry Gibbs discussed giving the community the option to hire chairs and tables from the Wandering Community Centre if not being used for an event at the Community Centre. The Councillors reviewed the charges from similar surrounding Councils.

Comment:

It should be noted that Council has an obligation under the *Local Government Act 1995* to determine the amount of a fee or charge taking into consideration the cost to the local government of providing the service or goods, the importance of the service and goods to the community, and the price at which the service or goods could be provided by an alternative provider.

Consultation:

Alan Hart, CEO Barry Gibbs, Acting CEO Cr Paul Treasure Cr Graeme Parsons Cr Gary Curtis Cr Sheryl Little

Statutory Environment:

Local Government Act 1996

Policy Implications:

Policy No 8 – Financial Management

Financial Implications:

The Shire has no existing fee for the hire of chairs and tables. Minor cost to potential income from hire of chairs and tables.

Strategic Implications:

Provide Strong Leadership

Our Goals	Our Strategies
We plan for the future and	Ensure accountable, ethical and best practice governance
are strategically focused	Develop and maintain our Asset Management Plan
	Service Level Plans detail operational roles, responsibilities
	and resources.

Sustainability Implications:

- **Environmental:** There are no known significant environmental considerations
- **Economic**: There are no known significant economic considerations
- Social: There are no known significant social considerations

— :			4.	
Risk	Imr	MIC:	atin	ne:
IZION	11111	7116	atio	ııs.

Nil

Voting Requirements:

Absolute Majority

Officer Recommendation:

That Council, pursuant to s6.16 of the *Local Government Act 1995*, imposes the following fees and charges, and authorises the CEO to give local public notice of same:

- Hire of plastic/steel frame chairs from the Wandering Community Centre at a rate of \$1.10 per chair for a hire period of three (3) days.
- Hire of brown wooden/steel frame tables from the Wandering Community Centre at a rate of \$2.20 per table for a hire period of three (3) days.
- Endorse the statutory advertising of the 2022/2023 Fees and Charges for the Shire of Wandering effective 1 September 2022.

Moved:	Seconded:	

13.5 Amending Shire Policy 30 - Use of Shire Facilities and Property

File Reference: 04.041.04111

Location: Applicant:

Author: Lisa Boddy, Customer Service Coordinator
Authorising Officer Barry Gibbs, Acting Chief Executive Officer

Date: 9 August 2022

Disclosure of Interest: Nil

Attachments: Policy 30 – use of Shire Facilities and Property

Previous Reference: N/A

Summary:

To consider updating Policy 30 – Use of Shire Facilities and Property, so it matches the Shire's Fees and Charges document.

Background:

There is a discrepancy between the Shire's Fees and Charges and Policy No 30 'Use of Shire Facilities and Property'. Shire Policy 30 states:

Subsidised use of Facilities and Reserves

The following groups based in the Shire of Wandering automatically qualify for a 75% discount on the scheduled hire fee for the use of facilities and reserves:

- (a) Community User Groups;
- (b) Service Clubs;
- (c) Charitable Institutions; and
- (d) Emergency Service organisations

The Shire's current adopted Fees and Charges document details as follows:

Education purposes	Children's education purposes	free
Not for Profit Organisations - no alcohol	Per 24 hours	\$40.00
Not for Profit Organisations - alcohol	Per 24 hours	\$80.00
Shire of Wandering Community Groups	Per hour up to 4 hours	Free
Shire of Wandering Community Groups	Per use 4 - 24 hours	\$10.00

Therefore the Shire Policy requires to be amended so as to be consistent with the Fees and Charges document.

Comment:

The attached Policy has been revised to align with the Shire's adopted Fees and Charges document. The 'Subsidised use of Facilities and Reserves' paragraph has been removed.

Consultation:

Chief Executive Officer Acting Chief Executive Officer Elected Members

Statutory Environment:

Local Government Act 1995

Policy Implications:

Nil

Financial Implications:

This change bring clarity to the Shires Fees and Charges

Strategic Implications: Retain and Grow our Population

Our Goals	Our Strategies
People feel safe, connec	ted Facilitate and support activities that optimise use of our facilities
and actively involved in	the Assist Community and sporting organisations to remain sustainable
community	and active

community	and active
• Economic: There are	e are no known significant economic considerations no known significant economic considerations nown significant social considerations
Risk Implications: Nil	
Voting Requirements: Simple Majority	
Officer Recommendation: That Council adopts the att Property.	tached modified Policy 30 – Use of Shire Facilities and
Moved:	Seconded:

POLICY TYPE:	GOVERNANCE AND COUNCIL MEMBERS
DATE ADOPTED:	18/07/2019

POLICY NO: 30

17/09/2020

DATE LAST REVIEWED: 16/09/2021

LEGAL (PARENT):	Local Government Act 1995

Legal (Subsidiary):

DELEGATION OF AUTHORITY APPLICABLE:

DELEGATION NO.

ADOPTED POLICY			
TITLE:	Use of Shire Facilities and Property		
OBJECTIVE:	• To provide a framework for the hire and use of community facilities (hereby referred to as "facilities") and parks and reserves (hereby referred to as "reserves") across the Shire of Wandering.		

DEFINITIONS

<u>Chief Executive Officer</u> - Where the Chief Executive Officer is mentioned in this policy it means the Chief Executive Officer of the Shire of Wandering.

<u>Casual Hirers</u> - Casual hirers are those users of the Shire's facilities and/or reserves that hire for a one-off specific event or intermittent and/or irregular meetings during any given year to a maximum of 5 sessions per year.

<u>Service Clubs, Charitable Institutions and Emergency Service Organisations</u> - Charitable institutions are those organisations recognised as licensed charities by the Charitable Collections Advisory Committee and officially listed by the Ministry of Fair Trading in their listing of licensed charities in Western Australia. Service Clubs are defined as those organisations where members may volunteer to perform community services and where these activities form a principal part of the organisation's objectives and goals. Funds raised by these groups, to be eligible under this Service Club definition, must be donated to a charitable cause and/or research designed to improve standards and overall quality of life.

Examples of service clubs include Rotary Clubs, Lions Clubs, and Apex Clubs. Specific emergency service organisations included in this definition are the State Emergency Service and volunteer Bushfire Brigades.

<u>Facilities</u> - Facilities are defined, for the purposes of this policy, as multipurpose community and recreation <u>Reserves</u> - Reserves are defined as all those areas under the Shire's control set aside for passive recreation and

sporting activities. This definition includes parks, active reserves, sport grounds and other passive reserves.

<u>Commercial User Groups</u> - A commercial user group is one, which is a registered business with the Ministry of Fair Trading and results in private pecuniary gain (i.e. income generation & profit). Those user groups deemed to

be of a commercial nature would be charged the commercial fee for all use of the Shire's facilities.

<u>Community User Groups</u> - A community user group is defined as a non-profit organisation and shall include, but is not limited to sporting clubs (that are incorporated under the Associations Incorporations Act), stated not-for profit community groups, religious groups, education institutions and groups that have a focus on community needs with a social benefit. This definition also applies to private bookings such as weddings, birthday parties, christenings etc. Those groups deemed to be of a community nature would be charged the community fee for use of the Shire's facilities.

POLICY STATEMENT

This policy applies to the hire of facilities and reserves throughout the Shire for events, activities or functions that are deemed to fall within the existing capacity of the venue involved or of a nature that falls within the normal operations of the facility or reserve. All other events, activities and functions shall be referred to the Council and may be subject to the provisions of other Shire policies.

This policy DOES NOT APPLY to:

- (a) Shire Administration Centre, Wandering
- (b) Any facility throughout the Shire currently under a lease/licence agreement with a specific organisation/s.

Fees and Charges

Fees and charges applicable to all community facilities and reserves defined in this policy will be in accordance with the Schedule of Fees and Charges adopted by Council annually as part of the budget and amended from time to time.

Bonds applicable to facility and reserve hire

A refundable bond, subject to conditions, will be payable on any and all hire of facilities and reserves.

Subsidised use of Facilities and Reserves

The following groups based in the Shire of Wandering automatically qualify for a 75% discount on the scheduled hire fee for the use of facilities and reserves:

- (a) Community User Groups;
- (b) Service Clubs;
- (c) Charitable Institutions; and
- (d) Emergency Service Organisations

Storage and consumption of alcohol at community facilities and reserves

Consumption of alcohol

Any club/group or individual wishing to hold an event, activity or function at the Shire's facilities or reserves which involve the consumption of alcohol by attendees must apply in writing for approval prior to the activity, event or function.

Sale of Alcohol

Any club/group or individual wishing to hold an event, activity or function at the Shire's facilities or reserves which involve the sale of alcohol to attendees must apply in writing for approval prior to the activity, event or function.

Approval for the sale of alcohol will only be considered for those clubs/groups or individuals, which have been granted either an Occasional, Club or Club Restricted Liquor License from the Office of Racing and Gaming (Liquor Licensing Division).

Storage of Alcohol

The storage of alcohol is NOT PERMITTED at any of the Shire's facilities, outside the booking time, that are multipurpose in nature and defined in this policy.

Restricted/Unrestricted Liquor Licenses

Any club/group or individual wishing to have a regular restricted liquor licence at the Shire's facilities or reserves must apply in writing for approval.

Any club/group or individual wishing to have an unrestricted Club Licence at the Shire's facilities or reserves must apply in writing for approval.

CONDITIONS OF HIRE

Conditions of Hire forms as noted in this policy shall be made available to all prospective hirers when booking enquiries are made and signed by the prospective hirer prior to the function, event or activity date.

Conditions of Hire forms outline:

- (a) Blocking Booking and Booking Usage
- (b) Bonds
- (c) Cancellations, refunds and tentative bookings
- (d) Cleaning
- (e) Ground Maintenance and Marking
- (f) Damage
- (g) Decorations and equipment

- (h) Events
- (i) Hired Area
- (j) Liability
- (k) Liquor
- (I) Noise
- (m) Payments
- (n) Security
- (o) Subsidised use

SPECIFIC BOOKINGS TAKING PRIORITY

Bookings for fixtures, including finals must be made by individual clubs prior to the commencement of their season, and must be for the current playing season only.

All other bookings made prior to seasonal fixtures bookings take precedence and the hirer will be granted exclusive use of the facility for the hire period;

OTHER

In all cases, the Shire reserves the right, at its discretion, to refuse entry or subsidised use of a facility or reserve to an individual or group.

13.6 Community Financial Assistance Grants Program Applications

File Reference: 08.084.08406

Location:

Applicant: Various

Author: Lisa Boddy, Customer Service Coordinator / Barry Gibbs,

Acting CEO

Authorising Officer Barry Gibbs, Acting Chief Executive Officer

Date: 9 August 2022

Disclosure of Interest: Nil

Attachments: Grant Applications

Previous Reference: N/A

Summary:

Council is requested to consider funding applications for the 2022/23 Community Financial Grants Program.

Background:

The Shire's Community Grant Scheme provides financial assistance to community groups to build an engaged and vibrant community that delivers benefits to the local community and the local economy. Funds are available for projects or events which benefit the local community. Applications have been invited from eligible organisations and fall into two categories – Major Community Grants (Over \$2,000) and Minor Community Grants (up to \$2,000). In-kind services and volunteer labour are eligible components of the total project costs. Successful projects will have clearly identified and evidenced the need for the project. Funding is for undertaking projects and programs within the Shire of Wandering or that provide benefit to residents and visitors of the Shire of Wandering.

Comment:

The Community Grants Scheme began on 1 July 2022 and closed on 1 August 2022. Three applications were received. A summary of the application is as follows.

Applicant	Project	Requested Funding Amount	In Kind Support Requested?
Wandering Camp Out Weekend (WCOW)	Traffic control from Friday 21 to Sunday 23 October (inclusive) and a traffic management plan	Nil	Yes – Estimated Costs Traffic Plan \$1000 Staff Cost \$250 Note: Shire has already approved in Feb.2022 \$2000
Wandering CWA	Colorbond fence for back yard of building to replace the wire fence currently there	\$1,390	Yes – Estimated \$3000 to remove and install fence

Applicant	Project	Requested Funding Amount	In Kind Support Requested?
Wandering Fair	Use of Community Centre Facilities, help with traffic control and parking, waste removal	Note: Shire has already approved in Feb 2022 \$2000	Yes - Estimated Costs Traffic Plan \$1000 Staff Cost \$400 Note: Shire has already approved in kind support Feb.2022 Est \$1500

At the Ordinary Council Meeting held on 17 February 2022 (Item 10.3) the Wandering Fair applied for financial assistance and the Council decision was as follows:

Moved Cr Curtis

Seconded Cr Treasure

That Council support the request of the Wandering Fair Committee in September 2022 by way of:

- a) Cash contribution of \$2,000
- b) Full fee waiver for the use of the Wandering Community Centre and oval precinct
- c) In-kind support by means of Shire staff and equipment to assist with set up and pack up, printing of flyers etc, and advertising in the Echo and on the Shire's and CRC's websites and social media pages subject to funds and staff resources being available in the 2022/23 Annual Budget.

 Carried 6/0

At the Ordinary Council Meeting held on 17 February 2022 (Item 10.2) the Wandering Campout Weekend applied to use the Caravan Park and Oval for their event and the Council decision was as follows:

Moved Cr Treasure

Seconded Cr Hansen

That Council approve:

- 1) The exclusive hire of the Wandering Caravan Park including the chalets for the period 19 October to 24 October 2022 to the Wandering Camp Out Weekend for a reduced fee of \$2,000 inclusive of GST.
- 2) The Shire administration negotiating the level of in-kind support requested from the Shire of Wandering in support of the 2022 event subject to funds being available in the 2023/23 Annual Budget.

Carried 6/0

Consultation:

Have asked clarification for Wandering Fair and Campout Committees.

Statutory Environment:

Local Government Act 1995 – Part 6 Financial Management

Policy Implications:

Policy 48 – Community Funding, Grants and Donations

Financial Implications:

A total of \$11,500 has been allocated in the 2022/23 budget. To date \$6,000 remains available as \$5,500 has been offered to the Wandering Fair and WCOW as per above comment.

The total cost of proposed new First Round of Community Grant Applications is \$7,040. This will mean the grant system has been oversubscribed by \$1040 and the proposed Second Round of funding will not proceed in 2022/23.

Strategic Implications:

Retain and Grow our Population

Our Goals	Our Strategies			
Our permanent and transient population grows	We promote the lifestyle and business opportunities of Wandering We support Early Years and Youth We encourage Aging in Place			
People feel safe, connected and actively involved in the community	Facilitate and support activities that optimise use of our facilities Assist Community and sporting organisations to remain sustainable and active Engage and celebrate local culture, both indigenous and non-indigenous			

Sustainability Implications:

- **Environmental:** There are no known significant economic considerations
- **Economic:** There are no known significant economic considerations
- Social: There are no known significant social considerations

Risk Implications:

Nil.

Voting Requirements:

Simple Majority

Officer Recommendation:

That Council endorse the following recommendations for the community grant applications as detailed below:

- Wandering Camp Out Weekend In Kind Support Traffic Management Plan (TMP), setup TMP Friday 21 October 2022 and remove after event. Sunday 23 October 2022 to the estimated value of \$1300.
- Wandering CWA In Kind Support Remove old wire fence and install colorbond fence estimated value of \$3,000. Cash grant to purchase colorbond fence of quoted cost \$1,390.
- Wandering Fair In Kind Support Traffic Management Plan (TMP), setup TMP Friday 21 October 2022 and remove after event Saturday 22 October 2022 to the estimated value of \$1,400.

Moved:	Seconded:	

From: President WCOW

To: Lisa Boddy

Subject: Re: GR617 - Shire of Wandering Community Financial Assistance Program

Date: Monday, 1 August 2022 2:08:58 PM

Attachments: <u>image005.png</u>

Hi Lisa.

I don't have access to a printer so can I please submit our application this way?

I don't want to miss the cut off for Financial assistance- I can pop in tomorrow to sign?

Name of Organisation: Wandering Camp Out Weekend

Contact Person: Helen Herbert

Position: President

Phone Number: 0427 984 045

Email Address: **presidentwcow@outlook.com** Postal Address: **PO Box 52 Wandering WA 6308**

ABN: 48305810416

Date of event or activity: Friday 21st October to Sunday 23rd October (inclusive)

Project / Event Title: Wandering Camp Out Weekend 2022

Amount requested: TBA once traffic management and any in kind amount is agreed

upon.

Do you require in-kind support: If so please provide details: We would like to apply for in kind support from the Shire in the form of traffic control on Friday, Saturday and Sunday (arrival and departure of campers and Paddock Party attendees as well as attendees to the Ag Show and Wandering Fair on Saturday during the day) We would also like a Traffic Management plan to be put in place - this will be identical to last year's event so will be relatively simple to complete. This year, we will be working alongside the Wandering Fair Committee so are happy to create adjacent plans together

Are you registered for GST: Yes

Are you incorporated: Yes

What is the purpose of your project: The purpose of our project is to showcase the local talent and beauty of our local community and its members as well as attract people from all over WA to our town.

How will it benefit the Wandering community: This event has proven to be a huge success after the inaugural weekend in 2021 and this year, we have already sold more tickets. Our local talented businesses are being showcased to a broad audience and we are confident that people will continue to visit Wandering in the future.

How will you acknowledge support from the Shire of Wandering: We will acknowledge

the Shire's support by thanking them in our social media posts (median reach of at least 10000) as well as incorporating their logo in our event program and displaying their banner at the event itself

Name: Helen Herbert

Signed:

Date: 01/08/2022

Declaration

I acknowledge that:

- I am authorised to make this application on behalf of the organisation.
- The information provided is true and correct.
- I may be required to supply further information to enable consideration of this application.

I give my permission for the Shire of Wandering to promote this grant as part of any communications or public relations activity.

Office Use Only

Central Records Ref: N&A Updated

Name:

Date:

Helen Herbert WCOW President 2022 0427984045

From: Lisa Boddy <csc@wandering.wa.gov.au>

Sent: Friday, June 17, 2022 3:16:05 PM

To: presidentwcow@outlook.com outlook.com

Subject: GR617 - Shire of Wandering Community Financial Assistance Program

Hi Helen please see attached letter.

Regards Lisa

Lisa Boddy

Customer Service Coordinator

Shire of Wandering

Address: 22 Watts Street, Wandering, WA, 6308

WANDERING Britise COUNCIL

SHIRE OF WANDERING

GRANTS

Address: Telephone: Email: 22 Watts St Wandering WA 6308

ohone: 08 9884 1056

csc@wandering.wa.gov.au

ABN 27 552 059 809

GRANT APPLICATION FORM – Minor Grants (Up to \$2000)

Name of Organisation: CWA
Type of Organisation: (eg sport and recreation community based, general interest, health and welfare, religious etc)
Organisation Membership:
Nature of service / facility provided: COMMUNITY ASSISTANCE
Contact Person: SHARON LEMMERS
Position: TREASURER
Phone Number: 0409 151951
Email Address: Wanderingewa@gmail.com
Postal Address: PO Box 29, WANDERING.
ABN: 59 74325 076 Are you registered for GST: Yes No Are you incorporated: Yes No
Date of event or activity: SEPTEMBER 2023
Project/Event Title: COLORBOND FENCE, BACK YARD, REPLACE WIRE FENCE
Amount requested: \$1390-00
Do you require in-kind support: Yes No LABOUR FOR INSTALLATION:
If so please provide details:
What is the purpose of your project:
TO REPLACE THE WIRE PENCE BETWEEN THE SHIRE
DEPOT YARD AND THE CWA REAR YARD. TO MATCH
EXISTING COLOURBOND FENCING
How will it benefit the Wandering community?
IT WOULD OFFER PRIVACY TO GROUPS HIRING THE CWA BUILDING AND YARD, INCLUDING PLATGROUP.
CWA BUILDING AND YARD, INCLUDING PLATGROUP.
Applicants financial position:
Approx \$5,000-00

r lease include a detailed pr	oject budget including	ʒ GST breakdo	wn (on separa	te sheet if necessa	ry).
Details of applications to ot	her possible funding s	ources:			
Ongoing management:					
CWA					
Declaration I acknowledge that: I am authorised to make The information provide I may be required to supplications. Licensed clubs, under the	e this application on bed is true and correct. pply further information to the Liquor Act, must display the second secon	cwA pehalf of the or on to enable conscious the am	FACES rganisation. onsideration count of incom	of this application.	
Name: SHARON	LEMME	RS	Signed:		Date: 01-08-23
	The second second second	The second second	The second second		
Office Use Only					
Office Use Only Central Records Ref:			N&A U	odated	

Panels
8x3180mm × 1800mm

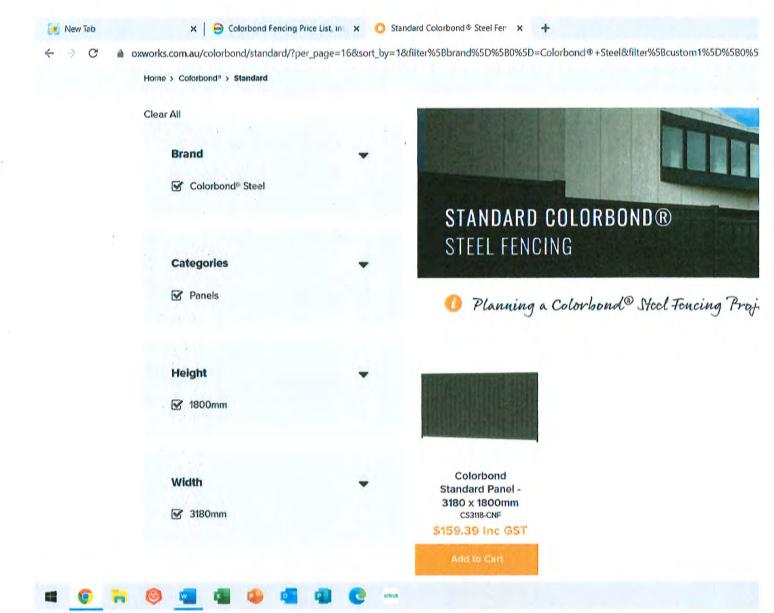
Coloursmart Panel
\$159.39 each

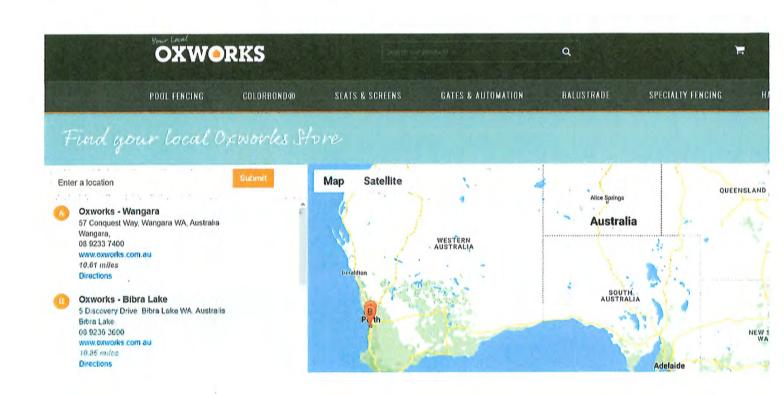
=\$1275-12

Sorews -150 =\$ 15-00

Total \$1290-12

Cement of \$2000 100-00







SHIRE OF WANDERING

GRANTS

Address: Telephone: 22 Watts St Wandering WA 6308

Telephone: 08 9884 1056 Email: csc@wanderin

csc@wandering.wa.gov.au

ABN 27 552 059 809

GRANT APPLICATION FORM – Minor Grants (Up to \$2000)

Name of Organisation: WANDERING FAIR -
Type of Organisation: (eg sport and recreation, community based, general interest, health and welfare, religious etc) Coinni N
Organisation Membership: 6 COMMITTEE MEMBERS
Nature of service / facility provided: PAN + IMPLENT ANNUAL WANDERING FAIR.
Contact Person: JACQUI SCHORER
Position: SECRETARY.
Phone Number: 0478 301 845
Email Address: jacpe 1 & biapond, com
Postal Address: 324 O FOURTEEN MILE BROOK RD, WARFERING.
ABN: 51412164266 Are you registered for GST: ☐Yes ☑ No Are you incorporated: ☑ Yes ☐ No
Date of event or activity: SALURDAU OCTOBER 2270
Project/Event Title: WANDERING FAIR
Amount requested: UP 70 \$2000
Do you require in-kind support: 🗹 Yes 🗌 No
If so please provide details: USE OF COMMUNITY CENTRE FACILITIES.
HELP REGARDING TRAFFIC CONTROL) PARKING.
WASTE REMOVAL
What is the purpose of your project: PROVIDE A FAMILY PUN FAIR FOR
THE WANDERING COMMUNITY. CREATES OFFORTUNITY TOR
SHOWCASE OUR TOWN, LOCAL BUSINESSES T ARTISTS. TO
ALL VISTORS.
How will it benefit the Wandering community? PROMOTES THE TOWH TO VISITORS,
COMBINING WITH THE CAMPOUT WEEKEND.
WANDERING COMMUNITY WILL BENEFIT FINANCIALLY,
SOCIALLY AND EMOTIONALLY.
Applicants financial position: CURRENTLY - 810 292.00.
ALL FUNDS RAISED ARE USED TO RUN THE FAIR
FROM YEAR +0 YEAR.

ATTACHED	t budget including GST breakdo	wn (on separate sheet if necessary).
Details of applications to other particles of applications of applications of applications to other particles of applications o		SOUTH 32 NEWMONT HATIONALS	\$ 3000 (pardur \$ 3000 (pardur
All the second states and the second		No. Alberta.	
FLUERS FACEBOOK ANGOUNCE Declaration I acknowledge that: I am authorised to make this The information provided is I may be required to supply Licensed clubs, under the Li	S application on behalf of the or true and correct. further information to enable c quor Act, must disclose the am	rganisation. consideration of this application. ount of income generated from the	
FLUERS FACEBOOK FACEB	S application on behalf of the or true and correct. further information to enable c quor Act, must disclose the am	rganisation.	
FALEBOOK FAL	S application on behalf of the or true and correct. further information to enable c quor Act, must disclose the am e of Wandering to promote this	rganisation. consideration of this application. ount of income generated from the	ons or public relations activity.
FACEBOX FACEBOX FACEBOX FACEBOX FACEBOX FACEBOX PACEBOX PACEBO	S application on behalf of the or true and correct. further information to enable c quor Act, must disclose the am e of Wandering to promote this	rganisation. consideration of this application. ount of income generated from the	ons or public relations activity.

	Wandering Fair	Budget 2022	Comparative Previous Yea 2020
Add	Opening Surplus	\$10,292.43	\$6,568.9
777			14500
	Revenue	UV-5000	Actua
	Fundraising Events	\$500.00	\$855.7
	Stall Registrations	\$2,000.00	\$2,024.1
	Sponsors	\$13,400.00	\$350.0
	Donations	\$0.00	\$13,220.0
	Bank Interest	\$0.00	\$0.0
	Reimbursements	\$0.00	\$596.2
	Bar Takings	\$0.00	\$1,235.0
	Food Van Sale	\$0.00	\$2,500.0
	Long Kick, Lolly, Show Bags	\$500.00	\$443.5
	TOTAL	\$16,400.00	\$21,224.6
Less	Expenses	- A-17 A-1	
5-17.	Fundraising Costs	\$100.00	\$75.0
	Bank Costs	\$0.00	\$397.1
	Insurance	\$2,000.00	\$2,010.0
	Advertising	\$0.00	\$622.6
	Fair Entertainment	\$6,105.00	\$6,251.0
	Equipment Hire Amusements	\$3,200.00	\$3,100.0
	Equipment Hire Essential	\$1,850.00	\$3,441.9
	Admin & Stationary	\$400.00	\$389.0
	Vouchers/Reimbursements	\$350.00	\$846.0
	Misc	\$250.00	\$260.0
	Legal Costs	\$0.00	\$108.5
	angli seess	\$0.00	\$0.00
	TOTAL	\$14,255.00	\$17,501.1
	Net Profit/Loss	\$2,145.00	\$3,723.40
	Closing Surplus	\$12,437.43	\$10,292.4

		Confirmed
CWL	\$300	
Nationals	\$300	1
Lions	\$4,000	1
PGH	\$500	1
Shire	\$2,000	1
Newmont	\$3,000	
South 32	\$3,000	
Bendigo Bank	\$100	1
Schorer	200	
	\$13,400	

	Cost	Qty	Total
arge	\$80	10	\$800
6×6	\$40	30	\$1,200
			\$2,000

	Confirm	ed
Cross Fire Band	\$800	
Face Painter	\$1,100	
Drummers	\$500	
Bush Fairles	\$500	
Horse/Cart	\$1,980	
SES	\$350	
Falconer- Owls	\$500	
Sand card comp.	375	
	\$6,105	

Equipment Hire Esser	ntials	
Toilets/Generator Stage ??	\$850	
Tubs/Fencing	1000	
	\$1,850	

Equipment Hire A	musements	
Air Bourne	\$3,200	
	\$3,200	

14 Planning and Technical Services

14.1 TPA - Lot 5 Mellows Road, Wandering - Transportable Dwelling

File Reference: PA287

Location: Lot 5 Mellows Road, Wandering [DP54330]

Applicant: Quality Builders Pty Ltd

Author: Ryan Munyard, Senior Town Planner, Altus Planning

(contracted by Shire)

Authorising Officer Barry Gibbs, Executive Manager Technical Services

Date: 2 August 2022

Disclosure of Interest: Nil

Attachments: Attachment 1 - Development Plans

Attachment 2 - Bushfire Attack Level Assessment

Attachment 3 - Perspective Plan

Previous Reference: Nil

Summary:

The Shire has received a development application to erect a transportable dwelling at Lot 5 Mellows Road, Wandering (**subject site** or **site**). The transportable dwelling is to be erected centrally within the site and includes an associated driveway, parking area and water tank.

In accordance with Clause 5.9.1 of the Shire's Local Planning Scheme No. 3 (**LPS3** or **Scheme**), all transportable dwellings require development approval.

The proposal has been assessed against the relevant local planning framework and is recommended for approval, subject to the imposition of conditions relating to;

- the addition of two (2) pergolas; and
 - •
- the implementation of bushfire mitigation measures.

Background:

The subject site is located to the north-west of the Wandering Town Site and is approximately 2ha in size. The site is situated within a locality bound by Mellows Road to the east and Pollard Road to the south, which terminates as a cul-de-sac.

The site and surrounding lots within the locality are all zoned Rural-Residential and are of a similar lot size. Existing development on these lots typically comprises respective single houses with associated outbuildings and water tanks. However, there are some lots, including the subject site, which are currently vacant (Refer Figure 1 overleaf).



Figure 1: Aerial imagery with cadastral overlay of subject site and surrounds (Source: Google Earth)

Comment:

Local Planning Scheme No. 3

Scheme Requirement

As mentioned previously, the site is zoned 'Rural-Residential' pursuant to LPS3. The objective of the Rural-Residential zone relevant to the proposal is provided at Clause 4.2 of the Scheme and is as follows:

a) to make provision for retention of the rural landscape and amenity in a manner consistent with the orderly and proper planning of such areas.

The above objective is addressed as part of the assessment against the relevant scheme clauses as tabled below.

Clauses 5.9.2(b) of LPS3 expands upon the Scheme requirement for development approval and states that a transportable dwelling shall only be approved provided it is in a satisfactory condition and will not detrimentally affect the amenity of the locality.

Clause 5.16 of LPS3 then goes on to prescribe development standards within the Rural-Residential zone. An assessment of the proposed transportable dwelling against these Scheme provisions is tabled below.

Assessment Comments

ochonic requirement	Assessment comments
<u>Clause 5.9.2(b)</u>	Requires condition for compliance
The transportable dwelling:	a) An assessment against the relevant scheme clauses (Clauses 5.16.1 - 5.16.4) is tabled below. Subject to
a) complies with the provisions of the Scheme, the Residential Planning Codes, and any Local Laws applicable both to the transported building and the land on which it is to be situated; and	the imposition of a condition requiring the provision of two (2) pergolas, the transportable dwelling is considered complaint. b) The transportable dwelling will be newly constructed and therefore there are no concerns regarding its condition. As mentioned above, subject to the pergolas, it is considered the proposal will not detrimentally affect the amenity of the locality.

	Scheme Requirement	Assessment Comments
b)	is, in the opinion of the local	
	government, in a	
	satisfactory condition and	
	will not detrimentally affect	
	the amenity of the locality.	Commiss
Cla	use 5.16.1	Complies
Mir	nimum building setbacks:	The proposed setbacks of the transportable dwelling are
	Front: 30m	as follows:
•	Rear: 10m	• Front: 53.1m
•	Side: 10m	• Rear: 30m
•	Side. 10111	 Sides: 120m (east) and 50m (west), to water tank
		Glues. 12011 (east) and 3011 (west), to water tank
		The proposed setbacks all exceed the minimum Scheme requirements and are therefore acceptable.
Cla	use 5.16.2	N/A
Da	volonment to be in	Schodulo 11 No. 1 requires all late less than 2 he to be
	velopment to be in cordance with Schedule 11,	Schedule 11, No. 1 requires all lots less than 2 ha to be connected to a reticulated public water supply as a
	. 1 and the associated plan	condition of subdivision.
	subdivision	Condition of Subdivision.
	a division	As the proposal is for development approval, this
		requirement is not applicable. Notwithstanding, the
		subject site is 2.02ha and a water tank for the
		transportable dwelling is proposed.
Cla	use 5.16.3	Complies / N/A
اد	Development approval	a) A development application has been submitted
a)	required for all	seeking approval for the transportable dwelling.
	development in Rural-	Training approve for the trainiportable anothing.
	Residential zone.	b) The proposal is for one dwelling on the site.
		•
b)	Maximum 1 dwelling per lot.	c) The proposal (including the water tank and driveway)
_ \	All those shall be a first	will not result in the removal of any existing trees on-
(C)	All trees shall be retained	site.
	unless otherwise approved by the Shire.	d) The site is not considered deficient of existing
	by the office.	d) The site is not considered deficient of existing vegetation. Notwithstanding, the proposal does not
q)	If the land is considered	result in the removal of any vegetation and therefore
"	deficient, the Shire may	there is not a sufficient nexus to warrant replanting of
	require replanting of the site	the site.
	as a condition of any	and once.
	approval.	e) N/A.
	• •	,
e)	Appropriate measures must	f) N/A.
	take place to prevent noise, odour or dust from the	a) N/A The Chire does not have a concrete adapted
	keeping of animals.	g) N/A - The Shire does not have a separate adopted
	reching of allitials.	local planning policy regarding bushfire.
f)	The Shire may take any	
'	action to prevent	
	detrimental impacts such	
	as overstocking or erosion	
	due to the keeping of	

Scheme Requirement	Assessment Comments
g) The Shire may require provision for bush fire control measures in accordance with an adopted local planning policy.	
<u>Clause 5.16.4</u>	Requires condition for compliance / N/A
When considering an application, the Shire will also have regard to the following: a) the colour and texture of	a) The proposed building materials will be Colorbond 'Pale Eucalypt' for the roof and Hardieplank 'Spanish Olive' external wall cladding for a weatherboard-type aesthetic
external building materials; b) building size, height, bulk, roof pitch;	b) The transportable dwelling will be single-storey in height with a 15 degree roof pitch and approximately 61m² in size. It will contain two bedrooms, an open plan kitchen/dining/living area and a combined
c) setback and location of the building on its lot;d) architectural style and	bathroom/laundry.c) As mentioned previously, the transportable dwelling will be located centrally within the site and all setbacks exceed minimum Scheme requirements.
design details of the building; e) relationship to surrounding development;	d) The architectural style and design of the transportable dwelling is considered modest due to its rectangular shape and absence of a verandah, porch/portico or the like.
f) other characteristics considered by the local government to be relevant.	In this regard, the Shire accepts the applicant's justification that the transportable dwelling will provide a low-cost housing option for the owner. However, there is some concern that its overall shape and design is inconsistent with the predominate built form of dwellings in the locality (which are traditional on-site constructed dwellings.
	During the assessment process, the applicant provided amended plans to address this concern. The main changes introduced by these plans are as follows:
	 Two (2) pergola structures, located over the front and rear doors to the transportable dwelling; and
	 Replacement of the previous exposed footings/"stumps" with a decorative skirting around the base of the dwelling.
	With respect to the above, the proposed changes are considered to meet the Shire's visual amenity concerns as;

Scheme Requirement	Assessment Comments
	The skirting conceals the footings from view, improves the aesthetic of the dwelling by introducing a more-varied materials schedule and provides an more-established appearance akin to the surrounding traditionally-constructed dwellings; and
	The pergolas provide additional weather protection to the dwelling and increases the visibility of the two entrances of the dwelling for visitors to the site.
	The pergolas are each labelled "Future Pergola [by client]" on the amended plans and it is the landowner's intention that these will be installed within 2 years, once they have determined the final design of the pergolas. It is therefore recommended that a condition be imposed on any approval to secure this outcome.
	e) With the inclusion of the abovementioned pergolas, the proposed transportable dwelling will be of a more comparable size and a compatible aesthetic to surrounding dwellings.
	f) N/A.

Having regard to all the above, the proposed transportable dwelling is considered acceptable, subject to a condition on any approval requiring the addition of the two pergolas within two years of practical completion of the dwelling.

State Planning Policy 3.7 - Planning in Bushfire Prone Areas and Guidelines for Planning in Bushfire Prone Areas

The majority of the subject site, including the proposed transportable dwelling location, is situated within a designated bushfire prone area.

In accordance with Schedule 2, Clause 78D(1) of the Planning and Development (Local Planning Schemes) Regulations 2015 (**LPS Regulations**) and Clause 6.5(a)(i) of State Planning Policy 3.7 - Planning in Bushfire Prone Areas (**SPP3.7**), a bushfire attack level (**BAL**) report accompanies the application. The BAL report specifies that the transportable dwelling will be subject to a BAL rating of 12.5.

Contrary to Clause 6.5(c) of SPP3.7, an assessment against the bushfire protection criteria of the Guidelines for Planning in Bushfire Prone Areas (**Guidelines**) has not been undertaken by the landowner's bushfire consultant (either as a separate bushfire management plan (**BMP**) or within the BAL report itself). This additional assessment is required to consider matter such as asset protection zone, vehicular access, water source for firefighting etc.

Notwithstanding, a review of the proposal against the relevant criteria of the Guidelines has been undertaken and is contained within the below table. Subject to the imposition of conditions, the proposal will be able to meet all relevant criteria.

Cuidalinas Daminamant	Accessment Comments
Guidelines Requirement A1.1 Development Location	Assessment Comments Considered compliant
The development application is located in an area that is or will, on completion, be subject to either a moderate or low bushfire hazard level, or BAL–29 or below.	As advised by the landowner's bushfire consultant, the transportable dwelling will be subject to a BAL-12.5 rating.
A2.1 Asset Protection Zone	Considered compliant
An APZ of sufficient size to ensure the potential radiant heat impact of a bushfire does not exceed 29kW/m² (BAL-29) in all circumstances.	As advised by the landowner's bushfire consultant, the nominated BAL-12.5 rating does not require removal of existing on-site vegetation. Furthermore, the area surrounding the dwelling ('Plot 1' on page 7, Attachment 2) is excluded as low threat/non-vegetated in accordance with Australian Standard 3959 - Construction of buildings in bushfire-prone areas (AS3959).
	In this regard, the bushfire consultant advises (in part):
	The existing trees and the management of the surface vegetation on the lot were considered and the dwelling location was moved to ensure compliance with the State's asset protection zone criteria.
	The intensive and ongoing management of the vegetation on the lot was considered against the AS 3959 section 2.2.3.2 (f) in determining the surface vegetation and the potential bushfire fuel and threat.
	The owner of the lot is providing ongoing intensive management of the surface vegetation across the lot. AS 3959 section 2.2.3.2 (f) does not consider crown overstorey cover in its determination. The assessment is based on factors such as flammability, moisture content or fuel load. There is virtually no surface fuel load, and the surface is very rocky, and if a bushfire was to occur it would be at a significantly reduced fire behaviour and in many instances a bushfire could not run, or if it did run it would be difficult to sustain ignition.
	The owner of the lot will continue to graze the lot with sheep, and where the grass cannot be grazed or sheep is no longer the preferred management option ,the vegetation on the land will be actively managed so that it retains its 'low threat vegetation' criteria, and meets the Exclusion criteria of Clause 2.2.3.2 of AS 3959.
A3.6 Private driveways	Requires condition for compliance
The lot is not serviced by reticulated water and the driveway is greater than 70m in length.	The proposed driveway is approximately 90m in aggregate length and is 3m wide.

Guidelines Requirement	Assessment Comments
Accordingly, the driveway shall	There will be adequate vertical clearance for the driveway
meet the following requirements:	given no vegetation currently exists towards the front of the site.
Minimum 4m width	No information has been provided regarding its proposed grade or material of construction.
Minimum 6m horizontal clearance	There is no designated turn-around area within 30m of the dwelling that could accommodate an emergency service
Minimum 4.5m horizontal clearance	vehicle. Whilst a parking area is proposed abutting the southern elevation of the dwelling, this does not meet the minimum dimension requirements of Figure 28 of the
Minimum 15t weight capacity	Guidelines. Furthermore, this area may be blocked by parked vehicles preventing its use by emergency vehicles.
Maximum 1:10 (10%) grade unsealed road	Notwithstanding the above, there appears to be adequate room on-site to accommodate all driveway requirements of A3.6 and a condition could be imposed on any approval
Maximum 1:7 (14.3%) grade sealed road	to secure this outcome.
Maximum 1:10 (10%) average grade sealed road	
Minimum 8.5m inner radius of road curves	
A turn-around area within 30m of the dwelling with dimensions as per Figure 28 of the Guidelines.	
A4.2 Provision of water for	Requires condition for compliance
firefighting purposes	A water tenk is proposed as part of the cubicat application
A minimum 10,000L water taken per dwelling dedicated for firefighting purposes.	A water tank is proposed as part of the subject application, however it is to provide a potable water source for the dwelling.
To mongruing purposes.	No details have been provided regarding its capacity or its tap configuration to ensure a minimum 10,000L is available for firefighting.
	Notwithstanding the above, there is adequate room onsite to accommodate a water tank of sufficient size and with the necessary tap configuration to guarantee water remains available for firefighting. A condition could be imposed on any approval to secure this outcome.

Having regard to all the above, the proposed transportable dwelling is considered acceptable from a bushfire perspective, subject to conditions requiring:

- 1) An assessment against the bushfire protection criteria of the Guidelines by the landowner's bushfire consultant;
- 2) The subsequent implementation of the required works prior to practical completion of the dwelling; and

3) A Notification being lodged on the Certificate of Title advising owners and prospective purchasers of the site that it is subject to a BMP

Consultation:

The application was not required to be advertised under the Planning and Development (Local Planning Schemes) Regulations 2015.

Statutory Environment:

- Planning and Development Act 2005
- Planning and Development (Local Planning Schemes) Regulations 2015
- Shire of Wandering Local Planning Scheme No. 3
- State Planning Policy 3.7 Planning in Bushfire Prone Areas and Guidelines for Planning in Bushfire Prone Areas

Policy Implications:

Nil.

Financial Implications:

Costs may be incurred by the Town if the landowner requests a review of the determination from the State Administrative Tribunal (SAT).

Strategic Implications:

The recommendations of this report are consistent with the Shire's Strategic Community Plan 2018 - 2028.

Sustainability Implications:

Environmental: NilEconomic: NilSocial: Nil

Risk Implications:

Minimal; subject to a bushfire protection criteria being undertaken by the landowner's bushfire consultant, the mitigation measures being implemented on-site prior to habitation of the transportable dwelling and a notification being lodged on the site's certificate of title.

Voting Requirements:

Simple Majority.

Officer Recommendation:

That Council approves the application for development approval, submitted by Quality Builders Pty Ltd to erect a transportable dwelling at Lot 5 Mellows Road, Wandering [DP54330], subject to the following conditions:

Conditions:

Within 60 days of Council's approval, an assessment against the bushfire protection criteria of the Guidelines for Planning in Bushfire Prone Areas shall be prepared by an accredited bushfire practitioner and submitted to, and approved by, the Shire of Wandering. Works required for the development to comply with A3.6 and A4.2 of the Guidelines shall thereafter be completed to the Shire of Wandering's satisfaction and prior to occupation of the transportable dwelling.

2. Prior to occupation of the transportable dwelling, a Notification pursuant to Section 70A of the *Transfer of Land Act 1893* shall be registered on the Certificate of Title of the subject site at the landowner's cost and to the satisfaction of the Town to notify owners and prospective purchasers of the following factor affecting the use of the land.

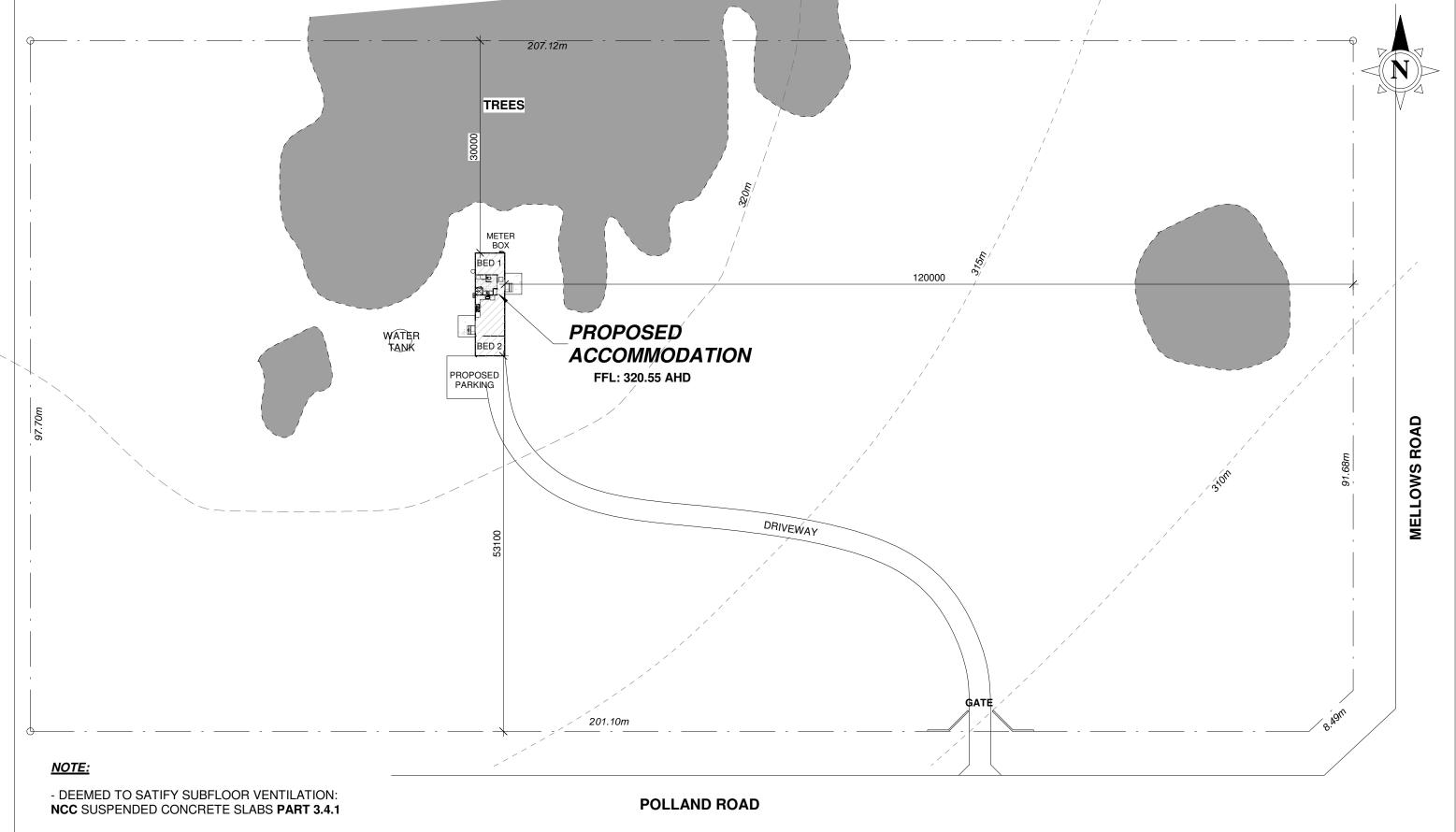
This land is within a bushfire prone area as designated by an Order made by the Fire and Emergency Services Commissioner and is subject to a Bushfire Management Plan. Additional planning and building requirements may apply to development on this land.

- 3. The development hereby approved shall occur in accordance with the plans and specifications submitted with the application and these shall not be altered or modified without the prior written approval of the Council. Notwithstanding, within two (2) years of practical completion of the transportable dwelling, the two (2) pergolas as generally shown on the submitted development plans are to be erected to the satisfaction of the Shire.
- 4. All stormwater generated by the proposed development shall be managed and disposed of to the specifications and satisfaction of the Shire of Wandering.
- 5. Satisfactory buildings plans being approved by the Shire of Wandering.
- 6. Prior to habitation of the transportable dwelling, it shall be connected to an on-site effluent disposal system to the satisfaction of the Shire of Wandering.

Non-standard Advice Note:

1. The landowner is advised that the bushfire protection criteria assessment may be in the form of an addendum to the 18 July 2022 BAL Report (prepared by Smith Bushfire Consultants Pty Ltd) or a bushfire management plan.

Moved:	Seconded:



- SUSPENDED SLAB TO COMPLY W/ BCA TABLE 3.4.1.1 FOR SUB-FLOOR VENTILATION OPENINGS FOR CLIMATE **ZONE C.** MINIMUM AGGREGATE SUBFLOOR VENTILATION OPENINGS -NO MEMBRANE: 6000mm²/m OF WALL

BAL 12.5

FOR CONSTRUCTION

Copyright: This document is and shall remain the property of Quality Builders PTY LTD ® TRANS HOMES

A Division Of Quality Builders PO Box 303, Kalamunda WA 6926 (08) 9454 9522 www.qualitybuilders.com.au

4	

				SHEET CONTENT:				PROPOSED RESIDE	ICE FOR		
					LOCATION LAY	OUT	J. ARMSTEAD LOT 5 MELLOWS ROAD,				
1	ADDED PERGOLAS BY CLIENT	RIR	14/07/2022	DATE:	DATE: DRAWN BY: CHECK			WANDERING 6308			
0	ADDED SITE DETAILS & RL	RIR	20/05/2022	571121	5.0.000	OTILOTED BT:		WANDEI III O 0000			
В	PRE-START CHANGES	RIR	03/03/2022	12/01/2022	RIR	EO	F	PROJECT NO.	DWG. NO.	REV. 49	
Α	PREPARE STANDARD DESIGN	RIR	18/02/2021				4.0			49	
ISSUE	AMENDMENT	BY	DATE	SCALE:	1:500		A3	TR366	A06	1	

GENERAL NOTES:

- DO NOT SCALE FROM THIS DRAWING. ALL
 CONTRACTORS TO CHECK DIMENSIONS AND
 NOTES PRIOR TO COMMENCEMENT OF ANY WORKS
 AND ANY DISCREPANCIES TO BE NOTIFIED TO THE
 SITE SUPERVISOR WITHOUT DELAY.
- DIMENSIONS SHOWN ON THIS PLAN ARE TO STEEL FRAME AND DOES NOT INCLUDE EXTERNAL CLADDING OR INTERNAL LINING WIDTH.

CLIENT NOTE:

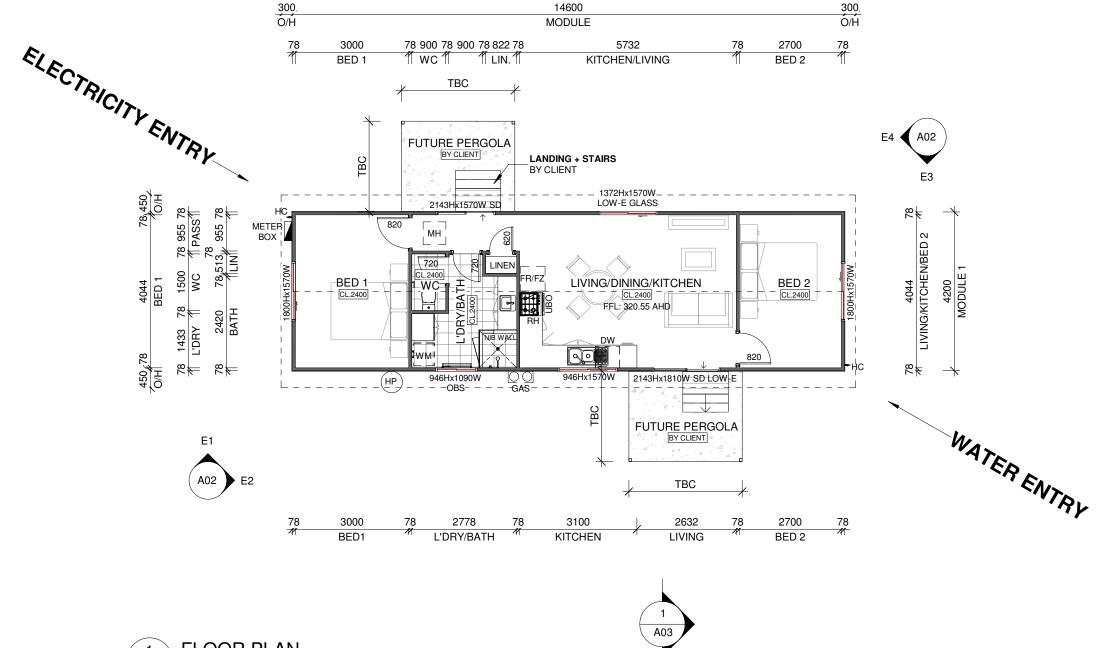
READ IN CONJUCTION WITH ADDENDA

INTERNAL OPENINGS:

DHO: DOOR HEIGHT OPENING 2040mm A.F.L UNLESS UDERWISE NOTED.

ABBREVIATION LEGEND

RH RANGEHOOD
UBO UNDERBENCH OVEN
FSO FREE STANDING OVEN
FR/FZ FRIDGE / FREEZER RECESS
DW DISHWASHER RECESS
WM WASHING MACHINE RECESS
TRH TOILET ROLL HOLDER
DTR DOUBLE TOWEL RAIL
TRG TOWEL RING
MH MANHOLE
BRM BROOM
OBS OBSCURE
FT FRIDGE TAP
DP DOWNPIPE
HC HOSE COCK





(1) (A01)

FLOOR PLAN
1:100

BAL 12.5

FOR CONSTRUCTION

Copyright: This document is and shall remain the property of Quality Builders PTY LTD ©

TRANS HOMES

FLOOR AREAS:

TOTAL AREA: 61.32m²

61.32m²

00.00m²

00.00m²

 $0.00m^{2}$

HOUSE:

PORCH:

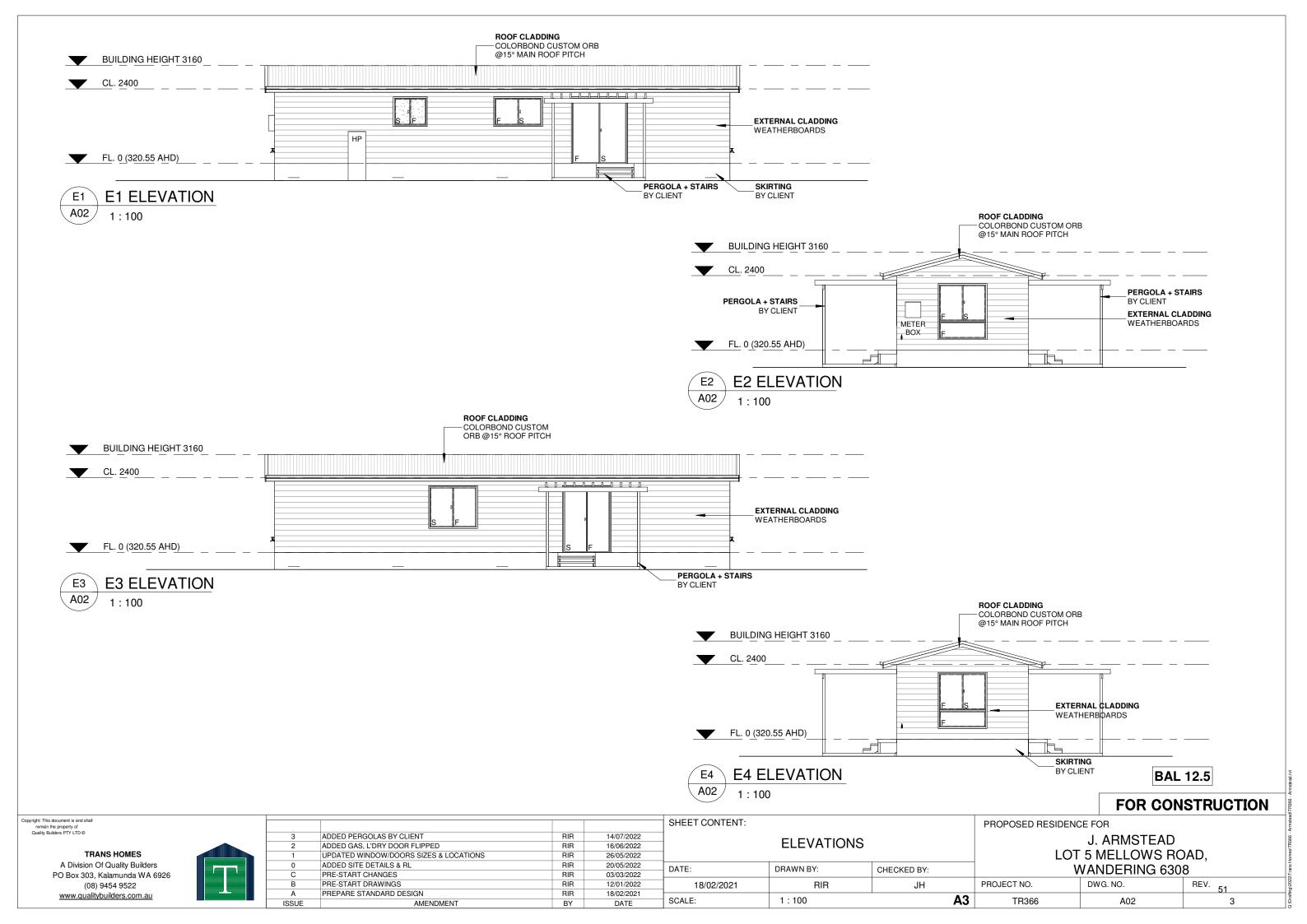
ALFRESCO:

CARPORT:

A Division Of Quality Builders PO Box 303, Kalamunda WA 6926 (08) 9454 9522 www.qualitybuilders.com.au



				SHEET CONTENT:			PROPOSED RESIDENCE	CE FOR		
2	ADDED GAS, L'DRY DOOR FLIPPED				FLOOR PLAN			J. ARMSTEAD		
1	UPDATED WINDOW/DOORS SIZES & LOCATIONS	RIR	26/05/2022				LOT	5 MELLOWS RC	OAD,	
0	ADDED SITE DETAILS & RL	RIR	20/05/2022	DATE:	DRAWN BY:	CHECKED BY:	¬ ,	VANDERING 630	Q	
С	PRE-START CHANGES	RIR	03/03/2022	DATE:	BIDWIN BT.	CHECKED B1.	Y	VANDELING 030	0	
В	PRE-START DRAWINGS	RIR	12/01/2022	18/02/2021	RIR	JH	PROJECT NO.	DWG. NO.	REV. FO	
Α	PREPARE STANDARD DESIGN	RIR	18/02/2021		4 400	A.O.				
ISSUE	AMENDMENT	BY	DATE	SCALE:	1:100	A3	TR366	A01	2	





BUSHFIRE ATTACK LEVEL REPORT

Lot 5 Mellows Road, Wandering (Shire of Wandering)



Report completed by Ralph Smith BPAD Accredited Practitioner 27541 18 July 2022 smith.consulting@bigpond.com 0458 292 280





Bushfire Attack Level (BAL) Certificate

Determined in accordance with AS 3959-2018

This Certificate has been issued by a person accredited by Fire Protection Association Australia under the Bushfire Planning and Design (BPAD) Accreditation Scheme. The certificate details the conclusions of the full Bushfire Attack Level Assessment Report (full report) prepared by the Accredited Practitioner.

Address Details	Unit no	Street no	Lot no	Street name / Plan Reference	e		
			5	Mellows Road			
	Suburb				State	Postcode	
	Wanderi	ng			WA	6308	
Local government area	Shire of Wandering						
Main BCA class of the building Use(s) of the building Dwelling							
Description of the building or works	Construc	tion of dwell	ings				

Determination of Highest Bushfire Attack Level									
AS 3959 Assessment Procedure	Vegetation Classification	Effective Slope	Separation Distance	BAL					
Method 1	Class B Woodland	3	37	BAL-12.5					

Name Ralph Smith	
Company Details Smith Bushfire Consultants Pty Ltd I hereby certify that I have undertaken the assessment of the above site and determined the Bushfire Attack Level stated above in accordance with the requirements of AS 3959-2018.	I hereby declare that I am a BPAD accredited bushfire practitioner.
	Accreditation No. 2754/ Signature Ray, ®
	Date 19 July 2022

Reliance on the assessment and determination of the Bushfire Attack Level contained in this certificate should not extend beyond a period of 12 months from the date of issue of the certificate. If this certificate was issued more than 12 months ago, it is recommended that the validity of the determination be confirmed with the Accredited Practitioner and where required an updated certificate issued.

Introduction

This is a Bushfire Attack Level (BAL) assessment and report. It has been developed by Smith Bushfire Consultants Pty Ltd for the exclusive use of the client, Jenny Armstead and her agents.

This BAL assessment and report has been compiled using the standard methodologies required by Western Australian government departments and agencies. The report is based on the following:

- State Planning Policy 3.7 Planning in Bushfire Prone Areas (SPP 3.7), December 2015
- Guidelines for Planning in Bushfire Prone Areas, December 2021
- Australian Standard 3959 Construction of buildings in bushfire-prone areas (Incorporating Amendments Nos 1 and 2), November 2018
- Standard fuel load field data collection methods and conversion to a fuel load applicable for the appropriate fire spread models.

The techniques described in the above publications have been applied in the appropriate areas and circumstances for the development of this document.

Where there was no public access the interpretation is based on photographic and satellite imagery, and a laser distance meter was used to measure distances and effective slope.

DISCLAIMER

This Bushfire Attack Level (BAL) assessment and report has been prepared in good faith. It is derived from sources believed to be reliable and accurate at the time of publication. Nevertheless, this report is distributed on the terms and understanding that the author is not responsible for results of any actions taken based on information in this publication or for any error or omission from this publication.

Smith Bushfire Consultants Pty Ltd has exercised due and customary care in the preparation of this BAL report and has not, unless specifically stated, independently verified information provided by others.

Any recommendations, opinions or findings stated in this report are based on circumstances and facts as they existed at the time Smith Bushfire Consultants Pty Ltd performed the work. Any changes in such circumstances and facts upon which this document is based may adversely affect any recommendations, opinions or findings contained in this report.

© Smith Bushfire Consultants Pty Ltd, July 2022

Property Details

Location of property: Lot 5 Mellows Road, Wandering, Western Australia

Property owner or representative: Jenny Armstead

Property owner or representative contact details: jasjen@westnet.com.au

Date of field assessment: 28 February 2021

Purpose of Assessment

This assessment has been undertaken to determine the potential Bushfire Attack Level (BAL) on the proposed new dwelling for Lot 5 Mellows Road, Wandering. The BAL assessment and subsequent report are based on the physical evidence that was present at the time of assessment. The BAL assessment is based on the requirements contained within the Western Australian government policies and guidelines.

BALs are used to determine which, if any, construction requirements contained within Sections 3–9 of the *Australian Standard 3959 – Construction standard of buildings in bushfire-prone areas* (AS 3959) are appropriate for a particular site.

Procedure

The BAL assessment involved the following process in accordance with AS 3959 (Method 1):

- Determine the area to be assessed
- Determine the relevant Fire Danger Index (FDI)
- Determine the vegetation type/s and class
- Determine the distance of the site from the classified vegetation type/s
- Determine the effective slope/s under the classified vegetation type/s
- Determine the BAL
- Determine the appropriate construction requirements.

Fire Danger Index

The methodology rates bushfire attack using a combination of vegetation type, slope and distance from the building or building envelope to the predominant vegetation. In Western Australia it assumes a Fire Danger Index (FDI) of 80.

Site Assessment

The assessment of the proposed development was undertaken on 19 July 2022 for the purpose of determining the Bushfire Attack Level in accordance with AS 3959 (Method 1).

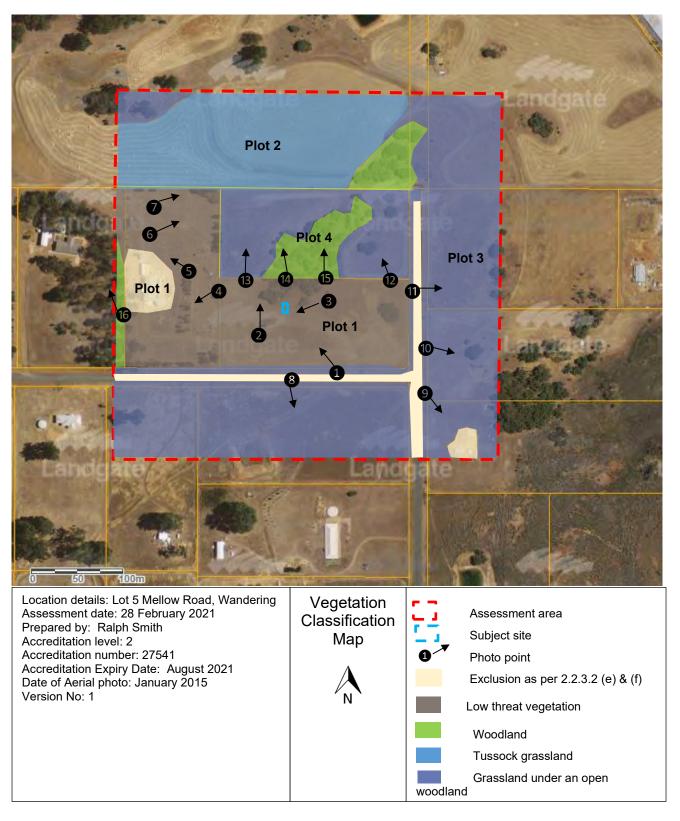


Figure 1: Vegetation Classification Map.

Slope



Figure 2: Five-metre Contour Map.

Effectively, the slope is around 3° sloping north of the proposed building which is upslope of the woodland. The white arrows show the slope direction. The slope south of the proposed dwelling is the steepest slope.

Vegetation Classification

All vegetation within 150 metres of the proposed development as indicated on the vegetation classification map was classified in accordance with the Western Australian Government criteria and Clause 2.2.3 of AS 3959 was applied. Each distinguishable vegetation plot with the potential to determine the Bushfire Attack Level is identified below. AS 3959 only requires consideration of 50 metres between vegetation and the building for grassland.

Plot 1 Exclusion – Low threat vegetation and non-vegetated areas Clause 2.2.3.2 (e) and (f).



Photo ID: Photo 1 Looking at the lot and the proposed dwelling location near the top of the rise.



Photo ID: Photo 2 Looking north across the lot at the future dwelling and 'low threat vegetation'.



Photo ID: Photo 3 Looking at the 'low threat vegetation' under the tree overstorey on the lot.



Photo ID: Photo 4 Looking at the 'low threat vegetation' on the neighbouring property to the west.



Photo ID: Photo 5 Looking at the 'low threat vegetation' on the neighbouring property to the west.



Photo ID: Photo 6 Looking at the 'low threat vegetation' and the tussock grassland in the background.

Plot 2 Class G – Tussock Grassland (AS 3959 vegetation classification G-22)



Photo ID: Photo 7 Looking at the 'low threat vegetation' and then the tussock grassland.

Plot 3 Class G – Grassland under an open woodland (AS 3959 vegetation classification G-06)



Photo ID: Photo 8 Looking at the grassland south of the lot.



Photo ID: Photo 9 Looking at the grassland under an open woodland and the dwelling in the background.



Photo ID: Photo 10 Looking at the grassland east of the lot.



Photo ID: Photo 11 Looking at the grassland under an open woodland north of the lot.



Photo ID: Photo 12 Looking at the road and grassland under an open woodland.



Photo ID: Photo 13 Looking at the grassland under an open woodland.

Plot 4 Class B – Woodland (AS 3959 vegetation classification B-05)



Photo ID: Photo 14 Looking at the woodland north of the lot



Photo ID: Photo 15 Looking at the woodland vegetation.



Photo ID: Photo 16 Looking at the woodland vegetation west of the neighbouring lot.

Notes to Accompany Vegetation Classification

1. Plot 1

Exclusion – Low threat vegetation and non-vegetated areas Clause 2.2.3.2 (e) and (f) including the areas managed to 'low threat vegetation'.

This plot contains the lot for the proposed dwelling, roads and other infrastructure associated with an establishing suburb albeit on larger lots. The plot is within an area where the flammable grassland material on the lot and neighbouring land is reduced to a height of less than 10 centimetres. The grassland vegetation on the lot and the neighbouring lot to the west are extensively managed and grazed by sheep. The two neighbouring lots are owned and managed by sisters.

The existing trees and the management of the surface vegetation on the lot were considered and the dwelling location was moved to ensure compliance with the State's asset protection zone criteria. The intensive and ongoing management of the vegetation on the lot was considered against the AS 3959 section 2.2.3.2 (f) in determining the surface vegetation and the potential bushfire fuel and threat. The owner of the lot is providing ongoing intensive management of the surface vegetation across the lot. AS 3959 section 2.2.3.2 (f) does not consider crown overstorey cover in its determination. The assessment is based on factors such as flammability, moisture content or fuel load. There is virtually no surface fuel load, and the surface is very rocky, and if a bushfire was to occur it would be at a significantly reduced fire behaviour and in many instances a bushfire could not run, or if it did run it would be difficult to sustain ignition.

The owner of the lot will continue to graze the lot with sheep, and where the grass cannot be grazed or sheep is no longer the preferred management option ,the vegetation on the land will be actively managed so that it retains its 'low threat vegetation' criteria, and meets the Exclusion criteria of Clause 2.2.3.2 of AS 3959.

2. Plot 2

Class G – Tussock Grassland (AS 3959 vegetation classification G-22)
This plot is the grain growing paddock which is north of the lot and proposed dwelling. It is separated from the proposed dwelling by the area of grassland under an open woodland. This plot does not influence the construction standard of the proposed dwelling.

3. Plot 3

Class G – Grassland under an open woodland (AS 3959 vegetation classification G-06) This plot is the grassland under an open woodland which is closest north of the proposed dwelling and also east and south of the lot.

4. Plot 4

Class B – Woodland (AS 3959 vegetation classification B-05)

This plot comprises the small, isolated area of woodland that is north of the proposed dwelling location. The separation between this plot and the proposed dwelling will not be subject to a running bushfire as a consequence of the managed 'low threat vegetation' on the lot , but if a bushfire occurred in the woodland it would probably produce embers affecting the proposed dwelling. The woodland to the west is separated from the proposed dwelling by the well managed neighnbouring lot to the west of the development lot, where there will be no running surface bushfire.

The neighbours woodland land is not as intensively managed, and there is no opportunity to confirm that the neighbour's land would be managed in a low threat vegetation state in perpetuity.

Potential Bushfire Impacts

The potential bushfire impacts to the proposed dwelling from each of the identified vegetation plots are identified below.

Plot	Vegetation Classification	Effective Slope	Separation distance (m)	BAL rating
1	Exclusion – Low threat vegetation and non-vegetated areas Clause 2.2.3.2 (e) & (f)	Flat	N/A	N/A
2	Class G – Tussock Grassland (AS 3959 vegetation classification G-22)	4°	126	LOW
3	Class G – Grassland under an open woodland (AS 3959 vegetation classification G-06)	8°	62	LOW
4	Class B – Woodland (AS 3959 vegetation classification B-05)	3°	37	12.5

Determination of Bushfire Attack Level (BAL)

As this is a single dwelling development the option of not producing a BAL Contour Map has been exercised and the BAL assessment is based on the separation distances between the vegetation and the proposed dwelling lot boundary.

Determination of Bushfire Attack Level (BAL)

The determined Bushfire Attack Level (highest BAL) for the proposed dwelling on Lot 5 Mellows Road has been determined in accordance with Clause 2.2.6 of AS 3959 using the above analysis.

The determined Bushfire Attack Level (BAL) for the lot is assessed as BAL-12.5.

Appendix 1

Aerial photo showing the subject site, Lot 5 Mellows Road, Wandering, and portions of the adjacent lots as being designated a bushfire prone area. Source: Department of Fire and Emergency Services online map of bushfire prone areas.



Appendix 2

Copy of the site plan. Source: Jenny Armstead.



References

Landgate, (2020). *Map of Bushfire Prone Areas 2020*. Retrieved 23 February 2021 from https://maps.slip.wa.gov.au/landgate/bushfireprone/

Near Maps online mapping from http://www.near maps.

Standards Australia. (2018). *Australian Standard* 3959 – *Construction of buildings in bushfire-prone areas (Incorporating amendments No 1 and 2)*. Standards Australia, Sydney, NSW.

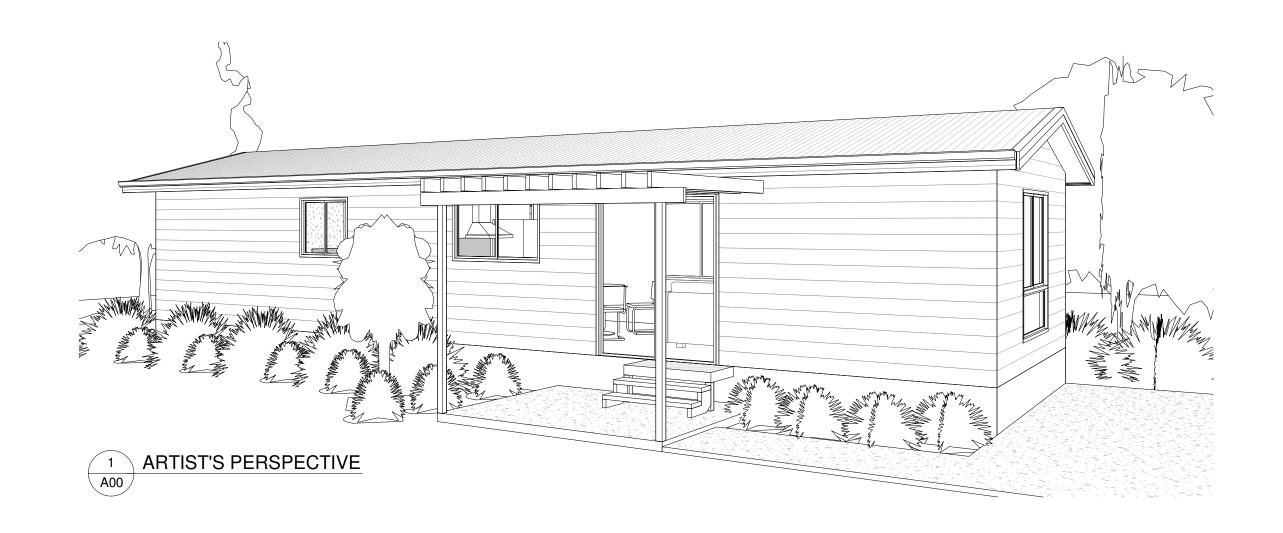
Western Australian Planning Commission, (2015). *State Planning Policy 3.7 – Planning in Bushfire Prone Areas*. Western Australian Planning Commission, Perth, WA.

Western Australian Planning Commission, (2017). *Guidelines for Planning in Bushfire Prone Areas*. Western Australian Planning Commission, Perth, WA.

Contour map from https://map-viewer-plus.app.landgate.wa.gov.au/index.html

Department of Planning, Lands and Heritage maps from https://espatial.dplh.wa.gov.au/PlanWA/Index.html?viewer=PlanWA

Landgate map from https://map-viewer-plus.app.landgate.wa.gov.au/index.html



BAL 12.5

FOR CONSTRUCTION

Copyright: This document is and shall remain the property of Quality Builders PTY LTD ®

TRANS HOMES
A Division Of Quality Builders
PO Box 303, Kalamunda WA 6926 (08) 9454 9522 www.qualitybuilders.com.au



				SHEET CONTENT:			PROPOSED RESIDENCE FOR			
				PERSPECTIVE J. ARMSTEAD						
1	UPDATED WINDOW/DOORS SIZES & LOCATIONS	RIR	26/05/2022				LOT	5 MELLOWS RC	OAD,	
0	ADDED SITE DETAILS & RL	RIR	20/05/2022	DATE:	DRAWN BY:	CHECKED BY:		VANDERING 630	•	
С	PRE-START CHANGES	RIR	03/03/2022	DATE:	BIOWIN BI:	CHECKED B1.	v	VANDELING 030	0	
	PRE-START DRAWINGS	RIR	12/01/2022	18/02/2021	RIR	EO	PROJECT NO.	DWG. NO.	REV. 67	
Α	PREPARE STANDARD DESIGN	RIR	18/02/2021			A .				
ISSUE	AMENDMENT	BY	DATE	SCALE:		A	TR366	A00	1	

14.2 TPA - Lot 93 (No 254) O'Connell Road, Wandering

File Reference: PA290

Location: Lot 93 (No. 254) O'Connell Road, Wandering

Applicant: Helen Herbert

Author: Ben Laycock c/ - Altus Planning (Shire Consultant Planner)

Authorising Officer Barry Gibbs – Executive Manager Technical Services

Date: 15 July 2022

Disclosure of Interest: Nil

Attachments: Attachment 1 – Development Plans

Attachment 2 – Blackboy Springs Estate Building Envelope Attachment 3 – Previous Planning Approval for Residential

Dwelling and Outbuilding dated 26 February 2008

Previous Reference: Nil

Summary:

The Shire has received an application for development approval to construct an 8m x 8m (64m²) carport at Lot 93 (No. 254) O'Connell Road, Wandering ('subject site' or 'site'). The application requires development approval as the proposed carport is outside of the defined building envelope. In addition, the aggregate of all outbuildings on the subject site exceeds $120m^2$ and therefore does not meet the criteria for exemption under Local Planning Policy 1 – Sheds and Outbuildings.

As outlined in this report, conditional approval is recommended as:

- The proposed carport is located within the existing development cluster on-site.
- The structure is not readily visible from the street or the closest adjoining neighbour due to distance, existing vegetation and existing development.
- Being non-habitable, the structure is exempt from any bushfire planning considerations.

Background:

The subject site is located approximately 5.5km to the south-west of the Wandering Town Site, within the 'Blackboy Springs Estate' and measures 5.0878ha. The site exists to the south-east of the intersection of O'Connell Road and Echidna Close. It fronts O'Connell Road on its northern boundary and is adjoined by similarly sized properties to the east, west and south.

The site is currently developed for rural-residential purposes and comprises of an existing single storey dwelling, two (2) sheds, a water tank and septic tank which are accessed via a driveway extending from the north (O'Connell Road). Strands of vegetation exist along the northern, south and western boundary, with a cluster of trees located in the south-eastern corner.

Being part of the 'Blackboy Springs Estate', the immediate surrounding lands are similarly sized (approximately 5ha) and have been developed for similar rural-residential purposes. Refer to Figure 1.

The proposed carport measures 8m (w) x 8m (l) and is to be located to the north of the southernmost shed. The proposed development plans are provided at **Attachment 1**.

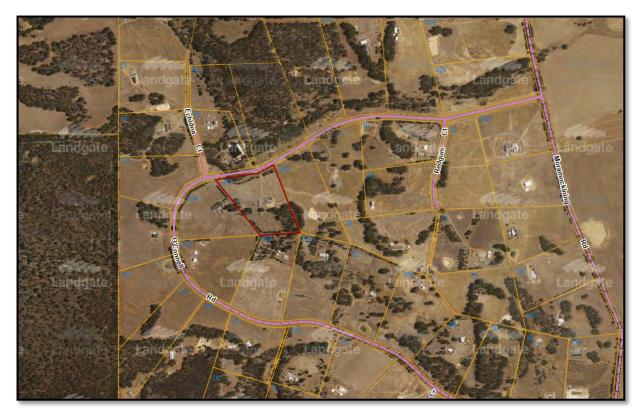


Figure 1: Locality aerial (Source: Landgate 2022)

Comment:

Town Planning Scheme No. 3

The subject site is zoned 'Rural Residential' pursuant to the *Shire of Wandering Town Planning Scheme No. 3* ('TPS3' or 'Scheme'). The objectives for the Rural Residential zone are provided at clause 4.2 of the Scheme and state as follows:

- a) to select areas wherein closer subdivision will be permitted to provide for such uses as hobby farms, horse breeding, rural-residential retreats, and rural-based commercial uses that are consistent with a rural residential zone.
- b) to generally select areas that are within approximately 8 kilometres of the town of Wandering to facilitate the provision of services to residents.
- c) to make provision for retention of the rural landscape and amenity in a manner consistent with the orderly and proper planning of such areas.
- d) having regard for the size of the district, the fragile nature of the environment in many places, and the difficulties faced by the local government in providing services away from the town of Wandering, the local government will generally favour Rural-Residential zones be located close to the town of Wandering and then only where the environmental impacts are manageable.

With respect to the above, only objective c) is considered relevant to this application and is discussed further within this Report.

The Blackboy Springs Estate is otherwise referred to as 'Rural Residential Zone No. 2' and pursuant to Schedule 11 of TPS3, building envelopes were prescribed for all of the Rural Residential lots at the time of the original subdivision. Schedule 1 of TPS3 defines 'building envelope' as follows:

means an area of land within a lot marked on a plan approved by the local government within which all buildings and effluent disposal facilities on the lot must be contained.

The applicable building envelope for the subject site is provided at **Attachment 2**. At the time the residential dwelling and northernmost shed were approved in 2008, a new building envelope was proposed as part of that application (refer to **Attachment 3**).

The proposed carport, and the southernmost existing shed that it adjoins, is located outside of the building envelope that was approved as part of the 2008 approval. Notwithstanding this, clause 5.5.1 of TPS3 provides Council with the discretion to approve an application that does not comply with a standard or requirement of the Scheme.

Clause 5.16 of TPS3 prescribes various standards for development in the Rural Residential zone. An assessment of the proposed lean-to against these standards is provided in the following table.

Scheme Requirement	Assessment Comments
Clause 5.16.1 Minimum building setback: Front - 30m Rear - 10m Side - 10m	The prescribed building envelope for the site overrides the setback requirements of Clause 5.16.1. Notwithstanding, they provide guidance in the exercise of discretion when considering the appropriateness of the proposed carport, which is to be setback as follows: • Front - Approximately 140m • Rear - Approximately 90m • Side - Approximately 65m
	 In this regard, the setbacks are considered acceptable due to the following: The nearest dwelling is approximately 140m to the west of the proposed carport and is separated by existing vegetation clusters on both the subject site and adjoining property such that there is unlikely to be a direct line of sight between the two. The proposed carport will be located within the main "development cluster" for the site which assists in minimising any visual impacts. Specifically, the proposed carport sits between previously approved development on the site.
Clause 5.16.2 Development to be in accordance with Schedule 11, No. 2 and the associated plan of subdivision	Only sub-provisions 2, 4 and 5 are relevant to the proposal. These are as follows: Provision 2 (no clearing without approval) Existing vegetation which, according to Landgate, has existed since at least 1995, has recently been removed by the Applicant to make way for the proposal. This does not appear to have been approved by the Shire although, if an application were lodged, its removal would likely have received officer support given it is a single tree in the middle of an approved development cluster and on the edge of the approved building envelope.

Scheme Requirement	Assessment Comments
	 Provision 4 (20m low fuel radius maintained around all buildings) The proposal is a non-habitable structure and will be constructed of non-combustible materials (steel frame with Colorbond roof). The proposal will abut an existing non-habitable structure (outbuilding), which contributes towards this radius. As mentioned in relation to Provision 2, an existing tree has been removed to make way for the proposed carport. It should also be noted that the proposal is exempt under planning legislation from requiring any accompanying Bushfire Management Plan ('BMP') or Bushfire Attack Level ('BAL') Assessment as a carport is not considered a habitable building. Provision 5 (Shire may require planting of 50 trees and maintenance for 2 year period) Having regard to the abovementioned low fuel area requirements and considering the proposed carport is located within the existing development cluster on-site, as well as the extent of vegetation already on-site,
 Clause 5.16.3 a) Development approval required for all development in Rural-Residential zone. b) Maximum 1 dwelling per lot. c) All trees shall be retained unless otherwise approved by the Shire. d) If the land is considered deficient, the Shire may require replanting of the site as a condition of any approval. e) Appropriate measures must take place to prevent noise, odour or dust from the keeping of animals. f) The Shire may take any action to prevent detrimental impacts such as overstocking or erosion due to the keeping of animals. 	 a) A development application has been submitted seeking approval for the proposed carport. b) There is one existing dwelling on the subject site. c) See above assessment comments for Clause 5.16.2, Provision 2. d) See above assessment comments for Clause 5.16.2, Provision 5. e) N/A f) N/A g) See above assessment comments for Clause 5.16.2, Provision 5. Notwithstanding, the Shire does not have a separate adopted local planning policy
g) The Shire may require provision for bush fire control measures in accordance with an adopted local planning policy.	regarding bushfire.

Scheme Requirement **Assessment Comments** Clause 5.16.4 When considering an application, the Shire Materials of construction comprise of will also have regard to the following: Colorbond roof sheeting and steel frame a) the colour and texture of external building which are considered consistent with the materials; character. Furthermore, b) building size, height, bulk, roof pitch; Applicant is proposing to use the colour c) setback and location of the building on its 'Jasper' which is consistent with their existing sheds, carport, house roof and d) architectural style and design details of garden fence. the building: b) The proposed carport will result in 64m² e) relationship to surrounding development; of additional floor area, taking the overall floor area of development on site to f) other characteristics considered by the approximately 756m² which equates to local government to be relevant. 1.5% of the total lot area. As for the height and roof pitch, the proposed carport is to have a height of approximately 3.4m to the eaves and a maximum roof height of approximately 4.11m at its apex. These maximum heights are less than those stipulated in Local Planning Policy 1 - Sheds and Outbuildings ('LPP1') to qualify for an exemption. c) As previously mentioned, the location of the proposed carport within the existing development cluster and the existing vegetation that within the subject site and adjoining properties is such that visibility of the structure from adjoining properties and the street will be minimal. d) The proposed structure will form an addition to the existing shed and is considered consistent with rural residential character. e) As previously mentioned, the proposed is to be located within the established development footprint of the site. N/A. f)

State Planning Policy 3.7 – Planning in Bushfire Prone Areas

The majority of the subject site is mapped as falling within a designated bushfire prone area. However, pursuant to clause 78B(1) of the Deemed Provisions contained in Schedule 2 of the *Planning and Development (Local Planning Schemes) Regulations 2015*, the proposed carport is not considered a habitable building and therefore does not require the submission of a Bushfire Attack Level Assessment.

Consultation:

The proposal's non-compliance with the Scheme requirement (i.e. building envelope) is considered to be of minor nature that will not adversely impact on the surrounding properties. Public advertising is therefore not considered necessary pursuant to Clause 64(2) of the Deemed Provisions contained in the *Planning and Development (Local Planning Schemes) Regulations 2015.*

Statutory Environment:

Planning and Development Act 2005
Planning and Development (Local Planning Schemes) Regulations 2015
Shire of Wandering Town Planning Scheme No. 3

_					4.	
u	\sim		' Im	nlı	^2tı	ons:
	v	$\mathbf{u} \mathbf{v}$		иII	cau	uns.

Nil

Financial Implications:

Costs may be incurred by the Shire if the landowner requests a review of the determination by the State Administrative Tribunal.

Strategic Implications:

The recommendations of this report are consistent with the following strategy of the Shire's Strategic Community Plan 2018 – 2028:

4.2 Ensure our planning framework & environment supports nimble decision making and gives confidence to developers

Sustainability Implications:

Environmental: NilEconomic: NilSocial: Nil

Risk Implications:

Nil

Voting Requirements:

Simple Majority

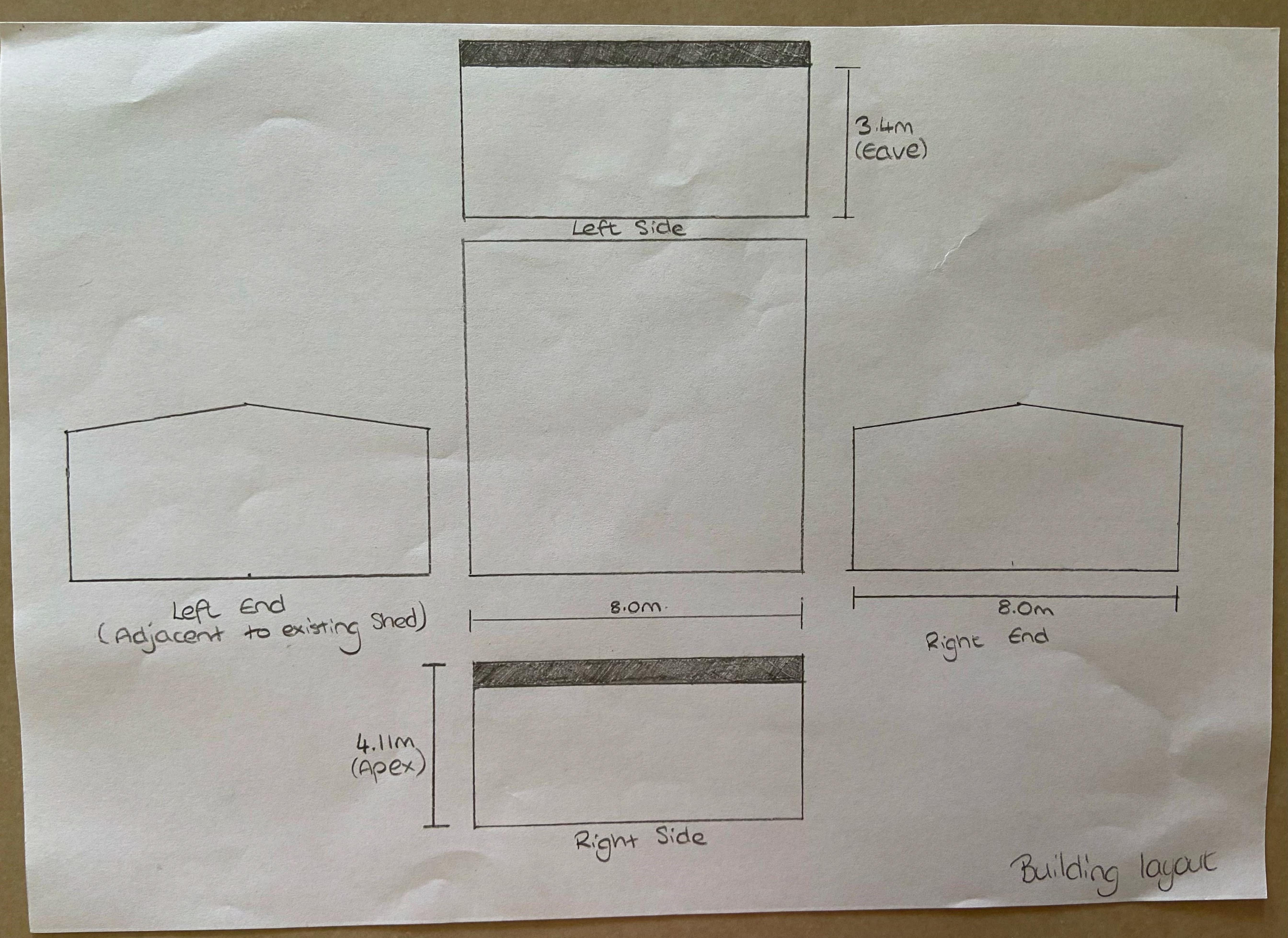
Officer Recommendation:

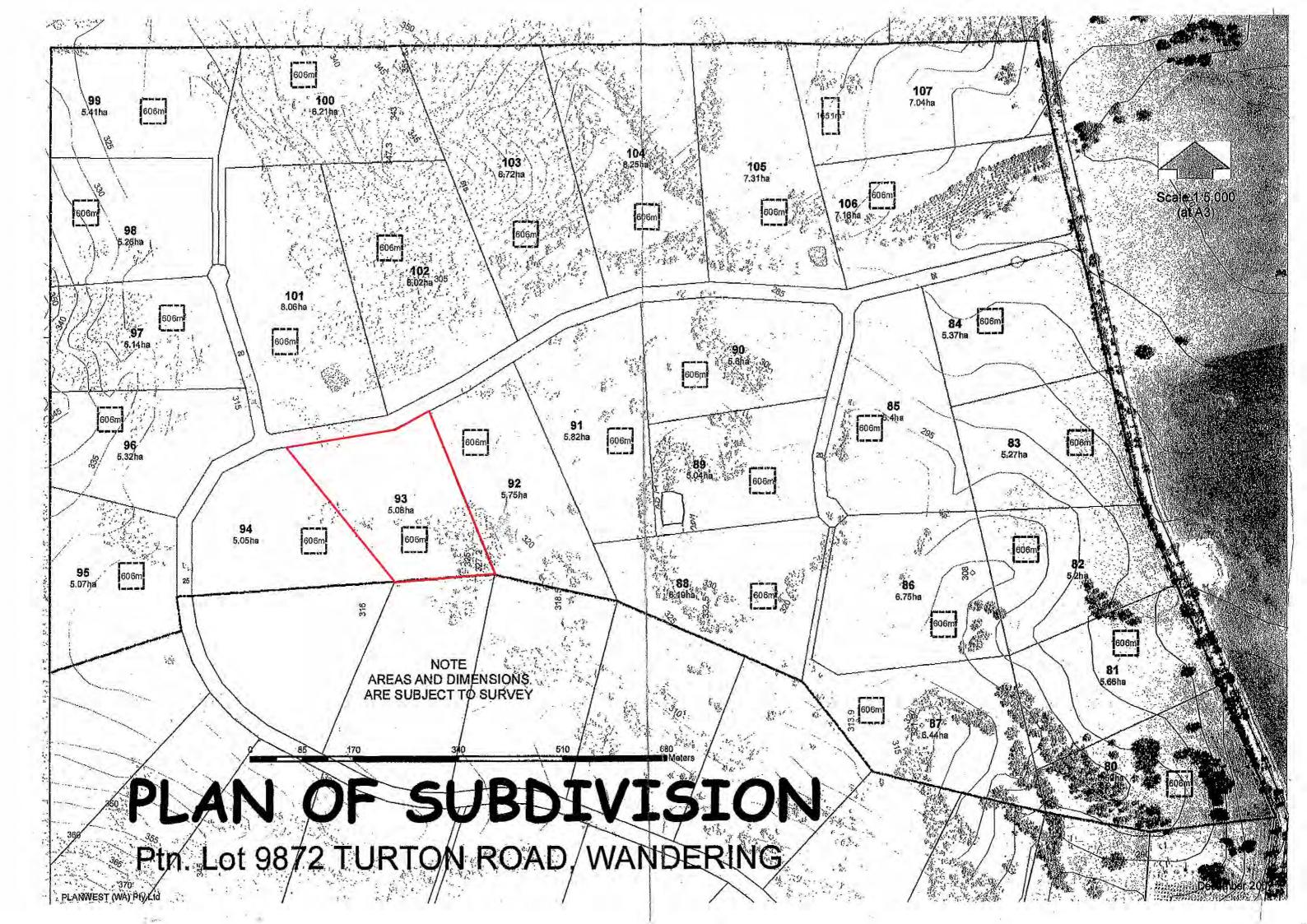
That Council approves the application for development approval, submitted by Helen Herbert, to construct a carport at Lot 93 (No. 254) O'Connell Road, Wandering, subject to the following conditions:

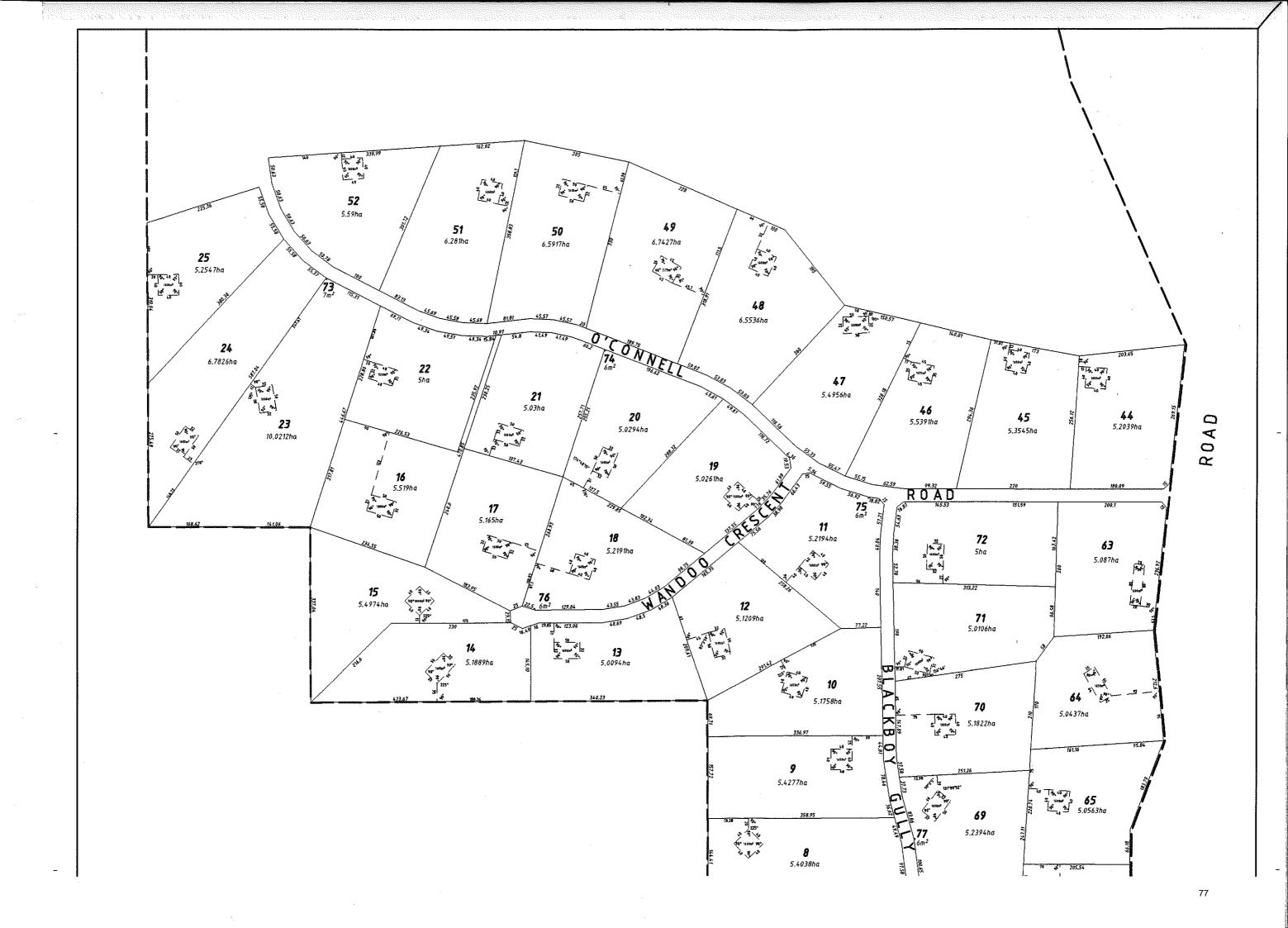
Conditions:

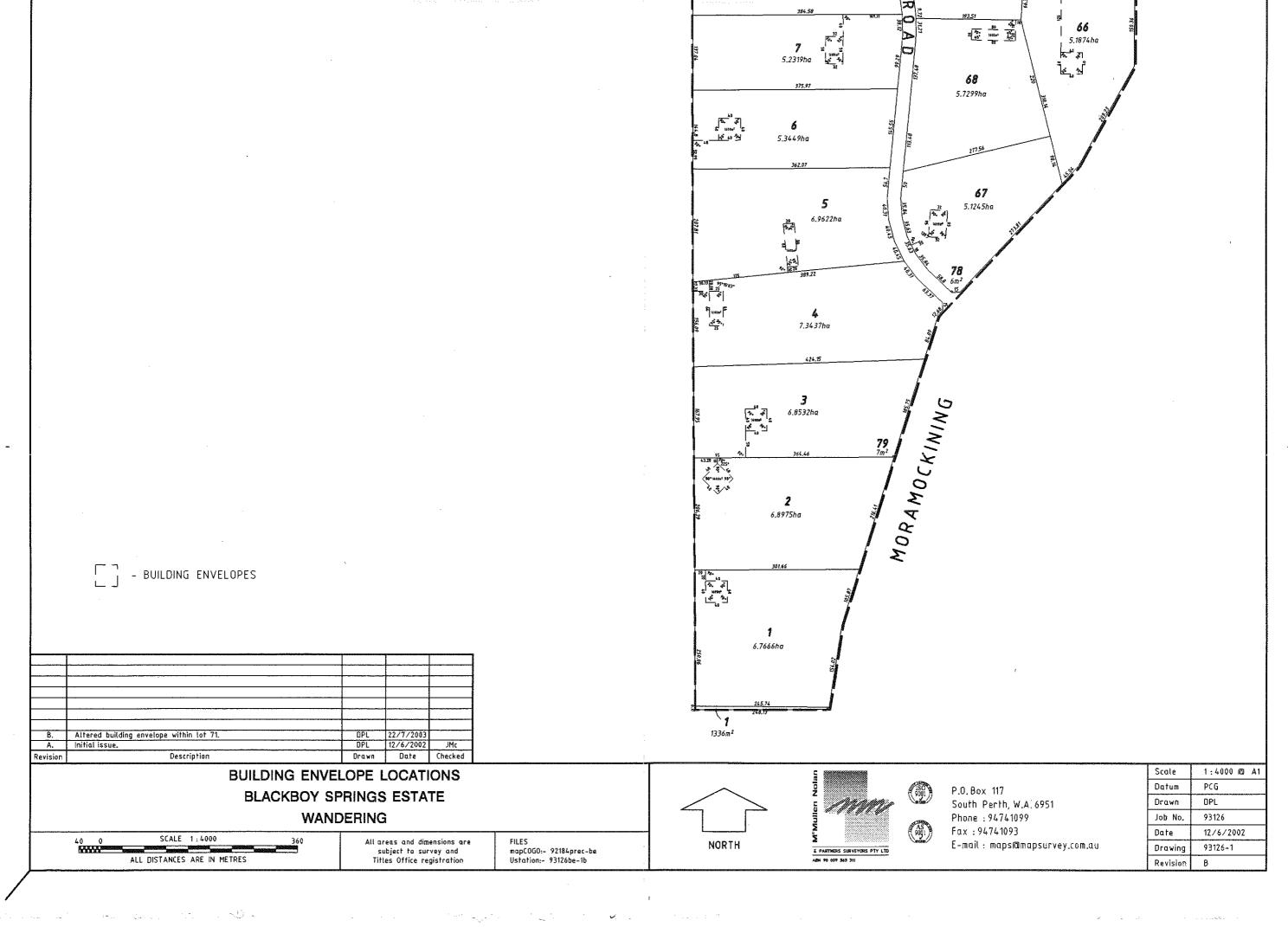
- 1. The development hereby approved shall occur in accordance with the plans and specifications submitted with the application and these shall not be altered or modified without the prior written approval of the Council.
- 2. All stormwater generated by the proposed development shall be managed and disposed of to the specifications and satisfaction of the Shire of Wandering.
- 3. Satisfactory building plans being approved by the Shire of Wandering.

Moved:	Seconded:	
Moveu.	 oeconded.	









SCHEDULE 9

SHIRE OF WANDERING



TOWN PLANNING SCHEME NO. 3

DECISION ON APPLICATION FOR PLANNING APPROVAL

LOCATION:	
	PLAN/DIAGRAM:Not available
VOL; NO:	FOLIO NO:Not Available
Application Date:15 February 2008	Received on:15 February

Description of proposed development: Residential Dwelling and Outbuilding in a Rural Residential Area.

The application for planning approval is:

granted subject to the following conditions:

CONDITIONS

- 1 A building license must be obtained prior to commencement of construction.
- 2 Approval is granted to occupy your bus on your neighbours property at Lot 51 O'Connell Rd, utilising their ablution facilities, for the term of the building license. No further extensions will be granted beyond this date.
- 3 Approval is granted to relocate the building envelope applicable to your property as per the attached diagram.
- 4 The outbuilding (shed) for which approval is granted is not to be used as a dwelling without the formal written approval of Council.

Advice Notes.

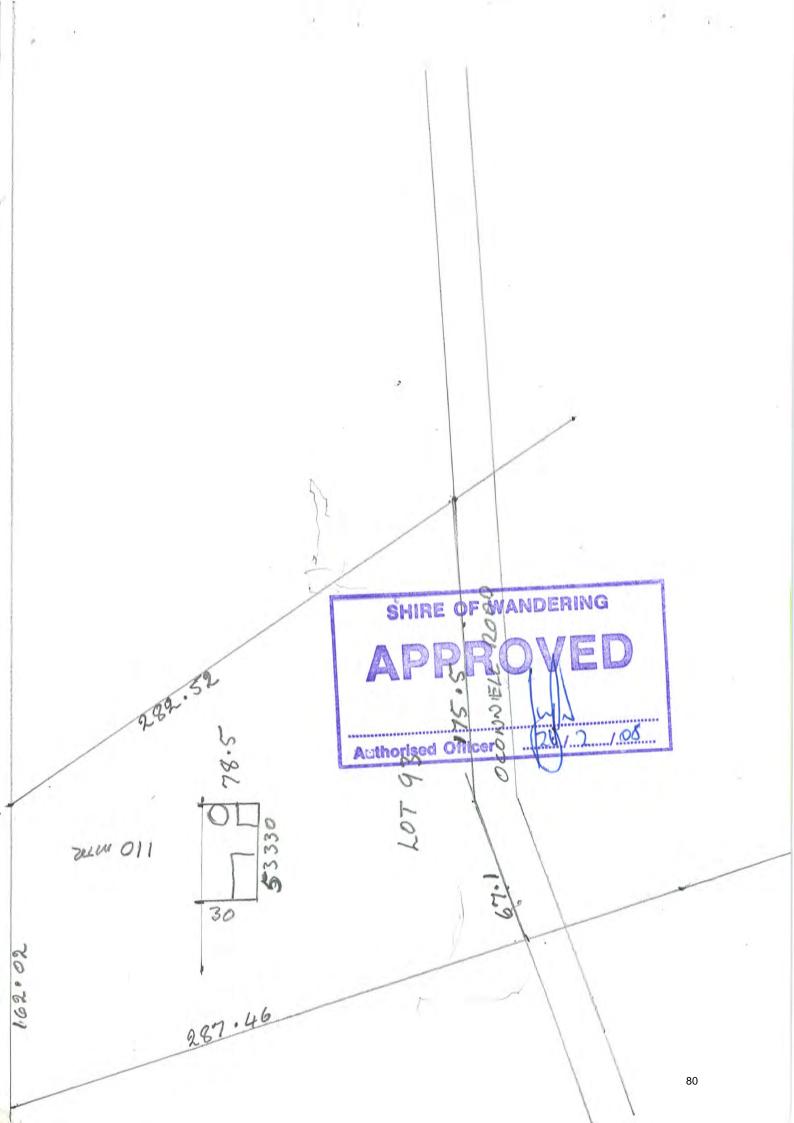
- Note 1: If the development the subject of this approval is not substantially commenced within a period of 2 years, or such other period as specified in the approval after the date of the decision, the approval shall lapse and be of no further effect.
- Note 2: Where an approval has so lapsed, no development shall be carried out without the further approval of the local government having first been sought and obtained.
- Note 3: If an applicant is aggrieved by this decision there is a right of appeal pursuant to the provisions of Part V of the Town Planning Act. An appeal must be lodged within 60 days of the local government's decision.

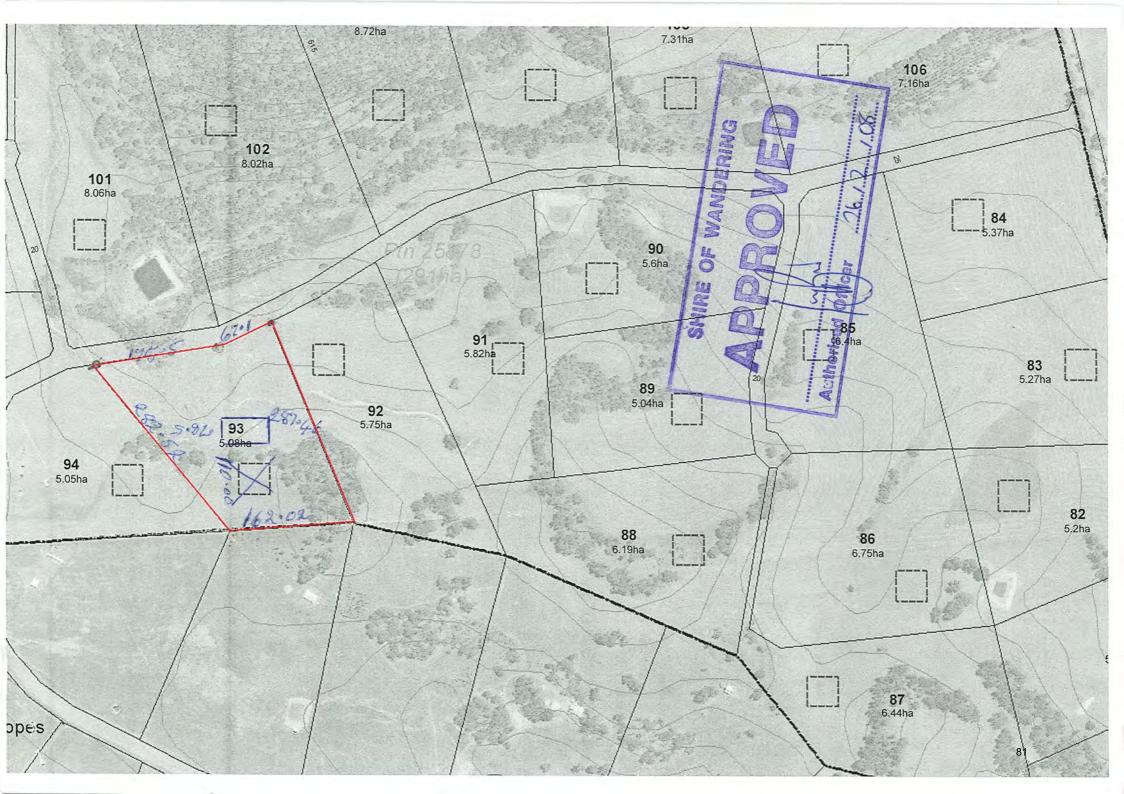
G.L. Bird

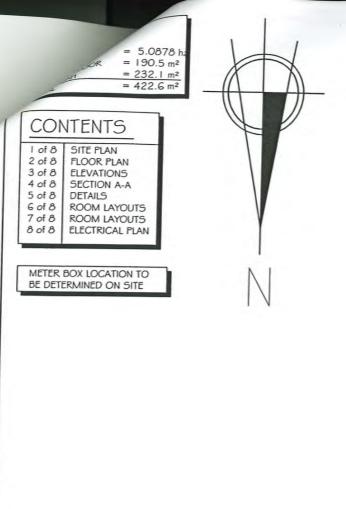
CHIEF EXECUTIVE OFFICER

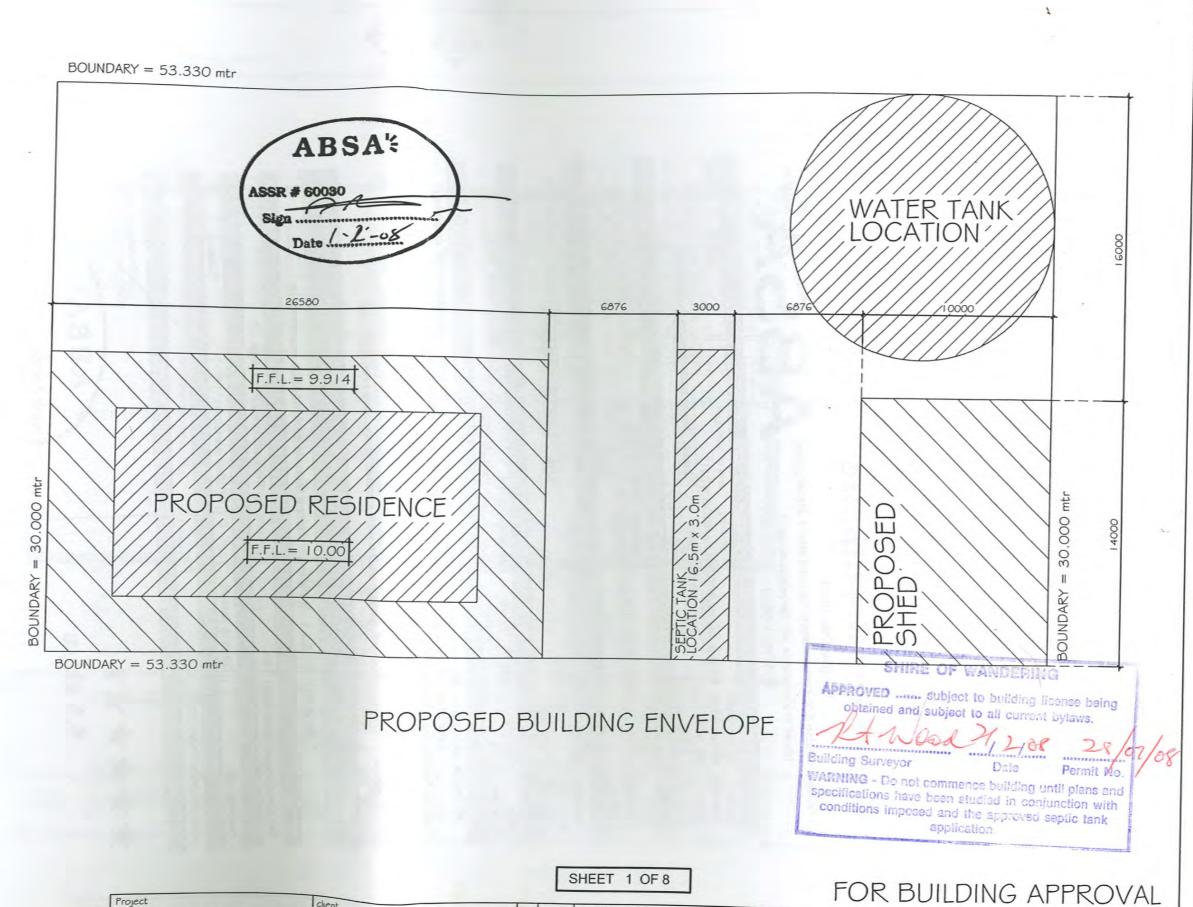
26 February 2008.

DATE









SITE PLAN

SCALE: 1-200

GROWBN

CO POST OFFICE

WANDERING

6308

PROPOSED RESIDENCE LOT 93 O'CONNEL ROAD WANDERING 6308 Job ref 122-06 BA 1.01 Scale AS NOTED drawing AS NOTED

Rev Date Description

A 1409/06 SKETCH PLAN FOR APPROVAL ONLY FOR BUILDING APPROVAL

10 SONTOY ARCADE PO Box 247 MANDURAH WA 6210 Tel: (08) 9581 2251 Fax: (08) 9581 5811 ABN 87 677 334 901



14.3 Capital Works - Six Year Road Program

File Reference: 12.121.12102

Location: N/A Applicant: N/A

Author: Barry Gibbs – Acting Chief Executive Officer
Authorising Officer Barry Gibbs - Acting Chief Executive Officer

Date: 10 August 2022

Disclosure of Interest: N/A

Attachments: Six Year Road Program - Regional Road Group - Existing

and Proposed

Previous Reference: June 2020 Item 11.1 – Capital Works – Five Year Program

Summary:

Council to consider the Reviewing Regional Road Group (RRG) section of the six (6) year road construction and renewal program to align with Council's Strategic, Asset Management and Long Term Financial Plans. The plan directs the Senior Shire Staff in regards to road applications, road counts, maintenance planning and associated budget allocation. The amended is presented for Council's consideration and endorsement.

Background:

The Six (6) Year Road Construction and Renewal Program has been prepared to provide detailed information about the Shires Proposed Road Projects that are planned over the next six years for the following program areas:

- Major Road Construction Program
- Road Preservation and Resurfacing Program

The Road Construction and Renewal Program has been developed to meet anticipated community infrastructure needs and the future development of the Shire, with the strategic direction for the Program provided by the Long-Term Financial Plan and the Shire of Wandering Strategic Community Plan.

Regional Road Group South (RRG) have will be endorsing projects listed for RRG funding for 2022/23 based on our current five-year program. All projects under RRG Funding detailed in the consecutive years 2022/23 to 2027/28 will be submitted to the RRG if approved by Council. The other major road funding programs will be reviewed during the next six months as we consider our financial commitment as part of our Long Term Financial Plan.

Comment:

The proposed changes for the RRG projects are to focus on completing the construction and sealing of the York Williams Road from Stevens Road intersection (SLK 21.70) to the Wandering Shire Boundary (SLK 26.10) in 2023/24 financial year and rescheduling the other road projects back a year or two to accommodate this change.

Consultation:

Alan Hart – Chief Executive Officer. Bradley Hunt – Works Manager

Statutory Environment:

Local Government Act 1995
Local Government (Functions and General) Regulations 1996

Policy Implications:

Policy 26 - Asset Management

Financial Implications:

The road program will need to be realigned with the long-term finance plan so financial implication are understood and accounted for over the life of this program.

Strategic Implications:

Improve the Economic Growth of our Community

Our Goals	Our Strategies
3. Roads are a	3.1 Develop a Road Management Plan, which incorporates a Road Hierarchy,
	minimum Service levels, Maintenance Policy, Contractor Policy and Asset
driver for our Shire	Management Plan.

Sustainability Implications:

- Environmental: There are no known environmental implications
- Economic: The whole community the will be economically affected if the Shire doesn't maintain or upgrade the existing road network by the expenditure of road funding to gain the best outcome for the community.
- Social: The road network is of critical importance due to limited alternative options for this community due to the nature of the region and our visitors

Risk Implications:

Risk	Medium (9)
Risk Likelihood (based on history and with existing controls)	Medium (6)
Risk Impact / Consequence	High (12)
Risk Rating (Prior to Treatment or Control)	Medium (9)
Principal Risk Theme	Medium (9)
Risk Action Plan (Controls or Treatment Proposed)	Low (3)

Voting Requirements:

Simple Majority

Officer Recommendation:

That Council endorse the amended Regional Road Program for the Shire's Capital Works Program as shown on the attached document, Regional Road Group Program for the next six (6) years of Road Construction and Renewal work from 2022/23 – 2027/28;

Moved: Seconded:			
	Moved:	Seconded:	

2018 - 2039

10 year Major Road Works Program

Legend

Shire of Wandering Regional Road Group

Name of Bood	Description	Completed	C	C	T-1-1		1	2 2022 (2.5	3	2025/26	5	6
Name of Road	Description	Completed	SLK	SLK	Total	20	22/23	2023/24	2024/25	2025/26	2026/27	2027/28
Wandering Narrogin Road - on Hold WBNF	Edge breaks and pothole repairs and 10mm Reseal		0.00	2.53	2.53							
wandering Narrogiii Noad - Oil Floid W DINI	nesea		0.00	2.33	2.53	\$	-	\$ -	\$ -	\$ -	\$ -	\$ -
	Gravel shoulder maintenance, Widen inside											
North Mondarine Dand	of bend to 7.2 m, repair edge breaks, pothole		0.00	1 20	1.20							
North Wandering Road	repairs and 14mm Reseal		0.00		1.26 2.05							
North Wandering Road 40% completed North Wandering Road	Single Coat 10mm reseal Single Coat 10mm reseal		9.88		2.00		90,000.00					
North Wandering Road	Single Coat 10mm reseal		3.26		1.55		50,000.00		\$ 80,500.00			
	Construct and 2 coat bitumen seal with		0.20						+ 00,000.00			
North Wandering Road	14/10 aggregate		11.94	14.00	2.06							
•	Construct and 2 coat bitumen seal with											
North Wandering Road	14/10 aggregate		14.00	16.00	2.00							
	Construct and 2 coat bitumen seal with											
North Wandering Road	14/10 aggregate		16.00	19.42	3.42							
					10.92	\$!	90,000.00	\$ -	\$ 80,500.00	\$ -	\$ -	\$ -
	T					_			1			1
North Bannister Wandering Rd	Reconstruction, widen & two coat seal	2018/19	7.85		0.55							
North Bannister Wandering Rd	Reconstruction, widen & two coat seal	2018/19	10.27		1.40							
North Bannister Wandering Rd	Reconstruction, widen & two coat seal	2018/19	13.13	13.54	0.41							
	Reconstruction, widen & two coat seal - Due to funding - Council will work to get as far as									1		
North Bannister Wandering Rd	they can to repair worst parts	2018/19	19.06	19.62	0.56					1		
Summater Franceting Nu	and, can to repair worst parts	2020/10	15.00	23.02	0.30							
North Bannister Wandering Rd	Culvert Widening and Shoulder widening		7.53	8.20	0.67					1		
	Road surface cracking road should failure -		1		2.37							
North Bannister Wandering Rd - on hold	need to repair road shoulder and reseal with									1		
WBFN	asphalt		0.00	0.20	0.20							\$ 60,000.0
					2.92	\$	-	\$ -	\$ -	\$ -	\$ -	\$ 60,000.0
	Vegetation clearing and seal 600 mm inside											
Wandering Pingelly Rd - on hold WBFN	road shoulders on bends		4.30	9.19	4.89			ļ				
					4.89	\$	-	\$ -	\$ -	\$ -	\$ -	\$ -
	Contract of 2 and 12 an							_	ı	1	_	
v. d. uclic	Construct and 2 coat bitumen seal with	2040/20	45.40	47.05	2.46							
York Williams Rd	14/10 aggregate	2019/20	15.49	17.95	2.46							
	vegetation clearing, Culvert widening gravel resheeting including widening various											
York Williams Rd 0.0 SLK to 9.71 SLK	sections		0.00	9.71	9.71							
TOTA WITHING NO OLD SER TO 5.71 SER	Construct and 2 coat bitumen seal with		0.00	3.71	3.71							
York Williams Rd	14/10 aggregate		18.43	19.43	1.00							
	Construct and 2 coat bitumen seal with											
York Williams Rd	14/10 aggregate		19.43	20.43	1.00	\$ 1	74,000.00					
	Construct and 2 coat bitumen seal with											
York Williams Rd	14/10 aggregate		20.43	21.01	0.58	\$ 1	26,500.00					
	Gravel Resheeting to minimum depth of											
York Williams Rd	200mm extend culvert, new headwalls		19.43	26.71	7.28							
	Construct and 2 coat bitumen seal with											
York Williams Rd	14/10 aggregate		21.01	24.00	2.99			\$ 300,575.00				
	Construct and 2 coat bitumen seal with											
York Williams Rd	14/10 aggregate		24.00	26.71	2.71				\$ 359,500.00			
v. d. wells B.d.	Construct and 2 coat bitumen seal with		0.00	2.05	2.05					¢ 220 500 00		
York Williams Rd	14/10 aggregate Construct and 2 coat bitumen seal with		0.00	2.05	2.05					\$ 330,500.00		
York Williams Rd	14/10 aggregate		2.05	4.00	1.95						\$ 296,000.00	
FOR WIIIIams Ru	Construct and 2 coat bitumen seal with		2.05	4.00	1.95						\$ 296,000.00	
York Williams Rd	14/10 aggregate		4.00	7.00	3.00							\$ 400,000.0
TOTA WITHINGTON	Construct and 2 coat bitumen seal with		4.00	7.00	3.00							\$ 400,000.0
York Williams Rd	14/10 aggregate		7.00	9.76	2.76			1			1	
			7.00	55	2.70							
					19.57	\$ 3	00,500.00	\$ 300,575.00	\$ 359,500.00	\$ 330,500.00	\$ 296,000.00	\$ -
	·		•									
	Construct, remove vegetation & 2 coat seal -											
Fourteen Mile Brook Rd	Boundary to Dwarda East Road		11.64	13.78	2.14							
	Road widening and 14 mm aggregate											
Fourteen Mile Brook Rd	Bitumen Seal		0.00	2.07	2.07			\$ 180,500.00				
Survey and Development St.	Road widening and 14 mm aggregate							1			1	
Fourteen Mile Brook Rd	Bitumen Seal		2.07		1.29			-	\$ 134,500.00	6 427		-
Fourteen Mile Brook Rd	10 mm Reseal		0.00		3.36			+		\$ 133,000.00		ć 400
Fourteen Mile Brook Rd	Gravel Resheeting and Culvert Works		7.00		4.75			-		1		\$ 190,000.0
Fourteen Mile Brook Rd	Gravel Resheeting and Culvert Works Gravel Resheeting and Culvert Works		5.00		2.00 1.63			-		-	-	
Fourteen Mile Brook Rd	Graver Restreeting and Culvert Works		3.37	5.00				¢ 100 500 00	\$ 134,500.00	¢ 122 000 00	s -	\$ 190,000.0
					2.14	۶		J 160,500.00	J 134,500.00	1 2 2 2 3 3 3 3 3 3 3 3 3 3 3 3 3 3 3 3		J 130,000.0
Crossman Dwarda Rd	Single Coat 10 mm reseal		0.00	2.00	2.00			\$ 81,425.00		I		
Crossman Dwarda Rd	Single Coat 10 mm reseal		2.00		2.10			y 01,423.00		<u> </u>	\$ 84,000.00	
Crossman Dwarda Rd	Single Coat 10 mm reseal		4.10		4.01						2 1,000.00	\$ 153,000.0
			1		2.00		-	\$ 81,425.00	\$ -	\$ -	\$ 84,000.00	
	·		•							'		
Dwarda East Road	Gravel Resheeting and Culvert Works		4.65	7.57	2.92					\$ 122,000.00		
Dwarda East Road	Gravel Resheeting and Culvert Works		0.00		4.65						\$ 190,000.00	
					2.92		-	\$ -	\$ -	\$ 122,000.00		\$ -
Kubbine Road	Gravel resheeing - 120mm		0.00	6.15	6.15		72,000.00					
· ·					6.15	\$ 1	72,000.00	\$ -	\$ -	\$ -	\$ -	\$ -
RRG Funding 2/3 contribution								\$ 375,000.00				
Shire 1/3 contribution			1					\$ 187,500.00				
Total Yearly Budget	1		1	_				\$ 562,500.00		\$ 562,500.00		
	T I		1			\$ 5	62,500.00	\$ 562,500.00	\$ 574,500.00	\$ 585,500.00	\$ 570,000.00	\$ 403,000.0
Program Cost Balance						\$	-	\$ -	¢ (42 000	\$ (23,000.00)	\$ (7,500.00)	\$ 159,500.0

REVISED

						1		Under	Waiting RRG	
2018 - 2039						Legend	Completed	construction	Endorsement	Future Projects
	40					Legena	completed	construction	Endorsement	r dedre i rojeces
Shire of Wandering	10 year Major Road Work	s Program								
Regional Road Group						Update Draft for C	ouncil 20 Februa	n/ 2023		
negional noda croup						2	3	4	5	6
Name of Road	Description	Completed	SLK	SLK	Total	2022/23	2023/24	2024/25	2025/26	2026/27
	Edge breaks and pothole repairs and 10mm				70000					
Wandering Narrogin Road	Reseal		0.00	2.53	2.53					
					2.53	\$ -	\$ -	\$ -	\$ -	\$ -
	Gravel shoulder maintenance, Widen inside of									
	bend to 7.2 m, repair edge breaks, pothole									
North Wandering Road	repairs and 14mm Reseal Single Coat 10mm reseal		0.00 9.88	1.26 11.93	1.26 2.05	\$ 90,000.00				
North Wandering Road North Wandering Road	Single Coat 10mm reseal		1.26	3.26	2.00			\$ 90,000.00		
North Wandering Road	Single Coat 10mm reseal		3.26	4.81	1.55			3 90,000.00	\$ 80,500.00	
North Wandering Road	Single coat formit resear		3.20	4.01	6.86	\$ 90,000.00	\$ -	\$ 90.000.00	\$ 80,500.00	\$ -
						7 23,300.00	1.7	7	7	T
North Bannister Wandering Rd	Reconstruction, widen & two coat seal	2018/19	7.85	8.40	0.55					
North Bannister Wandering Rd	Reconstruction, widen & two coat seal	2018/19	10.27	11.67	1.40					
North Bannister Wandering Rd	Reconstruction, widen & two coat seal	2018/19	13.13	13.54	0.41					
	Reconstruction, widen & two coat seal - Due									
	to funding - Council will work to get as far as									
North Bannister Wandering Rd	they can to repair worst parts	2018/19	19.06	19.62	0.56					
North Bannister Wandering Rd	Culvert Widening and Shoulder widening		7.53	8.20	0.67					
					2.92	> -	- د	> -	> -	> -
	Vegetation clearing and seal 600 mm inside					I	I	I	I	
Wandering Pingelly Rd	road shoulders on bends		4.30	9.19	4.89		1			
sering ringerly nu			7.30	2.13	4.89	\$ -	\$ -	\$ -	\$ -	Ś -
					7.03			'	'	
	Construct and 2 coat bitumen seal with 14/10									
York Williams Rd	aggregate	2019/20	15.49	17.95	2.46					
	vegetation clearing, Culvert widening gravel									
	resheeting including widening various									
York Williams Rd 0.0 SLK to 9.71 SLK	sections		0.00	9.71	9.71					
	Construct and 2 coat bitumen seal with 14/10									
York Williams Rd	aggregate		18.43	19.43	1.00					
	Construct and 2 coat bitumen seal with 14/10									
York Williams Rd	aggregate		19.43	20.43	1.00	\$ 174,000.00				
	Construct and 2 coat bitumen seal with 14/10									
York Williams Rd	aggregate		20.43	21.01	0.58	\$ 126,500.00				
York Williams Rd	Gravel Resheeting to minimum depth of 200mm extend culvert, new headwalls		19.43	26.71	7.28					
TOTK WIIIIAITIS KU	Construct and 2 coat bitumen seal with 14/10		19.43	20.71	7.20					
York Williams Rd	aggregate		21.75	26.71	4.96		\$ 562,500.00			
TOTA WITHINGTON	Construct and 2 coat bitumen seal with 14/10		21.75	20.71	4.50		\$ 502,500.00			
York Williams Rd	aggregate		24.00	26.71	2.71					
	Construct and 2 coat bitumen seal with 14/10									
York Williams Rd	aggregate		0.00	2.05	2.05			\$ 305,500.00		
	Construct and 2 coat bitumen seal with 14/10									
York Williams Rd	aggregate		2.05	4.00	1.95				\$ 323,000.00	
v Lugh at	Construct and 2 coat bitumen seal with 14/10				2.45					4 272 500 000
York Williams Rd	aggregate		4.00	6.15	2.15					\$ 372,500.00
York Williams Rd	Construct and 2 coat bitumen seal with 14/10 aggregate		6.15	9.57	3.42					
TOTK WIIIIdilis Ru	Construct and 2 coat bitumen seal with 14/10		0.13	9.57	3.42		<u> </u>			
York Williams Rd	aggregate									
								l	l	
					19.57	\$ 300,500.00	\$ 562,500.00	\$ 305,500.00	\$ 323,000.00	\$ 372,500.00
	Icana and a second a second and					ı	I	I	T	
Fourtoon Mile Proof Dd	Construct, remove vegetation & 2 coat seal - Boundary to Dwarda East Road		11	12 70	244		1			1
Fourteen Mile Brook Rd	Road widening and 14 mm aggregate Bitumen		11.64	13.78	2.14				1	
Fourteen Mile Brook Rd	Seal		0.00	2.07	2.07			I		1
. 22. Cell IIIIe Blook Nu	Road widening and 14 mm aggregate Bitumen		0.00	2.07	2.07					
Fourteen Mile Brook Rd	Seal		2.07	3.36	1.29		1			1
Fourteen Mile Brook Rd	10 mm Reseal		0.00	3.36	3.36					
Fourteen Mile Brook Rd	Gravel Resheeting and Culvert Works		7.00		4.75					
Fourteen Mile Brook Rd	Gravel Resheeting and Culvert Works		5.00	7.00	2.00					
Fourteen Mile Brook Rd	Gravel Resheeting and Culvert Works		3.37	5.00	1.63					
					2.14	\$ -	\$ -	\$ -	\$ -	\$ -
	In 10 110 1						1			
Crossman Dwarda Rd	Single Coat 10 mm reseal		6.00	4.10	1.90		 	\$ 83,000.00	\$ 84,000.00	-
Crossman Dwarda Rd Crossman Dwarda Rd	Single Coat 10 mm reseal Single Coat 10 mm reseal		4.10 2.00	2.00 0.00	2.10		-		\$ 84,000.00	\$ 85,000.00
Crossman Dwarua Nu	Single Coat to minitesed!		2.00	0.00	1.90	\$ -	\$ -	\$ 83,000.00	\$ 84,000.00	\$ 85,000.00
					1.90	· ·	17 -	9 63,000.00	J → 0→,000.00	Ç 03,000.00
Dwarda East Road	Gravel Resheeting and Culvert Works		0.00	2	2.00			\$ 84,000.00		
Dwarda East Road	Gravel Resheeting and Culvert Works		2.00	4	2.00		1		\$ 75,000.00	
Dwarda East Road	Gravel Resheeting and Culvert Works		4.00		2.50					\$ 105,000.00
Dwarda East Road	Gravel Resheeting and Culvert Works		6.50	7.46	0.96				_	
					6.50		\$ -	\$ 84,000.00	\$ 75,000.00	\$ 105,000.00
Kubbine Road	Gravel resheeing - 120mm		0.00	6.15	6.15					
					6.15	\$ 172,000.00	\$ -	\$ -	\$ -	\$ -
							I			
RRG Funding 2/3 contribution							\$ 375,000.00			
Shire 1/3 contribution	+					\$ 187,500.00	\$ 187,500.00			\$ 187,500.00
Total Yearly Budget						\$ 562,500.00	\$ 562,500.00			\$ 562,500.00
Program Cost						\$ 562,500.00 \$ -	\$ 562,500.00 \$ -	\$ 562,500.00	\$ 562,500.00 \$ -	\$ 562,500.00 \$ -
Balance						- v	- 4	- بر	- ب	- ب

15. Elected Members Motions of Which Previous Notice Has Been Given

16. New Business or Urgent Business Introduced by Decision of the Meeting

New business of an urgent nature introduced by decision of the meeting. Best practice provides that Council should only consider items that have been included on the Agenda (to allow ample time for Councillors to research prior to the meeting) and which have an Officer Report (to provide the background to the issue and a recommended decision).

16.1 Elected Members

16.2 Officers

17. Matters Behind Closed Doors

18. Closure of Meeting

The Presiding Member to declare the meeting closed.